Council Regulation (EU) No 53/2010 of 14 January 2010 fixing for 2010 the fishing opportunities for certain fish stocks and groups of fish stocks, applicable in EU waters and, for EU vessels, in waters where catch limitations are required and amending Regulations (EC) No 1359/2008, (EC) No 754/2009, (EC) No 1226/2009 and (EC) No 1287/2009

# [X1COUNCIL REGULATION (EU) No 53/2010]

# of 14 January 2010

fixing for 2010 the fishing opportunities for certain fish stocks and groups of fish stocks, applicable in EU waters and, for EU vessels, in waters where catch limitations are required and amending Regulations (EC) No 1359/2008, (EC) No 754/2009, (EC) No 1226/2009 and (EC) No 1287/2009

#### THE COUNCIL OF THE EUROPEAN UNION,

Having regard to the Treaty on the Functioning of the European Union, and in particular Article 43(3) thereof,

Having regard to Council Regulation (EC) No 1342/2008 of 18 December 2008 establishing a long-term plan for cod stocks and the fisheries exploiting those stocks<sup>(1)</sup>, and in particular Article 11 thereof.

Having regard to the proposal from the European Commission,

#### Whereas:

- (1) According to Article 43(3) of the Treaty, the Council, on a proposal from the Commission, shall adopt measures on the fixing and allocation of fishing opportunities.
- (2) Regulation (EC) No 2371/2002 of 20 December 2002 on the conservation and sustainable exploitation of fisheries resources under the Common Fisheries Policy<sup>(2)</sup> requires the Council to establish measures governing access to waters and resources and the sustainable pursuit of fishing activities, taking into account available scientific, technical and economic advice and in particular reports drawn up by the Scientific, Technical and Economic Committee for Fisheries (STECF).
- (3) It is incumbent upon the Council to establish the total allowable catches (TAC) by fishery or group of fisheries. Fishing opportunities should be distributed among Member States in such a way as to assure each Member State relative stability of fishing activities for each stock or fishery and having due regard to the objectives of the Common Fisheries Policy established in Regulation (EC) No 2371/2002. Moreover, in order for the fishing opportunities to be optimal and applied in an effective way, certain conditions essential to and functionally linked to them should be fixed.
- (4) The TACs should be established on the basis of the available scientific advice and by taking into account the biological and socio-economic aspects whilst ensuring fair treatment between fishing sectors. In this regard, it is necessary to take account of the opinions expressed during the consultation of stakeholders, in particular at the

- meeting on 23 July 2009 with the Advisory Committee for Fisheries and Aquaculture, the concerned Regional Advisory Councils and Member States and on 29 September 2009 with the Advisory Committee for Fisheries and Aquaculture and the concerned Regional Advisory Councils.
- (5) For stocks subject to specific multiannual plans, the TACs should be established in accordance with the rules laid down in those plans. Consequently, the TACs for stocks of hake, of Norway lobster, of sole in the Bay of Biscay, the Western Channel and the North Sea, of plaice in the North Sea, of herring to the west of Scotland and of cod in the Kattegat, North Sea, Skagerrak, eastern Channel, to the west of Scotland and in the Irish Sea should be established in accordance with the rules laid down in Council Regulation (EC) No 811/2004 of 21 April 2004 establishing measures for the recovery of the Northern hake stock<sup>(3)</sup>, Council Regulation (EC) No 2166/2005 of 20 December 2005 establishing measures for the recovery of the Southern hake and Norway lobster stocks in the Cantabrian Sea and Western Iberian Peninsula<sup>(4)</sup>,
  - Council Regulation (EC) No 388/2006 of 23 February 2006 establishing a multiannual plan for the sustainable exploitation of the stock of sole in the Bay of Biscay<sup>(5)</sup>, Council Regulation (EC) No 509/2007 of 7 May 2007 establishing a multi-annual plan for the sustainable exploitation of the stock of sole in the Western Channel<sup>(6)</sup>, Council Regulation (EC) No 676/2007 of 11 June 2007 establishing a multiannual plan for fisheries exploiting stocks of plaice and sole in the North Sea<sup>(7)</sup>, Council Regulation (EC) No 1300/2008 of 18 December 2008 establishing a multi-annual plan for the stock of herring distributed to the west of Scotland and the fisheries exploiting that stock<sup>(8)</sup>, Regulation (EC) No 1342/2008 and Council Regulation (EC) No 302/2009 of 6 April 2009 concerning a multiannual recovery plan for bluefin tuna in the eastern Atlantic and Mediterranean<sup>(9)</sup> respectively.
- (6) In accordance with Article 2 of Regulation (EC) No 847/96, the stocks that are subject to the various measures referred to therein must be identified.
- (7) Fishing operations conducted solely for the purpose of scientific investigations should not be included in the scope of this Regulation, with the exception of the operations carried out by vessels participating in initiatives regarding fully documented fisheries.
- (8) For certain species, such as certain species of sharks, even a limited fishing activity could result in a serious risk to their conservation. Fishing opportunities for such species should therefore be fully restricted through a general prohibition to fish those species.
- (9) It is necessary to establish the maximum allowable effort ceilings for 2010 in accordance with Article 8 of Regulation (EC) No 2166/2005, Article 5 of Regulation (EC) No 509/2007, Article 9 of Regulation (EC) No 676/2007, Articles 11 and 12 of Regulation (EC) No 1342/2008 and Articles 5 and 9 of Regulation (EC) No 302/2009, while taking into account Council Regulation (EC) No 754/2009 of 27 July 2009 excluding certain groups of vessels from the fishing effort regime laid down in Chapter III of Regulation (EC) No 1342/2008<sup>(10)</sup>.
- (10) It is necessary, following the advice from the ICES, to maintain and revise a system to manage the fishing effort on sandeel in EU waters of ICES zones IIa, IIIa and IV.

- (11) In the light of the most recent scientific advice from the ICES and in accordance with the international commitments in the context of the North East Atlantic Fisheries Convention (NEAFC), it is necessary to limit the fishing effort on certain deep-sea species.
- (12) Fishing opportunities should be used in accordance with the Union legislation on the subject, and in particular with Commission Regulation (EEC) No 2807/83 of 22 September 1983 laying down detailed rules for recording information on Member States' catches of fish<sup>(11)</sup>, Council Regulation (EEC) No 2930/86 of 22 September 1986 defining characteristics for fishing vessels<sup>(12)</sup>, Commission Regulation (EEC) No 1381/87 of 20 May 1987 establishing detailed rules concerning the marking and documentation of fishing vessels<sup>(13)</sup>, Article 21 of Council Regulation (EEC) No 2847/93 of 12 October 1993 establishing a control system applicable to the common fisheries policy<sup>(14)</sup>, Council Regulation (EC) No 1627/94 of 27 June 1994 laying down general provisions concerning special fishing permits<sup>(15)</sup>, Council Regulation (EC) No 850/98 of 30 March 1998 for the conservation of fishery resources through technical measures for the protection of juveniles of marine organisms<sup>(16)</sup>,

Council Regulation (EC) No 2347/2002 of 16 December 2002 establishing specific access requirements and associated conditions applicable to fishing for deep-sea stocks<sup>(17)</sup>, Council Regulation (EC) No 1954/2003 of 4 November 2003 on the management of the fishing effort relating to certain Community fishing areas and resources<sup>(18)</sup>, Commission Regulation (EC) No 2244/2003 of 18 December 2003 laying down detailed provisions regarding satellite-based Vessel Monitoring Systems<sup>(19)</sup>, Council Regulation (EC) No 601/2004 of 22 March 2004 laying down certain control measures applicable to fishing activities in the area covered by the Convention on the conservation of Antarctic marine living resources<sup>(20)</sup>, Council Regulation (EC) No 2115/2005 of 20 December 2005 establishing a recovery plan for Greenland halibut in the framework of the Northwest Atlantic Fisheries Organisation<sup>(21)</sup>,

Regulation (EC) No 2166/2005, Regulation (EC) No 388/2006, Council Regulation (EC) No 1966/2006 of 21 December 2006 on electronic recording and reporting of fishing activities and on means of remote sensing<sup>(22)</sup>, Council Regulation (EC) No 1967/2006 of 21 December 2006 concerning management measures for the sustainable exploitation of fishery resources in the Mediterranean Sea<sup>(23)</sup>, Regulation (EC) No 509/2007, Council Regulation (EC) No 520/2007 of 7 May 2007 laying down technical measures for the conservation of certain stocks of highly migratory species<sup>(24)</sup>, Regulation (EC) No 676/2007, Council Regulation (EC) No 1386/2007 of 22 October 2007 laying down conservation and enforcement measures applicable in the Regulatory Area of the Northwest Atlantic Fisheries Organisation<sup>(25)</sup>, Council Regulation (EC) No 1005/2008 of 29 September 2008 establishing a Community system to prevent, deter and eliminate illegal, unreported and unregulated fishing<sup>(26)</sup>, Council Regulation (EC) No 1006/2008 of 29 September 2008 concerning authorisations for fishing activities of Community fishing vessels outside Community waters and the access of third country vessels to Community waters<sup>(27)</sup>,

Commission Regulation (EC) No 1077/2008 of 3 November 2008 laying down detailed rules for the implementation of Council Regulation (EC) No 1966/2006 on electronic

recording and reporting of fishing activities and on means of remote sensing<sup>(28)</sup>, Regulation (EC) No 1300/2008, Regulation (EC) No 1342/2008, Regulation (EC) No 216/2009 of the European Parliament and of the Council of 11 March 2009 on the submission of nominal catch statistics by Member States fishing in certain areas other than those of the North Atlantic (recast)<sup>(29)</sup>, Regulation (EC) No 217/2009 of the European Parliament and of the Council of 11 March 2009 on the submission of catch and activity statistics by Member States fishing in the north-west Atlantic (recast)<sup>(30)</sup>, Regulation (EC) No 218/2009 of the European Parliament and of the Council of 11 March 2009 on the submission of nominal catch statistics by Member States fishing in the north-east Atlantic (recast)<sup>(31)</sup>, Regulation (EC) No 302/2009 and Council Regulation (EC) No 1224/2009 of 20 November 2009 establishing a Community control system for ensuring compliance with the rules of the common fisheries policy<sup>(32)</sup>.

- (13) In accordance with the procedure provided for in the agreements or protocols on fisheries relations with Norway<sup>(33)</sup>, the Faroe Islands<sup>(34)</sup> and Greenland<sup>(35)</sup>, the Union has held consultations on fishing rights with those partners. The consultations with Greenland were concluded on 25 November 2009 with the establishment of the fishing opportunities available for 2010 for EU vessels in Greenland waters. The consultations with the Faroe Islands and Norway have not been finalised and the arrangements for 2010 with those partners are expected to be concluded early 2010. In order to avoid interruption of Union fishing activities whilst allowing for the necessary flexibility for the conclusion of those arrangements early 2010, it is appropriate for the Union to establish the fishing opportunities for stocks subject to those arrangements on a provisional basis awaiting their conclusion.
- (14) The Union is a contracting party to several fisheries organisations and participates in other organisations as a cooperating non-party. Moreover, by virtue of the 2003 Act of Accession fisheries agreements previously concluded by the Republic of Poland, such as the Convention on the Conservation and Management of Pollock resources in the central Bering Sea, are as from the date of accession of Poland to the European Union managed by the Union. Those fisheries organisations have recommended the introduction for 2010 of a number of measures, including fishing opportunities for EU vessels. Those fishing opportunities should be implemented by the Union.
- (15) The Inter-American Tropical Tuna Commission (IATTC) failed to adopt catch limitations for yellowfin tuna, bigeye tuna and skipjack tuna at its Annual Meeting in 2009, and although the Union is not a member of the IATTC, it is necessary to regulate the fishing opportunities for resource under the jurisdiction of the IATTC in order to ensure its sustainable management.
- (16) At its Annual Meeting in 2009, the International Commission for the Conservation of Atlantic Tunas (ICCAT) adopted tables indicating the under-utilisation and over-utilisation of the fishing possibilities of the ICCAT contracting parties. In that context, ICCAT adopted a decision observing that during the year 2008, the Union had under-exploited its quota for Northern and Southern swordfish, bigeye tuna and Northern albacore. In order to respect the adjustments to the Union quotas established by the ICCAT, it is necessary for the distribution of the fishing opportunities arising from

this under-utilisation to be carried out on the basis of the respective contribution of each Member State towards the under-utilisation without modifying the distribution key established in this Regulation concerning the annual allocation of TACs. At the same meeting the recovery plan for bluefin tuna was amended. ICCAT further adopted a recommendation on the conservation of bigeye thresher sharks. In order to contribute to the conservation of fish stocks it is necessary to implement those measures.

- Ouring the Third International Meeting, held in May 2007, for the creation of a Regional Fisheries Management Organisation (SPRFMO) in the high seas of the South Pacific, the participants adopted interim measures, including fishing opportunities, in order to regulate pelagic fishing activities as well as bottom fisheries in that area until the establishment of such RFMO. Those measures were revised during the Eighth International Meeting for the creation of that SPRFMO held in November 2009. According to the agreement reached by the participants, those interim measures are voluntary and are not legally binding under international law. It is nevertheless advisable, in the light of the related provisions of the United Nations Fish Stock Agreement, to incorporate those measures into Union law.
- (18) At its Annual Meeting in 2009, the South East Atlantic Fisheries Organisation (SEAFO) adopted catch limits for two additional fish stocks in the SEAFO Convention Area. It is necessary to implement those catch limits into Union law.
- (19) For continuity reasons, certain third-country fishing vessels should be allowed to fish in EU waters under certain conditions and subject to Regulation (EC) No 1006/2008 and its implementing provisions.
- (20)Within the context of establishing fishing opportunities and in accordance with Article 11 of Regulation (EC) No 1342/2008, the Council may, on the basis of information provided by Member States and assessed by the STECF, exclude certain groups of vessels from the effort regime established in that Regulation, provided that appropriate data is available on cod catches and discards of the vessels concerned, that the percentage of cod catches does not exceed 1,5 % of the total catches of the group of vessels and that the inclusion of the group in the effort regime would constitute an administrative burden disproportionate to its overall impact on cod stocks. Poland provided information on the cod catches by a group of vessels consisting of one vessel targeting saithe in the North Sea with bottom trawls of mesh size equal to or larger than 100 mm. The United Kingdom provided information on the cod catches of two groups of vessels using bottom trawls to the west of Scotland. On the basis of that information as assessed by STECF, it can be established that the cod catches, including discards, of those groups of vessels do not exceed 1,5 % of their total catches. Having moreover regard to control and monitoring measures in place ensuring the monitoring and control of the fishing activities of those groups of vessels and considering that the inclusion of these groups would constitute an administrative burden disproportionate to the overall impact of that inclusion on cod stocks, it is appropriate to exclude those groups of vessels from the application of Chapter III of Regulation (EC) No 1342/2008, thus allowing to establish the effort limits for the concerned Member States accordingly.

Changes to legislation: There are outstanding changes not yet made to Council Regulation (EU) No 53/2010. Any changes that have already been made to the legislation appear in the content and are referenced with annotations. (See end of Document for details) View outstanding changes

(21) In accordance with Article 291 of the Treaty, the measures necessary for the fixing of the catch limits for certain short-lived stocks should be adopted in accordance with Council Decision 1999/468/EC of 28 June 1999 laying down the procedures for the exercise of implementing powers conferred on the Commission<sup>(36)</sup> for reasons of urgency,

#### HAS ADOPTED THIS REGULATION:

#### **Editorial Information**

X1 Substituted by Corrigendum to Council Regulation (EU) No 23/2010 of 14 January 2010 fixing for 2010 the fishing opportunities for certain fish stocks and groups of fish stocks, applicable in EU waters and, for EU vessels, in waters where catch limitations are required and amending Regulations (EC) No 1359/2008, (EC) No 754/2009, (EC) No 1226/2009 and (EC) No 1287/2009 (Official Journal of the European Union L 21 of 26 January 2010).



#### **SCOPE AND DEFINITIONS**



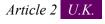
## Subject matter

- 1 This Regulation fixes the following fishing opportunities and the conditions functionally linked to the use of those fishing opportunities:
- for the year 2010, fishing opportunities for certain fish stocks and groups of fish stocks, and
- for the year 2011, certain effort limitations, and, for the periods set out in Section 2 of Chapter III of Title II and in Annexes IE and V, fishing opportunities for certain Antarctic stocks.

F12																
<u> </u>																

#### **Textual Amendments**

**F1** Deleted by Council Regulation (EU) No 219/2010 of 15 March 2010 amending Regulation (EU) No 53/2010 as regards the fishing opportunities for certain fish stocks and following the conclusion of the bilateral fisheries arrangements for 2010 with Norway and the Faroe Islands.

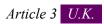


#### Scope

- 1 If not otherwise provided for, this Regulation shall apply to:
  - a EU vessels; and
  - b fishing vessels flying the flag of, and registered in, third countries ('third-country vessels') in EU waters.

Changes to legislation: There are outstanding changes not yet made to Council Regulation (EU) No 53/2010. Any changes that have already been made to the legislation appear in the content and are referenced with annotations. (See end of Document for details) View outstanding changes

- By way of derogation from paragraph 1, this Regulation, except footnote 1 to the table set out in Part B of Annex V, shall not apply to fishing operations conducted solely for the purpose of scientific investigations which are carried out with the permission and under the authority of the Member State whose flag the vessel concerned is flying and of which the Commission and the Member States in whose waters the research is carried out have been informed in advance. Member States conducting fishing operations for the purpose of scientific investigations shall inform the Commission, the Member States in whose waters the research is carried out, ICES and STECF of all catches from such fishing operations.
- Paragraph 2 shall not apply to fishing operations by vessels participating in initiatives regarding fully documented fisheries where such fisheries benefit from additional quotas.



#### **Definitions**

For the purposes of this Regulation, in addition to the definitions laid down in Article 3 of Regulation (EC) No 2371/2002, the following definitions shall apply:

- 'EU vessels' means fishing vessels defined in Article 3(d) of Regulation (EC) No (a) 2371/2002;
- (b) 'EU waters' means waters defined in Article 3(a) of Regulation (EC) No 2371/2002;
- 'total allowable catches' (TAC) means the quantity that can be taken and landed from (c) each stock each year;
- 'quota' means a proportion of the TAC allocated to the Union, Member States or third (d) countries;
- (e) 'international waters' means waters falling outside the sovereignty or jurisdiction of any State;
- (f) 'mesh size' means the mesh size as determined in accordance with Commission Regulation (EC) No 517/2008 of 10 June 2008 laying down detailed rules for the implementation of Council Regulation (EC) No 850/98 as regards the determination of the mesh size and assessing the thickness of twine of fishing nets<sup>(37)</sup>.;
- 'EU fishing fleet register' means the register set up by the Commission in accordance (g) with Article 15(3) of Regulation (EC) No 2371/2002;
- 'fishing logbook' means the logbook referred to in Article 14 of Regulation (EC) No (h) 1224/2009.



## Fishing zones

For the purposes of this Regulation, the following zone definitions shall apply:

- ICES (International Council for the Exploration of the Sea) zones are as defined in (a) Regulation (EC) No 218/2009;
- (b) 'Skagerrak' means the area bounded on the west by a line drawn from the Hanstholm lighthouse to the Lindesnes lighthouse and on the south by a line drawn from the

- Skagen lighthouse to the Tistlarna lighthouse and from this point to the nearest point on the Swedish coast;
- (c) 'Kattegat' means the area bounded on the north by a line drawn from the Skagen lighthouse to the Tistlarna lighthouse and from this point to the nearest point on the Swedish coast and on the south by a line drawn from Hasenøre to Gnibens Spids, from Korshage to Spodsbjerg and from Gilbjerg Hoved to Kullen;
- (d) 'Gulf of Cádiz' means the area of ICES zone IXa east of longitude 7° 23' 48" W;
- (e) CECAF (Eastern Central Atlantic or FAO major fishing zone 34) zones are as defined in Regulation (EC) No 216/2009;
- (f) NAFO (Northwest Atlantic Fisheries Organisation) zones are as defined in Regulation (EC) No 217/2009;
- (g) SEAFO (South East Atlantic Fisheries Organisation) Convention Area is as defined in the Convention on the Conservation and Management of Fishery Resources in the South-East Atlantic Ocean<sup>(38)</sup>;
- (h) the ICCAT (International Commission for the Conservation of Atlantic Tunas) Convention Area is as defined in the International Convention for the Conservation of Atlantic Tunas<sup>(39)</sup>;
- (i) CCAMLR (Convention on the Conservation of Antarctic Marine Living Resources) Convention Area is as defined in Regulation (EC) No 601/2004;
- (j) the IATTC (Inter American Tropical Tuna Convention) Convention Area is as defined in the Convention for the Strengthening of the Inter-American Tropical Tuna Commission established by the 1949 Convention between the United States of America and the Republic of Costa Rica<sup>(40)</sup>;
- (k) the IOTC (Indian Ocean Tuna Commission) Area is as defined in the Agreement for the establishment of the Indian Ocean Tuna Commission<sup>(41)</sup>;
- (1) 'SPRFMO (South Pacific Regional Fisheries Management Organisation) Convention Area' means the high seas area south of 10° N, north of the CCAMLR Convention Area, east of the SIOFA Convention Area as defined in the Southern Indian Ocean Fisheries Agreement<sup>(42)</sup>, and west of the areas of fisheries jurisdictions of South American States;
- (m) the WCPFC (Western and Central Pacific Fisheries Convention) Convention Area is as defined in the Convention on the Conservation and Management of Highly Migratory Fish Stocks in the Western and Central Pacific Ocean<sup>(43)</sup>.
- (n) 'high seas of the Bering Sea' means the area of the high seas of the Bering Sea beyond 200 nautical miles from the baselines from which the breadth of the territorial sea of the coastal States of the Bering Sea is measured.

Changes to legislation: There are outstanding changes not yet made to Council Regulation (EU) No 53/2010. Any changes that have already been made to the legislation appear in the content and are referenced with annotations. (See end of Document for details) View outstanding changes

TITLE II U.K.

## FISHING OPPORTUNITIES FOR EU VESSELS

CHAPTER I U.K.

#### **General provisions**

Article 5 U.K.

#### Catch limits and allocations

- 1 The catch limits for EU vessels in EU waters or in certain non-EU waters and the allocation of such catch limits among Member States and additional conditions in accordance with Article 2 of Regulation (EC) No 847/96 are set out in Annex I.
- EU vessels are hereby authorised to make catches, within the quota limits set out in Annex I, in waters falling within the fisheries jurisdiction of the Faroe Islands, Greenland, Iceland and Norway, and the fishing zone around Jan Mayen, subject to the conditions set out in Article 12 of and Annex III to this Regulation and in Regulation (EC) No 1006/2008 and its implementing provisions.
- The Commission shall fix the catch limits for the fisheries on sandeel in EU waters of ICES zones IIa, IIIa and IV according to the rules laid down in point 6 of Annex IID.
- The Commission shall fix catch limits for capelin in Greenland waters of ICES zones V and XIV available to the Union at 7,7 % of the capelin TAC as soon as the TAC has been established.
- 5 Catch limits for the stock of Norway pout in EU waters of ICES zones IIa, IIIa and IV and for the stock of sprat in EU waters of ICES zones IIa and IV may be revised by the Commission in accordance with the procedure referred to in Article 30(2) of Regulation (EC) No 2371/2002 in the light of scientific information collected during the first half of 2010.
- As a consequence of a revision of the stock of Norway pout in accordance with paragraph 5, the catch limits for the stocks of whiting in EU waters of ICES zone IIa, IIIa and IV and for the stocks of haddock in EU waters of ICES zone IIa, III and IV may be revised by the Commission in accordance with the procedure referred to in Article 30(2) of Regulation (EC) No 2371/2002 to take into account industrial by-catches in the Norway pout fishery.
- The Commission may fix the catch limits for the stock of anchovy in ICES zone VIII in accordance with the procedure referred to in Article 30(2) of Regulation (EC) No 2371/2002 in the light of scientific information collected during the first half of 2010.

Article 6 U.K.

## **Prohibited species**

It shall be prohibited for EU vessels to fish for, to retain on board, to tranship and to land the following species:

(a) basking shark (*Cetorhinus maximus*) and white shark (*Carcharodon carcharias*) in all EU and non-EU waters;

Changes to legislation: There are outstanding changes not yet made to Council Regulation (EU) No 53/2010. Any changes that have already been made to the legislation appear in the content and are referenced with annotations. (See end of Document for details) View outstanding changes

- (b) angel shark (*Squatina squatina*) in all EU waters;
- (c) common skate (*Dipturus batis*) in EU waters of ICES zones IIa, III, IV, VI, VII, VIII, IX and X;
- (d) undulate ray (*Raja undulata*) and white skate (*Rostroraja alba*) in EU waters of ICES zones VI, VII, VIII, IX and X, and
- (e) porbeagle (*Lamna nasus*) in international waters.

# Article 7 U.K.

#### **Special provisions on allocations**

- 1 The allocation of fishing opportunities among Member States as set out in Annex I shall be without prejudice to:
  - a exchanges made pursuant to Article 20(5) of Regulation (EC) No 2371/2002;
  - b reallocations made pursuant to Article 21(3) of Regulation (EEC) No 2847/93 or pursuant to Article 10(4) of Regulation (EC) No 1006/2008;
  - c additional landings allowed under Article 3 of Regulation (EC) No 847/96;
  - d quantities withheld in accordance with Article 4 of Regulation (EC) No 847/96;
  - e deductions made pursuant to Articles 105, 106 and 107 of Regulation (EC) No 1224/2009.
- 2 Except where otherwise specified in Annex I of this Regulation, Article 3 of Regulation (EC) No 847/96 shall apply to stocks subject to precautionary TAC and Article 3(2) and (3) and Article 4 of that Regulation to stocks subject to analytical TAC.



#### Fishing effort limits

From 1 February 2010 to 31 January 2011, the fishing effort measures laid down in:

- (a) Annex IIA shall apply for the management of certain stocks in the Kattegat, the Skagerrak, that part of ICES zone IIIa not covered by the Skagerrak and the Kattegat, ICES zones IV, VIa, VIIa, VIId and EU waters of ICES zones IIa and Vb;
- (b) Annex IIB shall apply for the recovery of hake and Norway lobster in ICES zones VIIIc and IXa with the exception of the Gulf of Cádiz;
- (c) Annex IIC shall apply for the management of the sole stock in ICES zone VIIe;
- (d) Annex IID shall apply for the management of sandeel stocks in EU waters of ICES zones IIa, IIIa and IV.

# Article 9 U.K.

#### Catch and effort limits deep-sea fisheries

In addition to the catch limits laid down in Regulation (EC) No 1359/2008 of 28 November 2008 fixing for 2009 and 2010 the fishing opportunities for Community fishing vessels for certain deep-sea fish stocks<sup>(44)</sup>, it shall be prohibited to catch and to retain on board,

TITLE II CHAPTER I Document Generated: 2024-06-28

Changes to legislation: There are outstanding changes not yet made to Council Regulation (EU) No 53/2010. Any changes that have already been made to the legislation appear in the content and are referenced with annotations. (See end of Document for details) View outstanding changes

to tranship or to land any aggregate quantity of the deep-sea species and of Greenland halibut in excess of 100 kg in each sea trip, unless the vessel in question holds a deep-sea permit issued in accordance with Article 3 of Regulation (EC) No 2347/2002.

- Member States shall ensure that fishing activities which lead to catches and retention on board of more than 10 tonnes each calendar year of deep-sea species and of Greenland halibut by vessels flying their flag and registered in their territory shall be subject to a deep-sea fishing permit.
- Member States shall ensure that for 2010 the fishing effort levels, measured in kilowatt days absent from port, by vessels holding deep-sea fishing permits do not exceed 65 % of the average annual fishing effort deployed by the vessels of the Member State concerned in 2003 on trips when deep-sea fishing permits were held and/or deep-sea species, as listed in Annexes I and II to Regulation (EC) No 2347/2002, were caught. This paragraph shall apply only to fishing trips on which more than 100 kg of deep-sea species, other than greater silver smelt, were caught.

# Article 10 U.K.

## Conditions for landing catches and by-catches

- Fish from stocks for which catch limits are established shall be retained on board or landed only if:
  - a the catches have been taken by vessels of a Member State having a quota and that quota is not exhausted; or
  - b the catches consist of a share in a Union quota which has not been allocated by quota among Member States, and that Union quota has not been exhausted.
- 2 By way of derogation from paragraph 1, the following fish may be retained on board and landed even if a Member State has no quotas or the quotas or shares are exhausted:
  - a species, other than herring and mackerel, where
    - (i) they are caught mixed with other species with nets whose mesh size is less than 32 mm in accordance with Article 4 of Regulation (EC) No 850/98; and
    - (ii) the catches are not sorted either on board or on landing;

or

- b mackerel, where
  - (i) they are caught mixed with horse mackerel or pilchard;
  - (ii) they do not exceed 10 % of the total weight of mackerel, horse mackerel and pilchard on board; and
  - (iii) the catches are not sorted either on board or on landing.
- All landings shall count against the quota or, if the Union quota has not been allocated between Member States by quotas, against the Union quota, except for catches made in accordance with paragraph 2.
- The percentage of by-catches and their disposal shall be determined in accordance with Articles 4 and 11 of Regulation (EC) No 850/98.

# Article 11 U.K.

# Restrictions on the use of certain fishing opportunities

During the period from 1 May to 31 July 2010 it shall be prohibited to fish for or retain on board any marine organisms other than herring, mackerel, pilchard/sardines, horse mackerel, sprat, blue whiting and argentines within the area bounded by rhumb lines sequentially joining the following positions:

Point	Latitude	Longitude
1	52° 27' N	12° 19' W
2	52° 40' N	12° 30' W
3	52° 47' N	12° 39,600' W
4	52° 47' N	12° 56' W
5	52° 13,5' N	13° 53,830' W
6	51° 22' N	14° 24' W
7	51° 22' N	14° 03' W
8	52° 10' N	13° 25' W
9	52° 32' N	13° 07,500' W
10	52° 43' N	12° 55' W
11	52° 43' N	12° 43' W
12	52° 38,800' N	12° 37' W
13	52° 27' N	12° 23' W
14	52° 27' N	12° 19' W

# Article 12 U.K.

# Unsorted landings in ICES zones IIIa, IV and VIId and EU waters of ICES zone IIa

- When catch limits of a Member State for herring in ICES zones IIIa, IV and VIId and EU waters of ICES zone IIa are exhausted, vessels flying the flag of that Member State, registered in the Union and operating within the fisheries to which the relevant catch limitations apply shall be prohibited from landing catches which are unsorted and which contain herring.
- 2 Member States shall ensure that an adequate sampling programme is in place allowing an efficient monitoring of unsorted landings by species caught in ICES zones IIIa, IV and VIId and EU waters of ICES zone IIa.
- 3 Unsorted catches in ICES zones IIIa, IV and VIId and EU waters of ICES zone IIa shall be landed only at ports and landing locations where a sampling programme as referred to in paragraph 2 is in place.

Article 13 U.K.

#### **Data transmission**

When, pursuant to Articles 33 and 34 of Regulation (EC) No 1224/2009, Member States send the Commission data relating to landings of quantities of stocks caught, they shall use the stock codes set out in Annex I to this Regulation.

CHAPTER II U.K.

## Fishing authorisation in third-country waters

Article 14 U.K.

## Fishing authorisations

- 1 The maximum number of fishing authorisations for EU vessels fishing in waters of a third country is set out in Annex III.
- Where one Member State transfers quota to another Member State (swap) in the fishing areas set out in Annex III on the basis of Article 20(5) of Regulation (EC) No 2371/2002, the transfer shall include an appropriate transfer of fishing authorisations and shall be notified to the Commission. However, the total number of fishing authorisations for each fishing area, as set out in Annex III, shall not be exceeded.

CHAPTER III U.K.

#### Fishing opportunities in waters of regional fisheries management organisations

Section 1 U.K.

#### **ICCAT** convention Area

[F2 Article 15] U.K.

## Fishing and farming and fattening capacity limitations for bluefin tuna

- The number of EU bait boats and trolling boats authorised to fish actively for bluefin tuna between 8 kg/75 cm and 30 kg/115 cm in the Eastern Atlantic shall be limited as set out in point 1 of Annex IV.
- The number of EU coastal artisanal fishing vessels authorised to fish actively for bluefin tuna between 8 kg/75 cm and 30 kg/115 cm in the Mediterranean shall be limited as set out in point 2 of Annex IV.
- 3 The number of EU vessels fishing for bluefin tuna in the Adriatic Sea for farming purposes authorised to fish actively for bluefin tuna between 8 kg/75 cm and 30 kg/115 cm shall be limited as set out in point 3 of Annex IV.

- 4 The number and total capacity in gross tonnage of fishing vessels authorised to fish for, retain on board, tranship, transport, or land bluefin tuna in the eastern Atlantic and Mediterranean shall be limited as set out in point 4 of Annex IV.
- 5 The number of traps engaged in the eastern Atlantic and Mediterranean bluefin tuna fishery shall be limited as set out in point 5 of Annex IV.
- The bluefin tuna farming capacity, the fattening capacity and the maximum input of wild caught bluefin tuna allocated to the farms in the eastern Atlantic and Mediterranean shall be limited as set out in point 6 of Annex IV.]

#### **Textual Amendments**

**F2** Substituted by Council Regulation (EU) No 712/2010 of 26 July 2010 amending Regulation (EU) No 53/2010 as regards certain fishing opportunities and amending Regulation (EC) No 754/2009.

# Article 16 U.K.

## Additional conditions to the bluefin tuna quota allocated in Annex ID

In addition to Article 7(2) of Regulation (EC) No 302/2009, purse-seine fishing for bluefin tuna shall be prohibited in the eastern Atlantic and Mediterranean during the period from 15 April to 15 May 2010.

# Article 17 U.K.

#### Recreational and sport fisheries

Member States shall allocate a specific quota of bluefin tuna for recreational and sport fisheries from their quotas allocated set out in Annex ID.

# Article 18 U.K.

#### **Sharks**

- Retaining on board, transhipping or landing any part or whole carcass of bigeye thresher sharks (*Alopias superciliosus*) in any fishery shall be prohibited.
- 2 It shall be prohibited to undertake a directed fishery for species of thresher sharks of the genus *Alopias*.

Changes to legislation: There are outstanding changes not yet made to Council Regulation (EU) No 53/2010. Any changes that have already been made to the legislation appear in the content and are referenced with annotations. (See end of Document for details) View outstanding changes

Section 2 U.K.

#### **CCAMLR** convention Area

Article 19 U.K.

#### Prohibitions and catch limitations

- 1 Direct fishing of the species set out in Annex V, Part A, shall be prohibited in the zones and during the periods set out in that Annex.
- 2 For new and exploratory fisheries, the catch and by-catch limits set out in Annex V, Part B, shall apply in the subareas set out in that Part.

Article 20 U.K.

#### **Exploratory fisheries**

- Fishing vessels flying the flag of, and registered in a Member State that have been notified to CCAMLR in accordance with Articles 7 and 7a of Regulation (EC) No 601/2004 may participate in longline exploratory fisheries for *Dissostichus* spp. in FAO Subareas 88.1 and 88.2 as well as in Divisions 58.4.1 and 58.4.2 outside areas of national jurisdiction.
- With regard to FAO Subareas 88.1 and 88.2 as well as Divisions 58.4.1 and 58.4.2 total catch and by-catch limits per subarea and division, and their distribution among Small Scale Research Units (SSRUs) within each of them, shall be as set out in Annex V, Part B. Fishing in any SSRU shall cease when the reported catch reaches the specified catch limit, and that SSRU shall be closed to fishing for the remainder of the season.
- Fishing shall take place over as large a geographical and bathymetric range as possible to obtain the information necessary to determine fishery potential and to avoid over-concentration of catch and fishing effort. However, fishing in FAO Subareas 88.1 and 88.2 as well as in Divisions 58.4.1 and 58.4.2 shall be prohibited in depths less than 550 m.

Article 21 U.K.

#### Krill fishery during the 2010/2011 fishing season

- Only those Member States which are Members of the CCAMLR Commission may fish for krill (*Euphausia superba*) in the CCAMLR Convention Area during the 2010/2011 fishing season. If such a Member State intends to fish for krill in the CCAMLR Convention Area, it shall notify the CCAMLR Secretariat and the Commission in accordance with Article 5a of Regulation (EC) No 601/2004 and in any case no later than 1 June 2010:
  - a of its intention to fish for krill, using the format laid down in Annex V, Part C;
  - b of the net configuration form, using the format laid down in Annex V, Part D.
- The notification referred to in paragraph 1 shall include the information provided for in Article 3 of Regulation (EC) No 601/2004 for each vessel to be authorised by the Member State to participate in the krill fishery.
- 3 Member States intending to fish for krill in the CCAMLR Convention Area shall only notify authorised vessels flying its flag at the time of the notification.

- 4 Member States shall be entitled to authorise participation in a krill fishery by a vessel other than those notified to CCAMLR in accordance with paragraphs 1, 2 and 3, if an authorised vessel is prevented from participation due to legitimate operational reasons or *force majeure*. In such circumstances the Member State concerned shall immediately inform the CCAMLR Secretariat and the Commission, providing:
  - a full details of the intended replacement vessel(s) referred to in paragraph 2, including information provided for in Article 3 of Regulation (EC) No 601/2004;
  - b a comprehensive account of the reasons justifying the replacement and any relevant supporting evidence or references.
- 5 Member States shall not authorise a vessel on either of the CCAMLR IUU Vessel Lists to participate in krill fisheries.

Article 22 U.K.

#### Closure of all fisheries

- Following notification by the CCAMLR Secretariat of the closure of a fishery due to the exhaustion of the TAC as set out in Annex IE, Member States shall ensure that all vessels flying their flag and fishing in the area, management area, subarea, division, SSRU or other management unit, subject to the closure notice, shall remove all their fishing gear from the water by the notified closure date and time.
- On receipt of such notification by the vessel, no further longlines may be set within 24 hours of the notified date and time. If such notification is received less than 24 hours before the closure date and time, no further longlines may be set following receipt of that notification.
- 3 In the case of closure of the fishery referred to in paragraph 1, all vessels shall depart from the fishing area as soon as all fishing gear has been removed from the water.
- Where a vessel is unable to remove all its fishing gear from the water by the notified closure date and time for reasons relating to:
  - a the safety of the vessel and crew;
  - b the limitations which may arise from adverse weather conditions;
  - c sea-ice cover; or
  - d the need to protect the Antarctic marine environment,

the vessel shall notify its flag Member State of the situation. The Member States shall promptly notify the CCAMLR Secretariat and the Commission. The vessel shall nonetheless make all reasonable efforts to remove all its fishing gear from the water as soon as possible.

- If paragraph 4 applies, Member States shall carry out an investigation of the vessel's actions and, according to its domestic procedures, report the CCAMLR Secretariat and the Commission of its findings no later than before the next CCAMLR meeting. The final report shall assess whether the vessel made all reasonable efforts to remove all its fishing gear from the water:
  - a by the notified closure date and time; and
  - b as soon as possible after the notification referred to in paragraph 4.
- Where a vessel does not depart from the closed area as soon as all fishing gear has been removed from the water, the flag Member State shall ensure that the CCAMLR Secretariat and the Commission are informed.

Changes to legislation: There are outstanding changes not yet made to Council Regulation (EU) No 53/2010. Any changes that have already been made to the legislation appear in the content and are referenced with annotations. (See end of Document for details) View outstanding changes

Section 3 U.K.

**IOTC Area** 

Article 23 U.K.

#### Limitation of fishing capacity of vessels fishing in the IOTC Area

- 1 The maximum number of EU vessels fishing for tropical tunas in the IOTC Area and the corresponding capacity in gross tonnage (GT) shall be as set out in point 1 of Annex VI.
- 2 The maximum number of EU vessels fishing for swordfish (*Xiphias gladius*) and albacore (*Thunnus alalunga*) in the IOTC Area and the corresponding capacity in GT shall be as set out in point 2 of Annex VI.
- Member States may change the number of vessels referred to in paragraphs 1 and 2 by gear type provided that they can demonstrate to the Commission that this change does not lead to an increase of fishing effort on the fish stocks involved.
- Member States shall ensure that, where there is a proposed transfer of capacity to their fleet, vessels to be transferred are on the IOTC Record of Vessels or on the record of vessels of other tuna regional fisheries organisations. No vessels featuring on the list of vessels engaged in illegal, unreported and unregulated fishing activities (IUU vessels) of any regional fisheries management organisation may be transferred.
- In order to take into account the implementation of the development plans submitted to the IOTC, Member States may only increase the limitations of fishing capacity, as mentioned in this Article, within the limits set out in those development plans.

Section 4 U.K.

#### **SPRFMO** convention Area

Article 24 U.K.

#### Pelagic fisheries – capacity limitation

Member States having actively exercised pelagic fisheries activities in the SPRFMO Convention Area in 2007, 2008 or 2009 shall limit the total level of GT of vessels flying their flag and fishing for pelagic stocks in 2010 to the levels of total 78 610 GT in the SPRFMO Convention Area in such manner that sustainable exploitation of the pelagic fishery resources in South Pacific is ensured.

Article 25 U.K.

## **Pelagic fisheries - catch limits**

Only Member States having actively exercised pelagic fisheries activities in the SPRFMO Convention Area in the years 2007, 2008 or 2009, as referred to in Article 24, may fish for pelagic stocks in this Area in accordance with the catch limits set out in Annex IJ.

- 2 Member States shall notify the Commission on a monthly basis of the names and characteristics, including GT, of their vessels engaged in the fishery referred to in this Article.
- For the purpose of monitoring the fishery referred to in this Article, Member States shall send to the Commission, for forwarding to the SPRFMO Interim Secretariat, records from vessel monitoring systems (VMS), monthly catch reports and, where available, port calls at the latest by the fifteenth day of the following month.

Article 26 U.K.

#### **Bottom fisheries**

Member States shall limit bottom fishing effort or catch in the SPRFMO Convention Area to the average annual levels over the period from 1 January 2002 to 31 December 2006 in terms of the number of fishing vessels and other parameters that reflect the level of catch, fishing effort and fishing capacity and to only those parts of the SPRFMO Convention Area where bottom fisheries has occurred during the previous fishing season.

Section 5 U.K.

#### **IATTC** convention Area

Article 27 U.K.

#### **Purse-seine fisheries**

- The fishing by purse-seine vessels for yellowfin tuna (*Thunnus albacares*), bigeye tuna (*Thunnus obesus*) and skipjack tuna (*Katsuwonus pelamis*) shall be prohibited:
  - a either from 29 July to 28 September 2010 or from 10 November 2010 to 18 January 2011 in the area defined by the following limits:
    - the Pacific coastlines of the Americas,
    - longitude 150° W,
    - latitude 40° N,
    - latitude 40° S;
  - b from 29 September to 29 October 2010 in the area defined by the following limits:
    - longitude 94° W,
    - longitude 110° W,
    - latitude 3° N,
    - latitude 5° S.
- The Member States concerned shall notify the Commission of the selected period of closure referred to in paragraph 1(a) before 1 April 2010. All the purse-seine vessels of the Member States concerned shall stop purse-seine fishing in the defined area during the period selected.
- 3 Purse-seine vessels fishing for tuna in the IATTC Regulatory Area shall retain on board and then land all yellowfin, bigeye and skipjack tuna caught, except fish considered unfit for human consumption for reasons other than size. A single exception shall be the final set of a

trip when there may be insufficient well space remaining to accommodate all the tuna caught in that set.

Section 6 U.K.

#### **SEAFO** convention Area

Article 28 U.K.

## Measures for the protection of deep water sharks

Directed fishing for the following deep water sharks in the SEAFO Convention Area shall be prohibited: skates (*Rajidae*), spiny dogfish (*Squalus acanthias*), blurred smooth lanternshark (*Etmopterus bigelowi*), shorttail lanternshark (*Etmopterus brachyurus*), great lanternshark (*Etmopterus princeps*), smooth lanternshark (*Etmopterus pusillus*), ghost catshark (*Apristurus manis*), velvet dogfish (*Scymnodon squamulosus*) and deepsea sharks of super-order *Selachimorpha*.

Section 7 U.K.

#### WCPFC convention Area

Article 29 U.K.

# Fishing effort limitations for bigeye tuna, yellowfin tuna, skipjack tuna and south Pacific albacore

Member States shall ensure that the total fishing effort for bigeye tuna (*Thunnus obesus*), yellowfin tuna (*Thunnus albacares*), skipjack tuna (*Katsuwonus pelamis*) and south Pacific albacore (*Thunnus alalunga*) in the WCPFC Convention Area is limited to the fishing effort provided for in fisheries partnership agreements between the Union and coastal States in the region.

Article 30 U.K.

## Closed area for FAD fishing

- In the part of the WCPFC Convention Area located between 20° N and 20° S, fishing activities of purse-seine vessels making use of fish aggregating devices (FADs) shall be prohibited between 00:00 hours on 1 July 2010 and 24:00 hours on 30 September 2010. During this period, a purse-seine vessel may only engage in fishing operations within that part of the WCPFC Convention Area if it carries onboard an observer to monitor that at no time does the vessel:
  - a deploy or service a FAD or associated electronic device;
  - b fish on schools in association with FADs.
- All purse-seine vessels fishing in the part of the WCPFC Convention Area referred to in paragraph 1 shall retain onboard and land or tranship all bigeye, yellowfin and skipjack tuna caught.

- 3 Paragraph 2 shall not apply in the following cases:
  - a in the final set of a trip, if the vessel has insufficient well space left to accommodate all fish;
  - b where the fish is unfit for human consumption for reasons other than those connected with size; or
  - c when a serious malfunction of freezer equipment occurs.

# [F3 Article 30a U.K.

## Closed areas for purse-seine fisheries

The fishing by purse-seine vessels for bigeye tuna and yellowfin tuna shall be prohibited in the following high seas areas:

- (a) the international waters enclosed by the boundaries of the exclusive economic zones of Indonesia, Palau, Micronesia and Papua New Guinea;
- (b) the international waters enclosed by the boundaries of the exclusive economic zones of Micronesia, Marshall Islands, Nauru, Kiribati, Tuvalu, Fiji, Solomon Islands and Papua New Guinea.]

#### **Textual Amendments**

**F3** Inserted by Council Regulation (EU) No 219/2010 of 15 March 2010 amending Regulation (EU) No 53/2010 as regards the fishing opportunities for certain fish stocks and following the conclusion of the bilateral fisheries arrangements for 2010 with Norway and the Faroe Islands.

# Article 31 U.K.

#### Limitations to the number of vessels authorised to fish swordfish

The maximum number of EU vessels authorised to fish for swordfish (*Xiphias gladius*) in areas south of 20° S of the WCPFC Convention Area shall be as indicated in Annex VII.

Section 8 U.K.

**Bering Sea** 

Article 32 U.K.

Prohibition to fish in the high seas of the Bering Sea

Fishing for pollock (*Theragra chalcogramma*) in the high seas of the Bering Sea shall be prohibited.

Changes to legislation: There are outstanding changes not yet made to Council Regulation (EU) No 53/2010. Any changes that have already been made to the legislation appear in the content and are referenced with annotations. (See end of Document for details) View outstanding changes

# TITLE III U.K.

## FISHING OPPORTUNITIES FOR THIRD-COUNTRY VESSELS IN EU WATERS

Article 33 U.K.

#### **Catch limits**

Fishing vessels flying the flag of Norway and fishing vessels registered in the Faroe Islands shall be authorised to make catches in EU waters within the catch limits set out in Annex I and subject to the conditions provided for in Chapter III of Regulation (EC) No 1006/2008 and in this Title.

# Article 34 U.K.

#### Fishing authorisations

- 1 The maximum number of fishing authorisations for third-country vessels fishing in EU waters is laid down in Annex VIII.
- 2 Fish from stocks for which catch limits are fixed shall not be retained on board or landed unless the catches have been taken by third-country vessels having a quota and that quota is not exhausted.

# Article 35 U.K.

#### **Prohibited species**

It shall be prohibited for third-country vessels to fish for, to retain on board, to tranship and to land the following species:

- (a) basking shark (*Cetorhinus maximus*) and white shark (*Carcharodon carcharias*) in all EU waters;
- (b) angel shark (*Squatina squatina*) in all EU waters;
- (c) common skate (*Dipturus batis*) in EU waters of ICES zones IIa, III, IV, VI, VII, VIII, IX and X; and
- (d) undulate ray (*Raja undulata*) and white skate (*Rostroraja alba*) in EU waters of ICES zones VI, VII, VIII, IX and X.

Changes to legislation: There are outstanding changes not yet made to Council Regulation (EU) No 53/2010. Any changes that have already been made to the legislation appear in the content and are referenced with annotations. (See end of Document for details) View outstanding changes

# TITLE IV U.K.

## FINAL PROVISIONS

Article 36 U.K.

## Amendment of Regulation (EC) No 1359/2008

In Part 2 of the Annex to Regulation (EC) No 1359/2008, the entry concerning roundnose grenadier in Community waters and waters not under the sovereignty or jurisdiction of third countries of ICES subarea III is replaced by the following:

'Species:	Roundnos grenadier rupestris	se Coryphaenoides	Zone:	Community waters and waters not under the sovereignty or jurisdiction of third countries of III*(RNG/03-)
Year	2009	2010		
Denmark	804	804		
Germany	5	5		
Sweden	41	41		
EC	850	850		

a No directed fishery for roundnose grenadier shall be conducted in ICES zone IIIa pending consultations between the European Union and Norway.'

Article 37 U.K.

#### Amendment of Regulation (EC) No 754/2009

In Article 1 of Regulation (EC) No 754/2009, the following points are added:

- c) the group of vessels flying the flag of the United Kingdom, participating in the fishery indicated in the request from the United Kingdom dated 18 June 2009, targeting Norway lobster and using bottom trawls and seines of mesh size equal to or larger than 70 mm and less than 100 mm in the West of Scotland, in particular in the Minch (ICES statistical rectangles 42 E3, 42 E4, 43 E3, 43 E4, 44 E3, 44 E4, 45 E3);
- d) the group of vessels flying the flag of the United Kingdom, participating in the fishery indicated in the request from the United Kingdom dated 18 June 2009, targeting Norway lobster and using bottom trawls and seines of mesh size equal to or larger than 70 mm and less than 100 mm in the West of Scotland, in particular in the Firth of Clyde (ICES statistical rectangles 39 E5 and 40 E5);

Changes to legislation: There are outstanding changes not yet made to Council Regulation (EU) No 53/2010. Any changes that have already been made to the legislation appear in the content and are referenced with annotations. (See end of Document for details) View outstanding changes

e) the group of vessels flying the flag of Poland, participating in the fishery indicated in the request from Poland dated 24 April 2009 as completed by correspondence dated 11 July 2009, targeting saithe and using bottom trawls of mesh size equal to or larger than 100 mm in the North Sea and EU waters of ICES zone IIa with full-time observer coverage..

Article 38 U.K.

## Amendment of Regulation (EC) No 1226/2009

Article 2 of Council Regulation (EC) No 1226/2009 of 20 November 2009 fixing the fishing opportunities and associated conditions for certain fish stocks and groups of fish stocks applicable in the Baltic Sea for 2010<sup>(45)</sup> is replaced by the following:

#### Article 2

#### Scope

- 1 This Regulation shall apply to Community fishing vessels ('Community vessels') operating in the Baltic Sea.
- By way of derogation from paragraph 1, this Regulation shall not apply to fishing operations conducted solely for the purpose of scientific investigations which are carried out with the permission and under the authority of the Member State whose flag the vessel concerned is flying and of which the Commission and the Member States in whose waters the research is carried out have been informed in advance. Member States conducting fishing operations for the purpose of scientific investigations shall inform the Commission, the Member States in whose waters the research is carried out, ICES and STECF of all catches from such fishing operations.
- 3 Paragraph 2 shall not apply to fishing operations by vessels participating in initiatives regarding fully documented fisheries where such fisheries benefit from additional quotas.

Article 39 U.K.

## Amendment of Regulation (EC) No 1287/2009

Article 2 of Council Regulation (EC) No 1287/2009 of 27 November 2009 fixing the fishing opportunities and the conditions relating thereto for certain fish stocks applicable in the Black Sea for 2010<sup>(46)</sup> is replaced by the following:

#### Article 2

#### Scope

- 1 This Regulation shall apply to Community fishing vessels ('Community vessels') operating in the Black Sea.
- By way of derogation from paragraph 1, this Regulation shall not apply to fishing operations conducted solely for the purpose of scientific investigations which are carried out with the permission and under the authority of the Member State whose flag the vessel concerned is flying and of which the Commission and the Member States in whose waters the research is carried out have been informed in advance. Member States conducting fishing operations for the

TITLE IV

Document Generated: 2024-06-28

Changes to legislation: There are outstanding changes not yet made to Council Regulation (EU) No 53/2010. Any changes that have already been made to the legislation appear in the content and are referenced with annotations. (See end of Document for details) View outstanding changes

purpose of scientific investigations shall inform the Commission, the Member States in whose waters the research is carried out, ICES and STECF of all catches from such fishing operations.

3 Paragraph 2 shall not apply to fishing operations by vessels participating in initiatives regarding fully documented fisheries where such fisheries benefit from additional quota.

Article 40 U.K.

## Entry into force and application

This Regulation shall enter into force on the day following that of its publication in the *Official Journal of the European Union*.

It shall apply from 1 January 2010.

Where the fishing opportunities for the CCAMLR Convention Area are set for periods starting before 1 January 2010, Section 2 of Chapter III of Title II and Annexes IE and V shall apply with effect from the beginning of the respective periods of application of those fishing opportunities.

This Regulation shall be binding in its entirety and directly applicable in all Member States.

# ANNEX I U.K.

CATCH LIMITS APPLICABLE TO EU VESSELS IN AREAS WHERE CATCH LIMITS EXIST AND FOR THIRD-COUNTRY VESSELS IN EU WATERS, BY SPECIES AND BY AREA (IN TONNES LIVE WEIGHT, EXCEPT WHERE OTHERWISE SPECIFIED)

All catch limits set out in this Annex shall be considered as quotas for the purposes of Article 5 of this Regulation and shall therefore be subject to the rules set out in Regulation (EC) No 1224/2009, and in particular Articles 33 and 34 thereof.

The references to fishing zones are references to ICES zones, unless otherwise specified.

Within each area, fish stocks are referred to following the alphabetical order of the Latin names of the species. The following table of correspondences of Latin names and common names is given for the purposes of this Regulation:

Scientific name	Alpha-3 code	Common name
Amblyraja radiata	RJR	Starry ray
Ammodytes spp.	SAN	Sandeels
Argentina silus	ARU	Greater silver smelt
Beryx spp.	ALF	Alfonsinos
Brosme brosme	USK	Tusk
Centrophorus squamosus	GUQ	Leafscale gulper shark
Centroscymnus coelolepis	CYO	Portuguese dogfish
Chaceon (Geryon) quinquedens	CRR	Deep sea red crab
Champsocephalus gunnari	ANI	Antarctic icefish
Chionoecetes spp.	PCR	Snow crab
Clupea harengus	HER	Herring
Coryphaenoides rupestris	RNG	Roundnose grenadier
Dalatias licha	SCK	Kitefin shark
Deania calcea	DCA	Birdbeak dogfish
Dipturus batis	RJB	Common skate
Dissostichus eleginoides	ТОР	Patagonian toothfish
Engraulis encrasicolus	ANE	Anchovy
Etmopterus princeps	ETR	Great lanternshark
Etmopterus pusillus	ETP	Smooth lanternshark
Euphausia superba	KRI	Krill
Gadus morhua	COD	Cod
Galeorhinus galeus	GAG	Tope shark
Glyptocephalus cynoglossus	WIT	Witch flounder

Hippoglossoides platessoides	PLA	American plaice
Hippoglossus hippoglossus	HAL	Atlantic halibut
Hoplostethus atlanticus	ORY	Orange roughy
Illex illecebrosus	SQI	Shortfin squid
Lamna nasus	POR	Porbeagle
Lepidonotothen squamifrons	NOS	Grey rockcod
Lepidorhombus spp.	LEZ	Megrims
Leucoraja circularis	RJI	Sandy ray
Leucoraja fullonica	RJF	Shagreen ray
Leucoraja naevus	RJN	Cuckoo ray
Limanda ferruginea	YEL	Yellowtail flounder
Limanda limanda	DAB	Dab
Lophiidae	ANF	Anglerfish
Macrourus spp.	GRV	Grenadiers
Makaira nigricans	BUM	Blue marlin
Mallotus villosus	CAP	Capelin
Martialia hyadesi	SQS	Squid
Melanogrammus aeglefinus	HAD	Haddock
Merlangius merlangus	WHG	Whiting
Merluccius merluccius	HKE	Hake
Micromesistius poutassou	WHB	Blue whiting
Microstomus kitt	LEM	Lemon sole
Molva dypterygia	BLI	Blue ling
Molva molva	LIN	Ling
Nephrops norvegicus	NEP	Norway lobster
Pandalus borealis	PRA	Northern prawn
Paralomis spp.	PAI	Crabs
Penaeus spp.	PEN	'Penaeus' shrimps
Platichthys flesus	FLE	Flounder
Pleuronectes platessa	PLE	Plaice
Pleuronectiformes	FLX	Flatfish
Pollachius pollachius	POL	Pollack
Pollachius virens	POK	Saithe
Psetta maxima	TUR	Turbot

Raja brachyura	RJH	Blonde ray
Raja clavata	RJC	Thornback ray
Raja (Dipturus) nidarosiensis	JAD	Norwegian skate
Raja microocellata	RJE	Small-eyed ray
Raja montagui	RJM	Spotted ray
Raja undulata	RJA	Undulate ray
Rajiformes - Rajidae	SRX-RAJ	Skates and rays
Reinhardtius hippoglossoides	GHL	Greenland halibut
Rostroraja alba	RJA	White skate
Scomber scombrus	MAC	Mackerel
Scophthalmus rhombus	BLL	Brill
Sebastes spp.	RED	Redfish
Solea solea	SOL	Common sole
Soleidae.	SOX	Sole
Sprattus sprattus	SPR	Sprat
Squalus acanthias	DGS	Spurdog/dogfish
Tetrapturus albidus	WHM	White marlin
Thunnus maccoyii	SBF	Southern bluefin tuna
Thunnus obesus	BET	Bigeye tuna
Thunnus thynnus	BFT	Bluefin tuna
Trachurus spp.	JAX	Horse mackerel
Trisopterus esmarkii	NOP	Norway pout
Urophycis tenuis	HKW	White hake
Xiphias gladius	SWO	Swordfish

The following table of correspondences of common names and Latin names is given exclusively for explanatory purposes:

Alfonsinos	ALF	Beryx spp.
American plaice	PLA	Hippoglossoides platessoides
Anchovy	ANE	Engraulis encrasicolus
Anglerfish	ANF	Lophiidae
Antarctic icefish	ANI	Champsocephalus gunnari
Atlantic halibut	HAL	Hippoglossus hippoglossus
Bigeye tuna	BET	Thunnus obesus

Birdbeak dogfish	DCA	Deania calcea
Blonde ray	RJH	Raja brachyura
Blue ling	BLI	Molva dypterygia
Blue marlin	BUM	Makaira nigricans
Blue whiting	WHB	Micromesistius poutassou
Bluefin tuna	BFT	Thunnus thynnus
Brill	BLL	Scophthalmus rhombus
Capelin	CAP	Mallotus villosus
Cod	COD	Gadus morhua
Common skate	RJB	Dipturus batis
Common sole	SOL	Solea solea
Crabs	PAI	Paralomis spp.
Cuckoo ray	RJN	Leucoraja naevus
Dab	DAB	Limanda limanda
Deep sea red crab	CRR	Chaceon (Geryon) quinquedens
Flatfish	FLX	Pleuronectiformes
Flounder	FLE	Platichthys flesus
Great lanternshark	ETR	Etmopterus princeps
Greater silver smelt	ARU	Argentina silus
Greenland halibut	GHL	Reinhardtius hippoglossoides
Grenadiers	GRV	Macrourus spp.
Grey rockcod	NOS	Lepidonotothen squamifrons
Haddock	HAD	Melanogrammus aeglefinus
Hake	HKE	Merluccius merluccius
Herring	HER	Clupea harengus
Horse mackerel	JAX	Trachurus spp.
Kitefin shark	SCK	Dalatias licha
Krill	KRI	Euphausia superba
Leafscale gulper shark	GUQ	Centrophorus squamosus
Lemon sole	LEM	Microstomus kitt
Ling	LIN	Molva molva
Mackerel	MAC	Scomber scombrus
Megrims	LEZ	Lepidorhombus spp.

Northern prawn	PRA	Pandalus borealis
Norway lobster	NEP	Nephrops norvegicus
Norway pout	NOP	Trisopterus esmarkii
Norwegian skate	JAD	Raja (Dipturus) nidarosiensis
Orange roughy	ORY	Hoplostethus atlanticus
Patagonian toothfish	ТОР	Dissostichus eleginoides
'Penaeus' shrimps	PEN	Penaeus spp.
Plaice	PLE	Pleuronectes platessa
Pollack	POL	Pollachius pollachius
Porbeagle	POR	Lamna nasus
Portuguese dogfish	CYO	Centroscymnus coelolepis
Redfish	RED	Sebastes spp.
Roundnose grenadier	RNG	Coryphaenoides rupestris
Saithe	POK	Pollachius virens
Sandeels	SAN	Ammodytes spp.
Sandy ray	RJI	Leucoraja circularis
Shagreen ray	RJF	Leucoraja fullonica
Shortfin squid	SQI	Illex illecebrosus
Skates and rays	SRX-RAJ	Rajiformes - Rajidae
Small-eyed ray	RJE	Raja microocellata
Smooth lanternshark	ETP	Etmopterus pusillus
Snow crab	PCR	Chionoecetes spp.
Sole	SOX	Soleidae
Southern bluefin tuna	SBF	Thunnus maccoyii
Spotted ray	RJM	Raja montagui
Sprat	SPR	Sprattus sprattus
Spurdog/dogfish	DGS	Squalus acanthias
Squid	SQS	Martialia hyadesi
Starry ray	RJR	Amblyraja radiata
Swordfish	SWO	Xiphias gladius
Thornback ray	RJC	Raja clavata
Tope shark	GAG	Galeorhinus galeus
Turbot	TUR	Psetta maxima
Tusk	USK	Brosme brosme

Undulate ray	RJA	Raja undulata
White hake	HKW	Urophycis tenuis
White marlin	WHM	Tetrapturus albidus
White skate	RJA	Rostroraja alba
Whiting	WHG	Merlangius merlangus
Witch flounder	WIT	Glyptocephalus cynoglossus
Yellowtail flounder	YEL	Limanda ferruginea

# ANNEX IA U.K.

## Skagerrak, Kattegat, ICES zones I, II, III, IV, V, VI, VII, VIII, IX, X, XII and XIV, EU waters of CECAF, French Guyana waters

Species:	Sandeel Amn	nodytes spp.		Zone:	Norwegian waters of IV(SAN/04- N.)
Denmark		0	a		
United Kingd	om	0	a		
EU		0	a		
TAC		Not relevant			Analytical TAC. Article 3 of Regulation (EC) No 847/96 does not apply. Article 4 of Regulation (EC) No 847/96 does not apply.

Provisional quota in accordance with Article 1(2).

[F4SpeciesSandeelAmn	nodytidae	ZoneEU waters of IIIa, EU waters of IIa and IV <sup>a</sup> SAN/2A3A4.
Denmark	327 250 <sup>b</sup>	
United Kingdom	7 153°	
Germany	500 <sup>d</sup>	
Sweden	12 017e	

- Excluding waters within 6 miles of UK baselines at Shetland, Fair Isle and Foula.
- Of which no more than 311 289 tonnes may be fished in EU waters of IIa and IV. The remaining quantity may be fished b in EU waters of ICES zone IIIa only (SAN/\*03A.).
- Of which no more than 6 804 tonnes may be fished in EU waters of IIa and IV. The remaining quantity may be fished in EU waters of ICES zone IIIa only (SAN/\*03A.).
- Of which no more than 476 tonnes may be fished in EU waters of IIa and IV. The remaining quantity may be fished in EU waters of ICES zone IIIa only (SAN/\*03A.).
- Of which no more than 11 431 tonnes may be fished in EU waters of IIa and IV. The remaining quantity may be fished in EU waters of ICES zone IIIa only. (SAN/\*03A.).
- f Of which no more than 330 000 tonnes may be fished in EU waters of IIa and IV. The remaining quantity may be fished in EU waters of ICES zone IIIa only. (SAN/\*03A.).
- To be taken in ICES zone IV.]

EU	346 920 <sup>f</sup>	Analytical TAC.
Norway	27 500 <sup>g</sup>	Article 3 of Regulation (EC) No 847/96 does not apply.
Faeroes	2 500	Article 4 of Regulation (EC) No 847/96 does not apply.
TAC	376 920	Article 5(2) of Regulation (EC) No 847/96 applies.

- a Excluding waters within 6 miles of UK baselines at Shetland, Fair Isle and Foula.
- **b** Of which no more than 311 289 tonnes may be fished in EU waters of IIa and IV. The remaining quantity may be fished in EU waters of ICES zone IIIa only (SAN/\*03A.).
- c Of which no more than 6 804 tonnes may be fished in EU waters of IIa and IV. The remaining quantity may be fished in EU waters of ICES zone IIIa only (SAN/\*03A.).
- **d** Of which no more than 476 tonnes may be fished in EU waters of IIa and IV. The remaining quantity may be fished in EU waters of ICES zone IIIa only (SAN/\*03A.).
- e Of which no more than 11 431 tonnes may be fished in EU waters of IIa and IV. The remaining quantity may be fished in EU waters of ICES zone IIIa only. (SAN/\*03A.).
- ${f f}$  Of which no more than 330 000 tonnes may be fished in EU waters of IIa and IV. The remaining quantity may be fished in EU waters of ICES zone IIIa only. (SAN/\*03A.).
- g To be taken in ICES zone IV.]

Species:	Greater silve	r smelt <i>Argentii</i>	na silus	Zone:	EU and international waters of I and II(ARU/1/2.)
Germany		30			
France		10			
The Netherland	ds	24			
United Kingdo	m	48			
EU		112			
TAC		112			Precautionary TAC

Species:	Greater silve	er smelt <i>Argentina s</i>	silus	Zone:	EU waters of III and IV(ARU/3/4.)
Denmark		1 134			
Germany		11			
France	_	8			
Ireland		8			
The Netherlan	ıds	53			
Sweden	_	44			
United Kingdo	om	20			
EU		1 278			

TAC		1 278			Precautionary TAC
Species:	Greater silver smeltArgentina silus			Zone:	EU and international waters of V, VI and VII(ARU/567.)
Germany		389			
France		8			
Ireland		360			
The Netherland	ds	4 057			
United Kingdo	om	285			
EU		5 099			
TAC		5 099			Precautionary TAC
Species:	TuskBrosme brosme			Zone:	EU and international waters of I, II and XIV(USK/1214E
Germany		6	a		
France		6	a		
United Kingdo	om	6	a		
Others		3	a		
EU	-	21	a		
TAC	-	21			Analytical TAC
a Exclusively for	r by-catches. No direc	ted fisheries are p	permitted under this q	uota.	
Species:	TuskBrosme brosme		Zone:	EU waters of III(USK/03- C.)	
Denmark	<u>I</u>	12			,
Sweden 6		6			
Germany		6			
EU	-	24			
TAC	-	24			Analytical TAC

ANNEXI

Document Generated: 2024-06-28

Changes to legislation: There are outstanding changes not yet made to Council Regulation (EU) No 53/2010. Any changes that have already been made to the legislation appear in the content and are referenced with annotations. (See end of Document for details) View outstanding changes

Species:	Tusk <i>Brosme l</i>	brosme		Zone:	EU waters of IV(USK/04- C.)
Denmark		53			
Germany		16			
France		37			
Sweden		5			
United Kingdo	om	80			
Others		5	a		
EU		196			
TAC		196			Analytical TAC

a Exclusively for by-catches. No directed fisheries are permitted under this quota.

[F5Species:	Tusk <i>Brosn</i>	ne brosme	Zone:		EU and international waters of V, VI and VII(USK/567EI)
Germany		4			
Spain		14			
France		172			
Ireland		17			
United Kingdo	om	83			
Others		4	a		
EU		294			
Norway <sup>b</sup>	_	2 923	cd		
TAC		3 217			Analytical TAC

a Exclusively for by-catches. No directed fisheries are permitted under this quota.

d Including ling. The quotas for Norway are ling 6 140 tonnes, and tusk 2 923 tonnes and are interchangeable of up to 2 000 tonnes ad may only be fished with long-lines in Vb, VI and VII.]

[F5Species:	TuskBrosme brosme	Zone:	Norwegian waters of IV(USK/04- N.)
			N.)

**b** To be fished in EU waters of IIa, IV, Vb, VI and VII.

c Of which an incidental catch of other species of 25 % per ship, at any moment, is authorised in Vb, VI and VII. However, this percentage may be exceeded in the first 24 hours following the beginning of the fishing on a specific ground. The total incidental catch of other species in Vb, VI and VII shall not exceed 3 000 tonnes.

Belgium	0	
Denmark	165	
Germany	1	
France	0	
The Netherlands	0	
United Kingdom	4	
EU	170	
TAC	Not relevant	Analytical TAC Article 3 of Regulation (EC) No 847/96 does not apply. Article 4 of Regulation (EC) No 847/96 does not apply.

[F5Species:	Herring <sup>a</sup> Clupea hare	ngus	Zone:	IIIa(HER/03A.)
Denmark	14 010			
Germany	224			
Sweden	14 656			
EU	28 890			
Faroe Islands	450	b		
TAC	33 855			Analytical TAC Article 3 of Regulation (EC) No 847/96 does not apply. Article 4 of Regulation (EC) No 847/96 does not apply.

Landings of herring taken in fisheries using nets with mesh sizes equal to or larger than 32 mm.

To be taken in Skagerrak.]

ANNEX I

Document Generated: 2024-06-28

Changes to legislation: There are outstanding changes not yet made to Council Regulation (EU) No 53/2010. Any changes that have already been made to the legislation appear in the content and are referenced with annotations. (See end of Document for details) View outstanding changes

[F5Species: Herring		pea harengus		Zone:	EU and Norwegian waters of IV north of 53° 30'N(HER/4AB.)
Denmark		22 497			
Germany		14 147			
France		9 653			
The Netherlan	nds	21 581			
Sweden	_	1 672			
United Kingd	om	24 223			
EU	_	93 773			
Norway		47 647	b		
TAC		164 300			Analytical TAC Article 3 of Regulation (EC) No 847/96 does not apply. Article 4 of Regulation (EC) No 847/96 does not apply.

a Landings of herring taken in fisheries using nets with mesh sizes equal to or larger than 32 mm. Member States must inform the Commission of their landings of herring distinguishing between IVa and IVb.

#### SPECIAL CONDITION:

Within the limits of the abovementioned quotas, no more than the quantities given below may be taken in the following zone:

			Norweg *04N-)	ian waters southo	of 62°N (HER/
EU			50 000]		
[F5Species:	Herring Clup	ea harengus		Zone:	Norwegian waters south of 62°N(HER/04- N.)
Sweden		846	a		

a By-catches of cod, haddock, Pollack and whiting and saithe shall be counted against the quota for these species.]

**b** May be taken in EU waters. Catches taken within this quota are to be deducted from Norway's share of the TAC.

Changes to legislation: There are outstanding changes not yet made to Council Regulation (EU) No 53/2010. Any changes that have already been made to the legislation appear in the content and are referenced with annotations. (See end of Document for details) View outstanding changes

EU	846	
TAC	164 300	Analytical TAC Article 3 of Regulation (EC) No 847/96 does not apply. Article 4 of Regulation (EC) No 847/96 does not apply.

By-catches of cod, haddock, Pollack and whiting and saithe shall be counted against the quota for these species.]

[F5Species:	Herring <sup>a</sup> Clupea harengus	Zone:	By- catches in IIIa(HER/03A BC)
Denmark	6 424		
Germany	57		
Sweden	1 034		
EU	7 515		
TAC	7 515		Analytical TAC Article 3 of Regulation (EC) No 847/96 does not apply. Article 4 of Regulation (EC) No 847/96 does not apply.

Landings of herring taken in fisheries using nets with mesh sizes smaller than 32 mm.]

[F5Species:	Herring <sup>a</sup> Clupea harengus	Zone:	By-catches in IV, VIId and in EU waters of IIa(HER/2A47DX)
Belgium	67		
Denmark	13 008		
Germany	67		

Landings of herring taken in fisheries using nets with mesh sizes smaller than 32 mm.]

Changes to legislation: There are outstanding changes not yet made to Council Regulation (EU) No 53/2010. Any changes that have already been made to the legislation appear in the content and are referenced with annotations. (See end of Document for details) View outstanding changes

France	67		
The Netherlands	67		
Sweden	64		
United Kingdom	247		
EU	13 587		
TAC	13 587		Analytical TAC Article 3 of Regulation (EC) No 847/96 does not apply. Article 4 of Regulation (EC) No 847/96 does not apply.

Landings of herring taken in fisheries using nets with mesh sizes smaller than 32 mm.]

[F5Species:	es: Herring <sup>a</sup> Clupea harengus			Zone:	VIId; IVc <sup>b</sup> (HER/4CXB7D
Belgium		7 100	c		
Denmark		321	c		
Germany		202	c		
France		5 235	c		
The Netherlan	ıds	8 193	c		
United Kingdo	om	1 830	c		
EU		22 881			
TAC		164 300			Analytical TAC Article 3 of Regulation (EC) No 847/96 does not apply. Article 4 of Regulation (EC) No

Landings of herring taken in fisheries using nets with mesh sizes equal to or larger than 32 mm.

Except Blackwater stock: reference is to the herring stock in the maritime region of the Thames estuary within a zone delimited by a line running due south from Landguard Point (51° 56'N, 1° 19,1'E) to latitude 51° 33'N and hence due west to a point on the coast of the United Kingdom.

Up to 50 % of this quota may be taken in IVb. However, the use of this special condition must be notified in advance to the Commission (HER/\*04B.).]

Changes to legislation: There are outstanding changes not yet made to Council Regulation (EU) No 53/2010. Any changes that have already been made to the legislation appear in the content and are referenced with annotations. (See end of Document for details) View outstanding changes

					847/96 does not apply.
a Landings of h	erring taken in fisheri	es using nets with	mesh sizes equal to	o or larger than 32 mm.	Tr J.
b Except Blacky delimited by a	water stock: reference	is to the herring s	tock in the maritim	e region of the Thames ° 19,1'E) to latitude 51°	estuary within a zone 2 33'N and hence due
	this quota may be talon (HER/*04B.).]	ken in IVb. Howe	ver, the use of this s	pecial condition must b	e notified in advance to
[F5Species:	Herring <i>Clup</i>	ea harengus		Zone:	EU and international waters of Vb, VIb and VIaNa(HER/5B6A
Germany		2 656			
France		503			
Ireland		3 589			
The Netherlan	ds	2 656			
United Kingdom 14 356					
EU 23 760		23 760			
Faroe Islands	nds 660 b		b		
ГАС	24 420				Analytical TAC
	o the herring stock in 0'N, excluding the Cl		00'N and in that par	t of VIa which is situate	ed east of 07° 00'W and
This quota ma	y only be taken in VI	a north of 56° 30′	N.]		
Species:	Herring Clup	ea harengus		Zone:	VIIb, VIIc; VIaS <sup>a</sup> (HER/6AS7
reland		6 774			
The Netherlan	ds	677			
EU	_	7 451			
TAC 7 451				Analytical TAC	
Reference is to	o the herring stock in	VIa south of 56°	00' N and west of 0'	7° 00' W.	·
Species:	Herring <i>Clup</i>	Herring Clupea harengus		Zone:	VI Clyde <sup>a</sup> (HER/06A
United Kingdo	om	720			
EU	_	720			

Clyde stock: reference is to the herring stock in the maritime area situated to the north-east of a line drawn between the

Mull of Kintyre and Corsewall Point.

Changes to legislation: There are outstanding changes not yet made to Council Regulation (EU) No 53/2010. Any changes that have already been made to the legislation appear in the content and are referenced with annotations. (See end of Document for details) View outstanding changes

TAC	720		Precautionary TAC

Clyde stock: reference is to the herring stock in the maritime area situated to the north-east of a line drawn between the Mull of Kintyre and Corsewall Point.

Species:	Herring <i>C</i>	lupea harengus	Zone:	VIIa <sup>a</sup> (HER/07A/ MM)
Ireland		1 250		
United Kingo	dom	3 550		
EU		4 800		
TAC		4 800		Analytical TAC

- This zone is reduced by the area added to VIIg, VIIh, VIIj and VIIk bounded:

  - to the north by latitude 52° 30' N, to the south by latitude 52° 00' N, to the west by the coast of Ireland,

  - to the east by the coast of the United Kingdom.

Species:	Herring Clupea harengus		Zone:	VIIe and VIIf(HER/7EF.)
France		500		
United Kingdo	om	500		
EU		1 000		
TAC		1 000		Precautionary TAC

Species:	Herring Clupe	ea harengus	Zone:	VIIg <sup>a</sup> , VIIh <sup>a</sup> , VIIj <sup>a</sup> and VIIk <sup>a</sup> (HER/7G-K.)
Germany		113		
France		627		
Ireland		8 770		
The Netherland	ds	627		
United Kingdo	om	13		
EU	-	10 150		
TAC		10 150		Analytical TAC

- This zone is increased by the area bounded:

  to the north by latitude 52° 30' N,

  to the south by latitude 52° 00' N,

  - to the west by the coast of Ireland,
  - to the east by the coast of the United Kingdom.

Changes to legislation: There are outstanding changes not yet made to Council Regulation (EU) No 53/2010. Any changes that have already been made to the legislation appear in the content and are referenced with annotations. (See end of Document for details) View outstanding changes

[F6SpeciesAnchovyEngraulis encrasicolus		ZoneVIII(ANE/08.)	
Spain	6 300		
France	700		
EU	7 000		
TAC	7 000°		Analytical TAC

TAC applicable from 1 January to 30 June 2010.]

Species:	AnchovyEngraulis encrasicolus	Zone:	IX and X; EU waters of CECAF 34.1.1(ANE/9/3411)
Spain	3 826		
Portugal	4 174		
EU	8 000		
TAC	8 000		Analytical TAC

[F5Species:	CodGadus m	Cod <i>Gadus morhua</i>		Zone:	Skagerrak(COD/03AN.)
Belgium		12	ab		
Denmark	_	3 835	ab		
Germany		96	ab		
The Netherlan	ds	24	ab		
Sweden	_	671	ab		
EU	_	4 638			
TAC		4 793			Analytical TAC Article 3 of Regulation (EC) No 847/96 does not apply. Article 4 of Regulation (EC) No 847/96 does not apply.

The use of this quota is subject to the conditions set out in point 1 of the Appendix to this Annex.

In addition to this quota, Member States may allow vessels participating in initiatives regarding fully documented fisheries to make additional catches within an overall limit of an additional  $5\,\%$  of the quota allocated to that Member State, provided that:

the vessel makes use of closed circuit television cameras (CCTV), associated to a system of sensors, that record all fishing and processing activities on board the vessel,

all catches of cod with that vessel are counted against the quota, including those fish below the minimum landing size,

- the additional catches are limited to 30 % of the normal catch limit applicable to such a vessel or to an amount which is justified as being capable of ensuring that there will be no increase in the fishing mortality of the cod stock,
- where a Member State detects that a vessel participating in the initiative is not complying with the above conditions, the Member State shall withdraw the additional catches granted to that vessel and exclude it from any further participation in this initiative.]

Species:	CodGadus m	orhua		Zone:	Kattegat(COD/03AS.)
Denmark		234			
Germany		5			
Sweden		140			
EU		379			
TAC		379			Analytical TAC
[F5Species:	Cod Gadus m	orhua		Zone:	IV; EU waters of Ha; that part of IHa not covered by the Skagerrak and Kattegat(COD/2A3AX4)
Belgium		991	ab		
Denmark		5 696	ab		
Germany		3 612	ab		
France		1 225	ab		
The Netherlan	nds	3 219	ab		
Sweden		38	ab		
United Kingd	om	13 067	ab		
EU		27 848	a		
Norway		5 704	c		
TAC		33 552			Analytical TAC Article 3 of Regulation (EC) No 847/96 does not apply. Article 4 of Regulation (EC) No 847/96 does not apply.

Species:

CodGadus morhua

Changes to legislation: There are outstanding changes not yet made to Council Regulation (EU) No 53/2010. Any changes that have already been made to the legislation appear in the content and are referenced with annotations. (See end of Document for details) View outstanding changes

- **a** The use of this quota is subject to the conditions set out in point 1 of the Appendix to this Annex.
- b In addition to this quota, Member States may allow vessels participating in initiatives regarding fully documented fisheries to make additional catches within an overall limit of an additional 5 % of the quota allocated to that Member State, provided that:
  - the vessel makes use of closed circuit television cameras (CCTV), associated to a system of sensors, that record all fishing and processing activities on board the vessel,
  - all catches of cod with that vessel are counted against the quota, including those fish below the minimum landing size.
  - the additional catches are limited to 30 % of the normal catch limit applicable to such a vessel or to an amount which is justified as capable of ensuring that there will be no increase in the fishing mortality of the cod stock,
  - where a MemberState detects that a vessel participating in the initiative is not complying with the above conditions, the MemberState shall withdraw the additional catches granted to that vessel and exclude it from any further participation in this initiative.
- c May be taken in EU waters. Catches taken within this quota are to be deducted from Norway's share of the TAC.

#### SPECIAL CONDITION:

Within the limits of the abovementioned quotas, no more than the quantities given below may be taken in the following zone:

Norwegian waters of IV(COD/\*04N-)

Zone:

VIb; EU and international waters of Vb west of 12° 00' W and of XII and

XIV(COD/561214)

[F5Species:	CodGadus morhua		Zone:	Norwegian
[ Species				waters south of 62° N(COD/04- N.)
Sweden	382	a		
EU	382			
TAC	Not re	elevant		Analytical TAC Article 3 of Regulation (EC) No 847/96 does not apply. Article 4 of Regulation (EC) No 847/96 does not apply.

Belgium		0		
Germany		1		
France		13		
Ireland		18		
United Kingd	 om	48		
EU		80		
TAC 80			Precautionary TAC	
Species: CodGadus morhua		Zone:	VIa; EU and international waters of Vb east of 12° 00' W(COD/5B6A- C)	
Belgium		0		
Germany		4		
France		38		
Ireland		53		
United Kingd	om	145		
EU		240		
TAC		240		Analytical TAC
Species:	Cod <i>Gadus m</i>	orhua	Zone:	VIIa(COD/07A.
Belgium	'	9		
France		25		
Ireland		444		
The Netherlar	nds	2		
United Kingdom 194				
EU 674		674		
TAC		674		Analytical TAC
Species:	CodGadus m	orhua	Zone:	VIIb, VIIc, VIIe-k, VIII, IX and X; EU waters of

		CECAF 34.1.1(COD/7XAD34
Belgium	167	
France	2 735	
Ireland	825	
The Netherlands	1	
United Kingdom	295	
EU	4 023	
TAC	4 023	Analytical TAC

[F5Species:	Cod <i>Gadus n</i>	norhua	orhua		VIId(COD/07D.)
Belgium		84	ab	ab	
France	_	1 641	ab		
The Netherlan	nds	49	ab		
United Kingdo	om	181	ab		
EU		1 955			
TAC		1 955			Analytical TAC

- The use of this quota is subject to the conditions set out in point 2 of the Appendix to this Annex.
- In addition to this quota, Member States may allow vessels participating in initiatives regarding fully documented fisheries to make additional catches within an overall limit of an additional 5 % of the quota allocated to that Member State, provided that:
  - the vessel makes use of closed circuit television cameras (CCTV), associated to a system of sensors, that record all fishing and processing activities on board the vessel,
  - all catches of cod with that vessel are counted against the quota, including those fish below the minimum landing
  - the additional catches are limited to 30 % of the normal catch limit applicable to such a vessel or to an amount which is justified as being capable of ensuring that there will be no increase in the fishing mortality of the cod stock,
  - where a Member State detects that a vessel participating in the initiative is not complying with the above conditions, the Member State shall withdraw the additional catches granted to that vessel and exclude it from any further participation in this initiative.]

Species:	Porbeagle <i>La</i>	mna nasus	Zone:	EU waters of III, IV, V, VI, VII, VIII, IX, X and XII(POR/3-12)
Denmark		0		
France		0		
Germany		0		
Ireland		0		
Spain		0		

Cha	inges to legislation: There are outstanding changes not yet made to Council Regulation (EU)
No	53/2010. Any changes that have already been made to the legislation appear in the content
and	are referenced with annotations. (See end of Document for details) View outstanding changes

United Kingdom		0		
EU		0		
TAC		Not relevant		Precautionary TAC
Species:	Megrims Lepidorhombus spp.		Zone:	EU waters of IIa and IV(LEZ/2AC4 C)
Belgium		5		
Denmark		5		
Germany		5		
France		29		
The Netherla	ands	23		
United Kingo	dom	1 690		
EU		1 757		
TAC		1 757		Precautionary TAC
Species:	Megrims Lepidorhombus spp.		Zone:	VI; EU and
1		улиотношом з зррч	Zone.	international waters of Vb; international waters of XII and XIV(LEZ/561 214)
Spain		350	Zone.	international waters of Vb; international waters of XII and XIV(LEZ/561
			Zone.	international waters of Vb; international waters of XII and XIV(LEZ/561
Spain		350	Zone.	international waters of Vb; international waters of XII and XIV(LEZ/561
Spain France		350 1 364	Zone.	international waters of Vb; international waters of XII and XIV(LEZ/561
Spain France Ireland		350 1 364 399	Zone.	international waters of Vb; international waters of XII and XIV(LEZ/561
Spain France Ireland United Kinge		350 1 364 399 966	Zone.	international waters of Vb; international waters of XII and XIV(LEZ/561
Spain France Ireland United Kings EU TAC	dom	350 1 364 399 966 3 079 3 079		international waters of Vb; international waters of XII and XIV(LEZ/561 214)  Precautionary TAC
Spain France Ireland United Kings	dom	350 1 364 399 966 3 079	Zone:	international waters of Vb; international waters of XII and XIV(LEZ/561 214)  Precautionary
Spain France Ireland United Kinge EU TAC Species:	dom	350 1 364 399 966 3 079 3 079		international waters of Vb; international waters of XII and XIV(LEZ/561 214)  Precautionary TAC
Spain France Ireland United Kings EU TAC Species: Belgium	dom	350 1 364 399 966 3 079 3 079 3 079		international waters of Vb; international waters of XII and XIV(LEZ/561 214)  Precautionary TAC

United Kingo	dom	2 624			
EU		18 300			
TAC		18 300			Precautionary TAC
Species:	Megrims	Megrims Lepidorhombus spp.		Zone:	VIIIa, VIIIb, VIIId and VIIIe(LEZ/8ABDE.)
Spain		1 176			,
France		949			
EU		2 125			
TAC		2 125			Precautionary TAC
Species: MegrimsLepidorhombus spp.		p.	Zone:	VIIIc, IX and X; EU waters of CECAF 34.1.1(LEZ/8C3411)	
Spain		1 188			
France		59			
Portugal		40			
EU		1 287			
TAC		1 287			Analytical TAC
Species:		Dab and flounder Limanda limanda and Platichthys flesus		Zone:	EU waters of IIa and IV(D/ F/2AC4-C)
Belgium		513			
Denmark		1 927			
Germany		2 890			
France		200			
The Netherlands 11 654		11 654			
Sweden		6			
United Kingo	dom	1 620			
EU		18 810			
TAC		18 810			Precautionary TAC

Species:	Anglerfish <i>Lophiidae</i>			Zone:	EU waters of IIa and IV(ANF/2AC4 C)
Belgium		101	a		
Denmark	8	384	a		
Germany		132	a		
France	3	32	a		
The Netherlan	ds 3	303	a		
Sweden		10	a		
United Kingdo	om 9	9 233	a		
EU		11 345	a		
TAC	1	11 345			Precautionary TAC

a Of which up to 5 % may be fished in VI; EU and international waters of Vb; international waters of XII and XIV (ANF/\*561214)

[F5Species: Anglerfis		.ophiidae	Zone:	Norwegian waters of IV(ANF/04- N.)
Belgium		46		
Denmark		1 182		
Germany		19		
The Netherlan	nds	17		
United Kingd	om	276		
EU	_	1 540		
TAC		Not relevant		Analytical TAC Article 3 of Regulation (EC) No 847/96 does not apply. Article 4 of Regulation (EC) No 847/96 does not apply.

Species:	Anglerfish <i>Lophiidae</i>	Zone:	VI; EU and
•			international
			waters

					of Vb; international waters of XII and XIV(ANF/561214)
Belgium		200			
Germany		228			
Spain		214			
France		2 462			
Ireland		557			
The Netherland	ds	193			
United Kingdo	m	1 713			
EU		5 567			
TAC		5 567			Precautionary TAC
Species:	Anglerfish <i>La</i>	phiidae		Zone:	VII(ANF/07.)
Belgium		2 984	a		
Germany		333	a		
Spain		1 186	a		
France		19 149	a		
Ireland		2 447	a		
The Netherland	ds	386	a		
United Kingdo	m	5 807	a		
EU		32 292	a		
TAC		32 292	а		Analytical TAC
a Of which up to	5 % may be fished in	n VIIIa, VIIIb, VIIId	and VIIIe (ANF/*8A	BDE).	
Species:	Anglerfish <i>Lo</i>	phiidae		Zone:	VIIIa, VIIIb, VIIId and VIIIe(ANF/8ABDE
Spain		1 387			
France		7 721			
EU	-	9 108			
TAC		9 108			Analytical TAC

Species:	Anglerfish <i>Lophiidae</i>		Zone:	VIIIc, IX and X; EU waters of CECAF 34.1.1(ANF/8C3411	
Spain		1 247			
France		1			
Portugal		248			
EU		1 496			
TAC		1 496			Analytical TAC
[F5Species: HaddockMel		anogrammus d	aeglefinus	Zone:	IIIa, EU waters of IIIb, IIIc and IIId(HAD/3A/ BCD)
Belgium		9			
Denmark		1 551			
Germany		99			
The Netherlan	nds	2			
Sweden		183			
EU		1 844	a		
TAC		2 201			Analytical TAC Article 3 of Regulation (EC) No 847/96 does not apply. Article 4 of Regulation (EC) No 847/96 does not apply.
a Excluding an	estimate of 264 tonnes	of industrial by-cat	ches.]		
[F5Species:	Haddock <i>Mel</i>	Haddock <i>Melanogrammus aeglefinus</i>		Zone:	IV; EU waters of Ha(HAD/2AC4.)
Belgium		200			,
Denmark		1 376			

not apply.

Document Generated: 2024-06-28

EU

Changes to legislation: There are outstanding changes not yet made to Council Regulation (EU) No 53/2010. Any changes that have already been made to the legislation appear in the content and are referenced with annotations. (See end of Document for details) View outstanding changes

Germany	876		
France	1 526		
The Netherlands	150		
Sweden	139		
United Kingdom	22 698		
EU	26 965	а	
Norway	8 083		
TAC	35 794		Analytical TAC

a Excluding an estimate of 746 tonnes of industrial by-catches.

## SPECIAL CONDITION:

Within the limits of the abovementioned quotas, no more than the quantities given below may be taken in the following zone:

| Norwegian waters of IV(HAD/\*04N-)

20 613]

[F5Species:	HaddockMelanogrammus aeglefinus			Zone:	Norwegian waters south of 62°N(HAD/04 N.)
Sweden	,	707	a		
EU	_	707			
TAC		Not relevant			Analytical TAC Article 3 of Regulation (EC) No 847/96 does not apply. Article 4 of Regulation (EC) No 847/96 does

a By-catches of cod, pollack and whiting and saithe shall be counted against the quota for these species.]

Species:	HaddockMelanogrammus aeglefinus		Zone:	EU and international waters VIb, XII and XIV(HAD/6B1214)	
Belgium		11			

Germany		13			
France		551			
Ireland		393			
United King		4 029			
EU		4 997			
TAC		4 997			Analytical TAC
Species: HaddockMelanogrammus ae		aeglefinus	Zone:	EU and international waters of Vb and VIa(HAD/5BC	
Belgium		3			
Germany		4			
France		147			
Ireland		438			
United Kingdom		2 081			
EU		2 673			
TAC		2 673			Analytical TAC
Species:	HaddockMelanogrammus aeglefinus		Zone:	VIIb-k, VIII, IX and X; EU waters of CECAF 34.1.1(HAD/7X	
Belgium		129			
France		7 719			
Ireland		2 573			
United Kinge	dom	1 158			
EU		11 579			
TAC		11 579			Analytical TAC
Species:	HaddockMelanogrammus aeglefinus		aeglefinus	Zone:	VIIa(HAD/07A
Belgium		23			
France		103			

Changes to legislation: There are outstanding changes not yet made to Council Regulation (EU) No 53/2010. Any changes that have already been made to the legislation appear in the content and are referenced with annotations. (See end of Document for details) View outstanding changes

United Kingdom	681		
EU	1 424		
TAC	1 424		Precautionary TAC

[F5Species:	Whiting M	lerlangius mer	langus	Zone:	IIIa(WHG/03A.)
Denmark	,	232			
The Netherlan	nds	1			
Sweden		25			
EU		258	a		
TAC		1 050			Analytical TAC Article 3 of Regulation (EC) No 847/96 does not apply. Article 4 of Regulation (EC) No 847/96 does not apply.

a Excluding an estimate of 773 tonnes of industrial by-catch.]

[F2SpeciesWhitingMerlangius merlangus		ZoneIV; EU waters of Ha(WHG/2AC4.)
Belgium	240ª	Analytical TAC
Denmark	1 036ª	Article 3 of Regulation (EC) No 847/96 does not apply.
Germany	270ª	Article 4 of Regulation (EC) No 847/96 does not apply.
France	1 557ª	100 01//30 does not apply.
the Netherlands	599ª	
Sweden	2ª	
United Kingdom	7 490ª	

- **a** The use of this quota is subject to the conditions set out in point 3 of the Appendix to this Annex.
- **b** Excluding an estimate of 1 063 tonnes of industrial by-catches.
- c May be taken in EU waters. Catches taken within this quota are to be deducted from Norway's share of the TAC.

# Special condition:

Within the limits of the abovementioned quotas, no more than the quantities given below may be taken in the following zone:

	Norwegian waters of IV(WHG/*04N-)
EU	8 203

ANNEXI

Document Generated: 2024-06-28

Changes to legislation: There are outstanding changes not yet made to Council Regulation (EU) No 53/2010. Any changes that have already been made to the legislation appear in the content and are referenced with annotations. (See end of Document for details) View outstanding changes

EU	11 194 <sup>b</sup>
Norway	640°
TAC	12 897]

- **a** The use of this quota is subject to the conditions set out in point 3 of the Appendix to this Annex.
- **b** Excluding an estimate of 1 063 tonnes of industrial by-catches.
- c May be taken in EU waters. Catches taken within this quota are to be deducted from Norway's share of the TAC.

## Special condition:

Within the limits of the abovementioned quotas, no more than the quantities given below may be taken in the following zone:

	Norwegian waters of IV(WHG/*04N-)
EU	8 203

Species:	WhitingMer	langius merlang	rus	Zone:	VI; EU and international waters of Vb; international waters of XII and XIV(WHG/561 214)
Germany	1	3			
France		53			
Ireland		129			
United Kingdo	om	246			
EU	<del>-</del>	431			
TAC		431			Analytical TAC

Species:	Whiting Merl	angius merlang	gus	Zone:	VIIa(WHG/07A.)
Belgium		0			
France		5			
Ireland		91			
The Netherlan	ds	0			
United Kingdo	om	61			
EU	_	157			
TAC	_	157			Analytical TAC

Species:	Whiting Merlangius merlangus	Zone:	VIIb, VIIc,
_			VIId, VIIe,
			VIIf, VIIg,

			VIIh and VIIk(WHG/7X7A
Belgium	133		
France	8 180		
Ireland	4 565		
The Netherland	ls 66		
United Kingdon	m 1 463		
EU	14 407		
TAC	14 407		Analytical TAC
Species:	Whiting Merlangius merlang	zus Zone:	VIII(WHG/08.)
Spain	1 296		
France	1 944		
EU	3 240		
TAC	3 240		Precautionary TAC
Species:	Whiting Merlangius merlang	Zone:	IX and X; EU waters of CECAF 34.1.1(WHG/9/34)
Portugal	588		
EU	588		
TAC	588		Precautionary TAC
[F5Species:	Whiting and PollackMerlang merlangus and Pollachius po		Norwegian waters south of 62° N(W/P/04- N.)
Sweden	190	a	
EU	190		
TAC	Not relevant		Precautionary TAC
a By-catches of c	od, haddock and saithe shall be counted ag	gainst the quota for these species.]	
Species:	HakeMerluccius merluccius	Zone:	IIIa; EU waters

ANNEXI

Document Generated: 2024-06-28

Changes to legislation: There are outstanding changes not yet made to Council Regulation (EU) No 53/2010. Any changes that have already been made to the legislation appear in the content and are referenced with annotations. (See end of Document for details) View outstanding changes

			IIIc and IIId(HKE/3A/ BCD)
Denmark	1 531		
Sweden	130		
EU	1 661		
TAC	1 661	а	Analytical TAC

a Within an overall TAC of 55 105 tonnes for the northern stock of hake.

Species:	HakeMerluccius merluccius			Zone:	EU waters of IIa and IV(HKE/2AC4- C)
Belgium		28			
Denmark		1 119			
Germany		128			
France		248			
The Netherlan	ds	64			
United Kingdo	om	348			
EU		1 935			
TAC		1 935	a		Analytical TAC

a Within an overall TAC of 55 105 tonnes for the northern stock of hake.

Species:	Hake <i>Merlucc</i>	cius merlucc	ius	Zone:	VI and VII; EU and international waters of Vb; international waters of XII and XIV(HKE/571214)
Belgium	_	284	a		
Spain	_	9 109			
France	_	14 067	a		
Ireland		1 704			
The Netherlan	ds	183	a		

a Transfers of this quota may be effected to EU waters of IIa and IV. However, such transfers must be notified in advance to the Commission.

**b** Within an overall TAC of 55 105 tonnes for the northern stock of hake.

Changes to legislation: There are outstanding changes not yet made to Council Regulation (EU) No 53/2010. Any changes that have already been made to the legislation appear in the content and are referenced with annotations. (See end of Document for details) View outstanding changes

United Kingdom	5 553	a	
EU	30 900		
TAC	30 900	b	Analytical TAC

Transfers of this quota may be effected to EU waters of IIa and IV. However, such transfers must be notified in advance to the Commission.

#### SPECIAL CONDITION:

Within the limits of the abovementioned quotas, no more than the quantities given below may be taken in the following zones:

	VIIIa, VIIIb, VIIId and VIIIe(HKE/ *8ABDE)
Belgium	37
Spain	1 469
France	1 469
Ireland	184
The Netherlands	18
United Kingdom	827
EU	4 004

Species:	Hake <i>Mer</i>	HakeMerluccius merluccius			VIIIa, VIIIb, VIIId and VIIIe(HKE/8ABDE.)
Belgium	,	9	a		
Spain		6 341			
France		14 241			
The Netherla	ands	18	a		
EU		20 609			
TAC		20 609	b		Analytical TAC

Transfers of this quota may be effected to IV and EU waters of IIa. However, such transfers must be notified in advance to the Commission.

### SPECIAL CONDITION:

Within the limits of the abovementioned quotas, no more than the quantities given below may be taken in the following zones:

Within an overall TAC of 55 105 tonnes for the northern stock of hake.

Within an overall TAC of 55 105 tonnes for the northern stock of hake.

	VI and VII; EU and international waters of Vb; international waters of XII and XIV(HKE/*57-14)
Belgium	2
Spain	1 837
France	3 305
The Netherlands	6
EU	5 150

Species:	Hake <i>Merluco</i>	cius merluccius		Zone:	VIIIc, IX and X; EU waters of CECAF 34.1.1(HKE/8C3411)
Spain		5 952			
France		571			
Portugal		2 777			
EU		9 300			
TAC		9 300			Analytical TAC

[F5Species:	Blue whitii	ngMicromesistius poutassou	Zone:	Norwegian waters of II and IV(WHB/4AB- N.)
Denmark		1 900		
United Kingdo	om	100		
EU	_	2 000		
TAC		540 000		Analytical TAC Article 3 of Regulation (EC) No 847/96 does not apply. Article 4 of Regulation (EC) No 847/96 does not apply.]

[F5Species:	Blue whiting	Blue whiting Micromesistius pout as sou			EU and international waters of I, II, III, IV, V, VI, VII, VIIIa, VIIIb, VIIId, VIIIe, XII and XIV (WHB/1X14)
Denmark		10 128	ab		
Germany		3 938	ab		
Spain		8 586	ab		
France		7 048	ab		
Ireland		7 843	ab		
The Netherlan	ds	12 350	ab		
Portugal	_	798	ab		
Sweden	_	2 505	ab		
United Kingdo	om	13 141	ab		
EU	_	66 337	ab		
Norway	_	59 900	cd		
Faroe Islands		9 000	ef		
TAC		540 000			Analytical TAC

- a Of which up to 68 % may be fished in Norwegian Economic Zone or in the fishery zone around Jan Mayen (WHB/\*NZJM1).
- b May be fished in Faroese waters within the overall access quantity of 14 000 tonnes available to the EU (WHB/\*05B-F).
- c To be fished in EU waters of II, IVa, VIa north of 56° 30'N, VIb and VII west of 12°W. (WHB/\*8CX34). The catch in IVa shall be no more than 40 000 tonnes.
- **d** Of which up to 500 tonnes may consist of argentine (*Argentina* spp.).
- e Catches of blue whiting may include unavoidable catches of argentine (Argentina spp.).
- f To be fished in EU waters of II, IVa, V, VIa north of 56° 30'N, VIb and VII west of 12° W. The catch in IVa shall be no more than 2 250 tonnes.]

[F5Species:	Blue whiting Micromesistius pout assou	Zone:	VIIIc, IX
- 1			and X; EU
			waters of
			CECAF

- a Of which up to 68 % may be fished in Norwegian Exclusive Economic Zone or in the fishery zone around Jan Mayen (WHR/\*NZIM2)
- **b** May be fished in Faroese waters within the overall access quantity of 14 000 tonnes available to the EU (WHB/\*05B-F).]

ANNEXI

Document Generated: 2024-06-28

			34.1.1(WHB/8C3 411)
Spain	11 096		
Portugal	2 774		
EU	13 870	ab	
TAC	540 000		Analytical TAC

- a Of which up to 68 % may be fished in Norwegian Exclusive Economic Zone or in the fishery zone around Jan Mayen (WHB/\*NZJM2).
- b May be fished in Faroese waters within the overall access quantity of 14 000 tonnes available to the EU (WHB/\*05B-F).]

[F5Species:	Blue whiting	Micromesisti	us poutassou	Zone:	EU waters of II, IVa, V, VI north of 56° 30N and VII west of 12°W(WHB/24A567)
Norway	J	88 701	ab		
Faroe Islands	-	14 000	cd		
TAC		540 000			Analytical TAC Article 3 of Regulation (EC) No 847/96 does not apply. Article 4 of Regulation (EC) No 847/96 does not apply.

- a To be counted against Norway's catch limits established under the Coastal States arrangement.
- **b** The catch in IV shall be no more than 21 753 tonnes, i.e. 25 % of Norway's access level.
- $c \qquad \hbox{To be counted against the catch limits of the Faroe Islands established under the Coastal States arrangement.} \\$
- d May also be fished in VIb. The catch in IV shall be no more than 3 500 tonnes.]

Species:	Lemon sole and witch Microstomus kitt and Glyptocephalus cynoglossus			Zone:	EU waters of IIa and IV(L/ W/2AC4-C)
Belgium		353			
Denmark	_	973			
Germany	_	125			
France		266			

The Netherlands	810		
Sweden	11		
United Kingdom	3 983		
EU	6 521		
TAC	6 521		Precautionary TAC

[F5Species: Blue lingMo		lva dypterygia		Zone:	EU waters and international waters of VI, VII (BLI/67-)
Germany	_	18			
Estonia		3			
Spain		57			
France		1 309			
Ireland		5			
Lithuania		1			
Poland		1			
United Kingdo	om	333			
Others		5	a		
EU		1 732			
Norway		150	b		
Faroe Islands	_	150	c		
TAC		2 032			Analytical TAC

- **a** Exclusively for by-catches. No directed fisheries are permitted under this quota.
- **b** To be fished in EU waters of IIa, IV, Vb, VI and VII.
- c By-catches of roundnose grenadier and black scabbard fish to be counted against this quota. To be fished in EU waters of VIa north of 56° 30'N and VIb.]

Species:	Ling <i>Molva m</i>	Molva molva		Zone:	EU and international waters of I and II(LIN/1/2.)
Denmark		8			
Germany		8			

a Exclusively for by-catches. No directed fisheries are permitted under this quota.

United Kingd Others		8 4	a		
EU		38			
TAC		38			Analytical TAC
a Exclusively 1	For by-catches. No di	rected fisheries are	permitted under this	s quota.	1
Species:	Species: LingMolva molva			Zone:	IIIa; EU waters of IIIb, IIIc and IIId(LIN/03.)
Belgium		7	a		,
Denmark		51			
Germany		7	a		
Sweden		20			
United Kingd	United Kingdom		a		
EU		92			
TAC	TAC				Analytical TAC
a Quota may b	e fished in EU waters	s of IIIa, IIIb, IIIc a	and IIId only.		
Species:	pecies: LingMolva molva		Zone:	EU waters of IV(LIN/04.)	
Belgium		16			
Denmark		243			
Germany		150			
France		135			
The Netherlands		5			
Sweden		10			
United Kingdom		1 869			
EU		2 428			
TAC		2 428			Analytical TAC
Species:	LingMolva	molva		Zone:	EU and international

		waters of V(LIN/05.)
Belgium	10	
Denmark	6	
Germany	6	
France	6	
United Kingdom	6	
EU	34	
TAC	34	Analytical TAC

[F5Species:	S: LingMolva molva			Zone:	EU and international waters of VI, VII, VIII, IX, X, XII and XIV (LIN/6X14.)
Belgium		29			
Denmark		5			
Germany	_	107			
Spain		2 156			
France		2 299			
Ireland		576			
Portugal		5			
United Kingdo	om	2 646			
EU	_	7 824			
Norway		6 140	ab		
Faroe Islands	_	200	ad		
TAC		14 164			Analytical TAC

Of which an incidental catch of other species of 25 % per ship, at any moment, is authorised in Vb, VI and VII. However, this percentage may be exceeded in the first 24 hours following the beginning of the fishing on a specific ground. The total incidental catch of other species in VI and VII shall not exceed 3 000 tonnes.

Including tusk. The quotas for Norway are ling 6 140 tonnes and tusk 2 923 tonnes and are interchangeable of up to 2 000 tonnes and may only be fished with long-lines in zones Vb, VI and VII.

Including tusk. To be fished in VIb and VIa north of 56° 30'N.

d Of which an incidental catch of other species of 20 % per ship, at any moment, is authorised in VIa and VIb. However, this percentage may be exceeded in the first 24 hours following the beginning of the fishing on a specific ground. The total incidental catch of other species in VI shall not exceed 75 tonnes.]

[F5Species:	Ling <i>Molva n</i>	nolva		Zone:	Norwegian waters of IV(LIN/04- N.)
Belgium	1	6			
Denmark		747			
Germany		21			
France		8			
The Netherland	ds	1			
United Kingdo	m	67			
EU		850			
TAC					Analytical TAC]
Species:	Norway lobs	way lobster <i>Nephrops norvegicus</i>		Zone:	IIIa; EU waters of IIIb, IIIc and IIId(NEP/3A/ BCD)
Denmark 3 800					
Germany		11	a		
Sweden		1 359			
EU		5 170			
TAC		5 170			Precautionary TAC
a Quota may be	fished in EU waters	of IIIa, IIIb, IIIc and I	IId only.		
Species:	Norway lobs	ster <i>Nephrops no</i>	orvegicus	Zone:	EU waters of IIa and IV(NEP/2AC4 C)
Belgium	1	1 291			
Denmark	-	1 291			
Germany		19			
France		38			
The Netherland	The Netherlands 665				
United Kingdom		21 384			
EU		24 688			
TAC		24 688			Analytical TAC

[F5Species:	Norway lob	Norway lobster Nephrops norvegicus			Norwegian waters of IV(NEP/04- N.)
Denmark		1 135			
Germany		1			
UK	_	64			
EU		1 200			
TAC		Not relevant			Analytical TAC Article 3 of Regulation (EC) No 847/96 does not apply. Article 4 of Regulation (EC) No 847/96 does not apply.
Species: Norway lobsterNephrops norvegio		vegicus	Zone:	VI; EU and international waters of Vb(NEP/5BC	
Spain		33			
France		130			
Ireland		217			
United Kingd	om	15 677			
EU		16 057			
TAC		16 057			Analytical TAC
Species:	Norway lob	ster <i>Nephrops nor</i>	vegicus	Zone:	VII(NEP/07.)
Spain	-	1 346			
France		5 455			
Ireland		8 273			
United Kingd	om	7 358			
EU		22 432			
TAC		22 432			Analytical TAC

Species:	Norway lobsterNephrops i	orway lobster <i>Nephrops norvegicus</i>		VIIIa, VIIIb, VIIId and VIIIe(NEP/8ABDI
Spain	234			
France	3 665			
EU	3 899			
TAC	3 899			Analytical TAC
Species:	Norway lobster <i>Nephrops</i> i	norvegicus	Zone:	VIIIc(NEP/08C.)
Spain	97			
France	4			
EU	101			
TAC	101			Analytical TAC
Species:	Norway lobsterNephrops i	norvegicus	Zone:	IX and X; EU waters of CECAF 34.1.1(NEP/9/3411
Spain	84			
Portugal	253			
EU	337			
TAC	337			Analytical TAC
[F5Species:	Northern prawnPandalus	borealis	Zone:	IIIa(PRA/03A.)
Denmark	3 401			
Sweden	1 832			
EU	5 233			
TAC	9 800			Analytical TAC Article 3 of Regulation (EC) No 847/96 does not apply. Article 4 of Regulation (EC) No 847/96 does not apply.]

Analytical

TAC Article 3 of Regulation (EC) No 847/96 does not apply. Article 4 of Regulation (EC) No 847/96 does not apply.

TAC

Document Generated: 2024-06-28

Changes to legislation: There are outstanding changes not yet made to Council Regulation (EU) No 53/2010. Any changes that have already been made to the legislation appear in the content and are referenced with annotations. (See end of Document for details) View outstanding changes

Species:	Northern p	rawn <i>Pandali</i>	us borealis	Zone:	EU waters of IIa and IV(PRA/2AC4 C)
Denmark	3 145				
The Netherlan	nds	29			
Sweden		127			
United Kingd	om	932			
EU	_	4 233			
TAC	4 233			Analytical TAC	
[F5Species:	Northern p	ern prawn <i>Pandalus borealis</i>		Zone:	Norwegian waters south of 62° N(PRA/04- N.)
Denmark	ı	420			
Sweden		138	a		
EU		558			

	D +1 C 11 11 1	1 122 1 24 1 111	
a	By-catches of cod, haddock, polla	k, whiting and saithe shall be counted a	gainst the quotas for these species.

Not relevant

Species:	'Penaeus' shrimps <i>Penaeus</i> spp			Zone:	French Guyana waters(PEN/ FGU.)
France		4 108	a		
EU		4 108	a		
TAC		4 108	a		Precautionary TAC

Fishing for shrimps Penaeus subtilis and Penaeus brasiliensis is prohibited in waters less than 30 meters deep.

[F5Species:	Plaice Pleuron	ectes platessa	Zone:	Skagerrak(PLE/03A)
Belgium		56		
Denmark		7 280		
Germany		37		
The Netherlar	nds	1 400		
Sweden		390		
EU		9 163		
TAC		9 350		Analytical TAC Article 3 of Regulation (EC) No 847/96 does not apply. Article 4 of Regulation (EC) No 847/96 does not apply.]
[F5Species:	Plaice <i>Pleuron</i>		Zone:	Kattegat(PLE/03AS.)
		2 039	Zone:	Kattegat(PLE/03AS.)
Denmark			Zone:	Kattegat(PLE/03AS.)
Denmark Germany		2 039	Zone:	Kattegat(PLE/03AS.)
I <sup>F5</sup> Species: Denmark Germany Sweden EU		2 039	Zone:	Kattegat(PLE/03AS.)
Denmark Germany Sweden		2 039 23 229	Zone:	Analytical TAC Article 3 of Regulation (EC) No 847/96 does not apply. Article 4 of Regulation (EC) No 847/96 does not apply. Article 4 of Regulation (EC) No 847/96 does not apply.]

	Norwegian waters of IV(PLE/*04N-)
EU	24 439

Changes to legislation: There are outstanding changes not yet made to Council Regulation (EU) No 53/2010. Any changes that have already been made to the legislation appear in the content and are referenced with annotations. (See end of Document for details) View outstanding changes

		IIIa not covered by the Skagerrak and the Kattegat(PLE/2A3AX4)
Belgium	3 671	Analytical TAC
Denmark	11 931	Article 3 of Regulation (EC) No 847/96 does not apply.
Germany	3 442	Article 4 of Regulation (EC)
France	688	No 847/96 does not apply.
the Netherlands	22 946	
United Kingdom	16 979	
EU	59 657	
Norway	4 168	
TAC	63 825]	
G : 1 Pro:		I.

### Special condition:

Within the limits of the abovementioned quotas, no more than the quantities given below may be taken in the following zone:

	Norwegian waters of IV(PLE/*04N-)
EU	24 439

Species:	Plaice <i>Pleuron</i>	PlaicePleuronectes platessa		Zone:	VI; EU and international waters of Vb; international waters of XII and XIV(PLE/561214)
France		10			
Ireland	_	280			
United Kingdo	om	417			
EU		707			
TAC		707			Precautionary TAC

Species:	Plaice <i>Pleuronectes platessa</i>	Zone:	VIIa(PLE/07A.
Belgium	42		
France	18		
Ireland	1 063		
The Netherland	ds 13		
United Kingdo	m 491		
EU	1 627		

TAC		1 627		Analytical TAC
Species:	Plaice <i>Pleuron</i>	Plaice <i>Pleuronectes platessa</i>		VIIb and VIIc(PLE/7BC.)
France		16		
Ireland		64		
EU		80		
TAC		80		Analytical TAC
Species:	ecies: PlaicePleuronectes platessa		Zone:	VIId and VIIe(PLE/7DE.)
Belgium		699		
France		2 332		
United King	dom	1 243		
EU		4 274		
TAC		4 274		Analytical TAC
Species:	PlaicePleuronectes platessa		Zone:	VIIf and VIIg(PLE/7FG.)
Belgium		67		
France		120		
Ireland		201		
United King	dom	63		
EU		451		
TAC		451		Analytical TAC
Species:	Plaice Pleuron	PlaicePleuronectes platessa		VIIh, VIIj and VIIk(PLE/7HJK.
Belgium		7		
France		14		
Ireland		156		
The Netherlands		27		
United Kingdom		14		
EU		218		

TAC		218		Analytical TAC	
Species:	Plaice <i>Pleur</i> d	Plaice <i>Pleuronectes platessa</i>		VIII, IX and X; EU waters of CECAF 34.1.1(PLE/8/34	11)
Spain		67			
France		269			
Portugal		67			
EU		403			
TAC		403		Precautionary TAC	
Species: PollackPo		achius pollachius	Zone:	VI; EU and international waters of Vb; international waters of XII and XIV(POL/56121	1214)
Spain		6			
France		194			
Ireland		57			
United King	dom	148			
EU		405			
TAC		405		Precautionary TAC	
Species:	Pollack <i>Poll</i>	achius pollachius	Zone:	VII(POL/07.)	
Belgium		428		, ,	
Spain		26			
France		9 864			
Ireland		1 051			
United Kingdom		2 401			
EU		13 770			
TAC		13 770		Precautionary TAC	

Species:	Pollack <i>Pollachiu</i>	s pollachius	Zone:	VIIIa, VIIIb, VIIId and VIIIe(POL/8ABD
Spain		7		
France	1 2	55		
EU	1 5	12		
TAC		12		Precautionary TAC
Species:	Pollack <i>Pollachiu</i>	s pollachius	Zone:	VIIIc(POL/08C.)
Spain	212			
France	24			
EU	236	5		
TAC		6		Precautionary TAC
Species:	ecies: PollackPollachius pollachius		Zone:	IX and X; EU waters of CECAF 34.1.1(POL/9/341
Spain	278	3		
Portugal				
EU		3		
TAC		3		Precautionary TAC
[F5Species:	Saithe <i>Pollachius virens</i>		Zone:	IIIa and IV; EU waters of IIa, IIIb, IIIc, and IIId(POK/2A34.)
Belgium				,
Denmark		57		
Germany		002		
France		891		
The Netherlands		)		
Sweden		)		
United Kingdom		35		

a May only be taken in EU waters of IV and in IIIa. Catches taken within this quota are to be deducted from Norway's share of the TAC.]

EU		50 431			
Norway	_	56 613	a		
TAC  a May only be t	aken in EU waters of	107 044	es taken within t	this quota are to be dedu	Analytical TAC Article 3 of Regulation (EC) No 847/96 does not apply. Article 4 of Regulation (EC) No 847/96 does not apply.
of the TAC.]					
[F5Species:	Saithe Pollace	ithe <i>Pollachius virens</i>			VI; EU and international waters of Vb, XII and XIV(POK/561 214)
Germany		660			
France		6 556			
Ireland		447			
United Kingdo	om	3 443			
EU		11 106			
TAC		11 106			Analytical TAC]
[F5Species:	SaithePollace	ePollachius virens		Zone:	Norwegian waters south of 62°N(POK/04- N.)
Sweden	J	880	a		
EU	880				
TAC	Not relevant				Analytical TAC
a By-catches of	cod, haddock, pollaci	and whiting shall be	counted agains	t the quota for these spe	cies.]
Species:	: Saithe Pollachius virens			Zone:	VII, VIII, IX and X;

ANNEXI

Document Generated: 2024-06-28

					EU waters of CECAF 34.1.1(POK/7/34
Belgium	_	6			
France		1 428			
Ireland		1 525			
United Kingdo	om	452			
EU	_	3 411			
TAC		3 411			Precautionary TAC
Species:	Turbot and k		xima and	Zone:	EU waters of IIa and IV(T/ B/2AC4-C)
Belgium	_	347			
Denmark		742			
Germany		189			
France		89			
The Netherlan	ds	2 633			
Sweden		5			
United Kingdo	om	732			
EU		4 737			
TAC		4 737			Precautionary TAC
Species:	Skates and r	Skates and rays <i>Rajidae</i>		Zone:	EU waters of Ha and IV(SRX/2AC4- C)
Belgium	<del>.</del>	235	abc		
Denmark	_	9	abc		
Germany	_	12	abc		
France		37	abc		

a Catches of cuckoo ray (*Leucoraja naevus*) (RJN/2AC4-C), thornback ray (*Raja clavata*) (RJC/2AC4-C), blonde ray (*Raja brachyura*) (RJH/2AC4-C), spotted ray (*Raja montagui*) (RJM/2AC4-C) and starry ray (*Amblyraja radiata*) (RJR/2AC4-C) shall be reported separately.

**b** By-catch quota. These species shall not comprise more than 25 % by live weight of the catch retained on board. This condition applies only to vessels over 15 metres' length overall.

c Does not apply to common skate (*Dipturus batis*). Catches of this species may not be retained on board and shall be promptly released unharmed to the extent practicable. Fishers shall be encouraged to develop and use techniques and equipment to facilitate the rapid and safe release of the species.

The Netherlands	201	abc	
United Kingdom	903	abc	
EU	1 397	ac	
TAC	1 397	c	Analytical TAC

- a Catches of cuckoo ray (*Leucoraja naevus*) (RJN/2AC4-C), thornback ray (*Raja clavata*) (RJC/2AC4-C), blonde ray (*Raja brachyura*) (RJH/2AC4-C), spotted ray (*Raja montagui*) (RJM/2AC4-C) and starry ray (*Amblyraja radiata*) (RJR/2AC4-C) shall be reported separately.
- **b** By-catch quota. These species shall not comprise more than 25 % by live weight of the catch retained on board. This condition applies only to vessels over 15 metres' length overall.
- c Does not apply to common skate (*Dipturus batis*). Catches of this species may not be retained on board and shall be promptly released unharmed to the extent practicable. Fishers shall be encouraged to develop and use techniques and equipment to facilitate the rapid and safe release of the species.

Species:	Skates and raysRajidae			Zone:	EU waters of IIIa(SRX/03- C.)
Denmark		45	ab		
Sweden		13	ab		
EU		58	ab		
TAC		58	b		Analytical TAC

- a Catches of cuckoo ray (*Leucoraja naevus*) (RJN/03-C.), thornback ray (*Raja clavata*) (RJC/03-C.), blonde ray (*Raja brachyura*) (RJH/03-C.), spotted ray (*Raja montagui*) (RJM/03-C.) and starry ray (*Amblyraja radiata*) (RJR/03-C.) shall be reported separately.
- **b** Does not apply to common skate (*Dipturus batis*). Catches of this species may not be retained on board and shall be promptly released unharmed to the extent practicable. Fishers shall be encouraged to develop and use techniques and equipment to facilitate the rapid and safe release of the species.

Species:	Skates and ra	ays <i>Rajidae</i>		Zone:	EU waters of VIa, VIb, VIIa- c and VIIe- k(SRX/67AKXD)
Belgium		1 209	abc		
Estonia		7	abc		
France		5 425	abc		

- a Catches of cuckoo ray (*Leucoraja naevus*) (RJN/67AKXD), thornback ray (*Raja clavata*) (RJC/67AKXD), blonde ray (*Raja brachyura*) (RJH/67AKXD), spotted ray (*Raja montagui*) (RJM/67AKXD), small-eyed ray (*Raja microocellata*) (RJE/67AKXD), sandy ray (*Leucoraja circularis*) (RJI/67AKXD) and shagreen ray (*Leucoraja fullonica*) (RJF/67AKXD) shall be reported separately.
- b Does not apply to undulate ray (Raja undulata), common skate (Dipturus batis), Norwegian skate (Raja (Dipturus) nidarosiensis) and white skate (Rostroraja alba). Catches of these species may not be retained on board and shall be promptly released unharmed to the extent practicable. Fishers shall be encouraged to develop and use techniques and equipment to facilitate the rapid and safe release of the species.
- c Of which up to 5 % may be fished in EU waters of VIId (SRX/\*07D.).

ANNEX I Document Generated: 2024-06-28

Germany	16	abc	
Ireland	1 747	abc	
Lithuania	28		
Netherlands	5	abc	
Portugal	30	abc	
Spain	1 460	abc	
United Kingdom	3 460	abc	
EU	13 387	abc	
TAC	13 387	b	Analytical TAC

- a Catches of cuckoo ray (*Leucoraja naevus*) (RJN/67AKXD), thornback ray (*Raja clavata*) (RJC/67AKXD), blonde ray (*Raja brachyura*) (RJH/67AKXD), spotted ray (*Raja montagui*) (RJM/67AKXD), small-eyed ray (*Raja microocellata*) (RJE/67AKXD), sandy ray (*Leucoraja circularis*) (RJI/67AKXD) and shagreen ray (*Leucoraja fullonica*) (RJF/67AKXD) shall be reported separately.
- b Does not apply to undulate ray (Raja undulata), common skate (Dipturus batis), Norwegian skate (Raja (Dipturus) nidarosiensis) and white skate (Rostroraja alba). Catches of these species may not be retained on board and shall be promptly released unharmed to the extent practicable. Fishers shall be encouraged to develop and use techniques and equipment to facilitate the rapid and safe release of the species.
- c Of which up to 5 % may be fished in EU waters of VIId (SRX/\*07D.).

Species:	Skates and	rays <i>Rajidae</i>	?	Zone:	EU waters of VIId(SRX/07D)
Belgium		80	abc		
France		670	abc		
The Netherla	nds	4	abc		
United Kingo	dom	133	abc		
EU		887	abc		
TAC		887	b		Analytical TAC

- a Catches of cuckoo ray (*Leucoraja naevus*) (RJN/07D.), thornback ray (*Raja clavata*) (RJC/07D.), blonde ray (*Raja brachyura*) (RJH/07D.), spotted ray (*Raja montagui*) (RJM/07D.) and starry ray (*Amblyraja radiata*) (RJR/07D.) shall be reported separately.
- **b** Does not apply to common skate (*Dipturus batis*) and undulate ray (*Raja undulata*). Catches of these species may not be retained on board and shall be promptly released unharmed to the extent practicable. Fishers shall be encouraged to develop and use techniques and equipment to facilitate the rapid and safe release of the species.
- c Of which up to 5 % may be fished in EU waters of VIa, VIb, VIIa-c and VIIe-k (SRX/\*67AKD).

Species:	Skates and ra	ites and rays <i>Rajidae</i>			EU waters of VIII and IX(SRX/89- C.)
Belgium		11	ab		
France	-	2 070	ab		
Portugal	-	1 678	ab		
Spain	_	1 688	ab		
United Kingdo	om	12	ab		
EU	_	5 459	ab		
TAC		5 459	b		Analytical TAC

Catches of cuckoo ray (Leucoraja naevus) (RJN/89-C.), thornback ray (Raja clavata) (RJC/89-C.) shall be reported

Does not apply to undulate ray (Raja undulata), common skate (Dipturus batis) and white skate (Rostroraja alba). Catches of these species may not be retained on board and shall be promptly released unharmed to the extent practicable. Fishers shall be encouraged to develop and use techniques and equipment to facilitate the rapid and safe release of the species.

[F5Species:	Greenland l	Halibut <i>Reinhar</i> ides	dtius	Zone:	EU waters of IIa and IV; EU and international waters of Vb and VI(GHL/2A- C46)
Denmark		3			
Germany		5			
Estonia		3			
Spain		3			
France		49			
Ireland		3			
Lithuania		3			
Poland		3			
United Kingdo	om	189			
EU		262	a		
TAC		612			Analytical TAC

Of which 350 tonnes are allocated to Norway and are to be taken in the EU waters of IIa and VI. In VI this quantity may only be fished with long-lines.]

Changes to legislation: There are outstanding changes not yet made to Council Regulation (EU) No 53/2010. Any changes that have already been made to the legislation appear in the content and are referenced with annotations. (See end of Document for details) View outstanding changes

[F2SpeciesMackerelSco	omber scombrus	ZoneIIIa and IV; EU waters of IIa, IIIb, IIIc and IIId(MAC/2A34.)
Belgium	475	Analytical TAC
Denmark	12 529ª	Article 3 of Regulation (EC) No 847/96 does not apply.
Germany	495	Article 4 of Regulation (EC)
France	1 496	No 847/96 does not apply.
the Netherlands	1 507	
Sweden	4 485 <sup>bc</sup>	
United Kingdom	1 395	
EU	22 382 <sup>bd</sup>	
Norway	103 374°	
TAC	Not relevant]	

- In accordance with the Council and Commission Statement made at the meeting of the Council of Fisheries Ministers on 14 and 15 December 2009 concerning the fisheries in Norwegian waters, an amount of 7 352 tonnes, corresponding to the unutilised quota for 2009 in Norwegian waters of IV for this species, may be fished in addition to this quota in the EU waters of this TAC area.
- **b** Including 242 tonnes to be taken in Norwegian waters south of 62°N(MAC/\*04N-).
- c When fishing in Norwegian waters, by-catches of cod, haddock, Pollack and whiting and saithe shall be counted against the quotas for this species.
- d May also be taken in Norwegian waters of IVa.
- e To be deducted from Norway's share of the TAC (access quota). This amount includes the Norwegian share in the North Sea TAC of the amount of 39 054 tonnes. This quota may be fished in IVa only, except for 3 000 tonnes that may be fished in IIIa.

### Special condition:

Within the limits of the abovementioned quotas, no more than the quantities given below may be taken in the following zones:

	IIIa(MAC/ *03A.)	IIIa and IVbc(MAC/ *3A4BC)	IVb(MAC/ *04B.)	IVc(MAC/ *04C.)	VI; international waters of IIa from 1 January to 31 March 2010 and in December 2010(MAC/ *2A6.)
Denmark		4 130			5 360
France		490			
the Netherlands		490			
Sweden			390	10	1 697
United Kingdom		490			
Norway	3 000				

[F5Species:	MackerelS	comber scombrus	S	Zone:	VI, VII, VIIIa, VIIIb, VIIId and VIIIe; EU and international waters of Vb; international waters of IIa, XII and XIV(MAC/2CX14-)
Germany		18 793			
Spain		20			
Estonia	_	156			
France		12 530			
Ireland		62 641			
Latvia		115			
Lithuania		115			
The Netherlan	nds	27 405			
Poland		1 323			
United Kingd	om	172 268			
EU		295 366			
Norway		11 626	a		
Faroe Islands		4 536	b		
TAC		Not relevant			Analytical TAC Article 3 of Regulation (EC) No 847/96 does not apply. Article 4 of Regulation (EC) No 847/96 does not apply.

a May be fished in IIa, VIa north of 56° 30'N, IVa, VIId, VIIe, VIIf and VIIh.

b May be fished in VIa north of 56° 30'N, VIIe, VIIf and VIIh. May also be fished in EU waters of IVa north of 59°N from 1 January to 15 February and from 1September to 31 December.

Changes to legislation: There are outstanding changes not yet made to Council Regulation (EU) No 53/2010. Any changes that have already been made to the legislation appear in the content and are referenced with annotations. (See end of Document for details) View outstanding changes

#### SPECIAL CONDITION:

Within the limits of the abovementioned quotas, no more than the quantities given below may be taken in the following zone specified and only during the periods 1 January to 15 February and 1 September to 31 December.

-	IVa(MAC/*04A-C)	Norwegian waters of IVa(MAC/*04N-)
Germany	7 561	5 183
France	5 041	3 456
Ireland	25 204	17 278
The Netherlands	11 027	7 559
United Kingdom	69 313	47 516
EU	118 146	80 992]

[F5Species:	MackerelScomber scombrus			Zone:	VIIIc, IX and X; EU waters of CECAF 34.1.1(MAC/8C3 411)
Spain	2	27 919	a		
France	1	185	a		
Portugal	4	5 771	a		
EU	3	33 875			
TAC		Not relevant			Analytical TAC Article 3 of Regulation (EC) No 847/96 does not apply. Article 4 of Regulation (EC) No 847/96 does not apply.

a Quantities subject to exchanges with other Member States may be taken in VIIIa, VIIIb and VIIId (MAC/\*8ABD.). However, the quantities provided by Spain, Portugal or France for exchange purposes and to be taken in VIIIa, VIIIb and VIIId shall not exceed 25 % of the quotas of the donor MemberState.

## SPECIAL CONDITION:

Within the limits of the abovementioned quotas, no more than the quantities given below may be taken in the following zone:

	VIIIb(MAC/*08B.)
Spain	2 345

France		16				
Portugal			484]	484]		
Species:	Common sol	Common sole <i>Solea solea</i>		Zone:	IIIa; EU waters of IIIb, IIIc and IIId(SOL/3A/ BCD)	
Denmark		588				
Germany		34	a			
The Netherla	nds	56	a			
Sweden		22				
EU		700				
TAC		700	b		Analytical TAC	
a Quota may b	e fished in EU waters	of IIIa, IIIb, IIIc a	and IIId only.			
<b>b</b> Of which no	more than 620 tonnes	may be fished in	IIIa.			
[F5Species:	Common soleSolea solea		ı	Zone:	EU waters of II and IV(SOL/24.)	
Belgium		1 171				
Denmark		535				
Germany		937				
France		234				
The Netherla	nds	10 571				
United Kingo	lom	602				
EU		14 050				
Norway		50	a			
TAC		14 100			Analytical TAC	
a May be fishe	ed only in EU waters of	TIV.]	1			
Species:	Common sol	eSolea solea	1	Zone:	VI; EU and international waters of Vb; international waters of XII and XIV(SOL/5612	

Ireland		49		
United Kingd	om	12		
EU		61		
TAC		61		Precautionary TAC
Species:	Common sole	eSolea solea	Zone:	VIIa(SOL/07A.)
Belgium		186		
France		2		
Ireland		73		
The Netherlan	nds	58		
United Kingd	om	83		
EU		402		
TAC		402		Analytical TAC
Species: Common soleSole		eSolea solea	Zone:	VIIb and VIIc(SOL/7BC.
France		10		VIIC(SOL/IBC.)
Ireland		35		
EU		45		
TAC		45		Precautionary TAC
Species:	Common sol	eSolea solea	Zone:	VIId(SOL/07D.)
Belgium		1 136		.,
France		2 272		
United Kingd	om	811		
EU		4 219		
TAC		4 219		Analytical TAC
Species:	Common sol	eSolea solea	Zone:	VIIe(SOL/07E.)
Belgium		22		
France		233		
United Kingd	om	363		
EU		618		
TAC		618		Analytical TAC

Species:	Common sol	Common sole <i>Solea solea</i>		Zone:	VIIf and VIIg(SOL/7FG.)
Belgium		621			
France		62			
Ireland		31			
United King	dom	279			
EU		993			
TAC		993			Analytical TAC
Species: Common sole		eSolea solea		Zone:	VIIh, VIIj, and VIIk(SOL/7HJK.)
Belgium		41			
France		83			
Ireland		225			
The Netherlands		66			
United Kingdom		83			
EU		498			
TAC		498			Precautionary TAC
Species: Common sole Solea solea			Zone:	VIIIa and VIIIb(SOL/8AB.)	
Belgium		60			
Spain		11			
France		4 426			
The Netherla	ands	332			
EU		4 829			
TAC		4 829			Analytical TAC
Species: SoleSoleidae			Zone:	VIIIc, VIIId, VIIIe, IX and X; EU waters of CECAF 34.1.1(SOX/8CDE34	
Spain		412			
Portugal		682			
		<del></del>			<del></del>

ANNEXI

Document Generated: 2024-06-28

EU		1 094			
TAC		1 094			Precautionary TAC
[F5Species:	SpratSpratt	tus sprattus		Zone:	IIIa(SPR/03A.
Denmark		34 843			
Germany		73			
Sweden		13 184			
EU		48 100			
TAC		52 000			Precautionary TAC]
[F5Species:	SpratSprat	tus sprattus		Zone:	EU waters of Ha and IV(SPR/2AC4- C)
Belgium		1 730			
Denmark		136 883			
Germany	_	1 730			
France		1 730			
The Netherlan	ıds	1 730			
Sweden		1 330	a		
United Kingdo	om	5 707			
EU		150 840			
Norway	_	10 000	b		
Faroe Islands		9 160	cd		
TAC		170 000	c		Analytical TAC Article 3 of Regulation (EC) No 847/96 does not apply. Article 4 of Regulation

a Including sandeel.

**b** May only be fished in EU waters of IV.

c May be fished in IV and VIa north of 56° 30′N. Any by-catch of blue whiting shall be counted against the blue whiting quota established for VIa, VIb and VII.

d 1 832 tonnes can be caught as herring in fisheries using nets with mesh sizes less than 32 mm. If the quota of 1 832 tonnes of herring is exhausted then all fisheries using nets with mesh sizes less than 32 mm is prohibited.

e Preliminary TAC. The final TAC will be established in the light of new scientific advice during the first half of 2010.]

				(EC) No 847/96 does not apply.
--	--	--	--	--------------------------------

- a Including sandeel.
- **b** May only be fished in EU waters of IV.
- c May be fished in IV and VIa north of 56° 30'N. Any by-catch of blue whiting shall be counted against the blue whiting quota established for VIa, VIb and VII.
- **d** 1 832 tonnes can be caught as herring in fisheries using nets with mesh sizes less than 32 mm. If the quota of 1 832 tonnes of herring is exhausted then all fisheries using nets with mesh sizes less than 32 mm is prohibited.
- e Preliminary TAC. The final TAC will be established in the light of new scientific advice during the first half of 2010.]

Species: SpratSpratt		attus sprattus	Zone:	VIId and VIIe(SPR/7DE.)
Belgium		28		
Denmark		1 798		
Germany		28		
France		387		
The Netherla	ands	387		
United Kingo	dom	2 904		
EU		5 532		
TAC		5 532		Precautionary TAC

Species:	Spurdog/dog	fish <i>Squalus acc</i>	anthias	Zone:	EU waters of IIIa(DGS/03A- C.)
Denmark		0	a		
Sweden		0	a		
EU	-	0	a		
TAC		0	a		Analytical TAC

a By-catches are permitted up to 10 % of the 2009 quotas established in AnnexIa to Regulation (EC) No 43/2009 under the following conditions:

<sup>—</sup> a maximum landing size of 100 cm (total length) is respected, and

<sup>—</sup> he by-catches comprise less than 10 % of the total weight of marine organisms on board the fishing vessel. Catches not complying with these conditions or exceeding these quantities shall be promptly released unharmed to the extent practicable.

Species:	ecies: Spurdog/dogfish.Squalus acanthias			Zone:	EU waters of IIa and IV(DGS/2AC4 C)
Belgium		0	а		
Denmark		0	a		
Germany	_	0	a		
France		0	a		
The Netherlan	ıds	0	a		
Sweden		0	a		
United Kingdo	om	0	a		
EU		0	a		
TAC		0	а		Analytical TAC

- a By-catches are permitted up to 10 % of the 2009 quotas established in AnnexIa to Regulation (EC) No 43/2009 under the following conditions:
  - catches taken with longlines of tope shark (Galeorhinus galeus), kitefin shark (Dalatias licha), bird beak dogfish (Deania calcea), leafscale gulper shark (Centrophorus squamosus), greater lanternshark (Etmopterus princeps), smooth lanternshark (Etmopterus pusillus), Portuguese dogfish (Centroscymnus coelolepis) and spurdog (Squalus acanthias) are included,
  - a maximum landing size of 100 cm (total length) is respected, and
  - the by-catches comprise less than 10 % of the total weight of marine organisms on board the fishing vessel. Catches not complying with these conditions or exceeding these quantities shall be promptly released unharmed to the extent practicable.

Species:	cies: Spurdog/dogfish.Squalus acanthias		Zone:	EU and international waters of I, V, VI, VII, VIII, XII and XIV(DGS/15X14)	
Belgium		0	a		
Germany		0	a		
Spain		0	a		
France		0	a		
Ireland		0	a		

- a By-catches are permitted up to 10 % of the 2009 quotas established in AnnexIa to Regulation (EC) No 43/2009 under the following conditions:
  - catches taken with longlines of tope shark (Galeorhinus galeus), kitefin shark (Dalatias licha), bird beak dogfish (Deania calcea), leafscale gulper shark (Centrophorus squamosus), greater lanternshark (Etmopterus princeps), smooth lanternshark (Etmopterus pusillus), Portuguese dogfish (Centroscymnus coelolepis) and spurdog (Squalus acanthias) are included,
  - a maximum landing size of 100 cm (total length) shall be respected, and
  - the by-catches comprise less than 10 % of the total weight of marine organisms on board the fishing vessel. Catches not complying with these conditions or exceeding these quantities shall be promptly released unharmed to the extent practicable.

The Netherlands	0	a	
Portugal	0	a	
United Kingdom	0	a	
EU	0	a	
TAC	0	a	Analytical TAC

- a By-catches are permitted up to 10 % of the 2009 quotas established in AnnexIa to Regulation (EC) No 43/2009 under the following conditions:
  - catches taken with longlines of tope shark (Galeorhinus galeus), kitefin shark (Dalatias licha), bird beak dogfish (Deania calcea), leafscale gulper shark (Centrophorus squamosus), greater lanternshark (Etmopterus princeps), smooth lanternshark (Etmopterus pusillus), Portuguese dogfish (Centroscymnus coelolepis) and spurdog (Squalus acanthias) are included,
  - a maximum landing size of 100 cm (total length) shall be respected, and
  - the by-catches comprise less than 10 % of the total weight of marine organisms on board the fishing vessel. Catches not complying with these conditions or exceeding these quantities shall be promptly released unharmed to the extent practicable.

[F5Species:	Horse mack	erel <i>Trachuri</i>	erel <i>Trachurus</i> spp.		EU waters of IVb, IVc and VIId(JAX/4BC7D)
Belgium		48			
Denmark	_	20 875			
Germany		1 843	a		
Spain		388			
France		1 732	a		
Ireland		1 313			
The Netherlan	nds	12 568	a		
Portugal		44			
Sweden		75			
United Kingd	om	4 968	a		
EU		43 854			
Norway		3 600	b		
TAC	_	47 454			Analytical TAC

a Up to 5 % of this quota fished in division VIId may be accounted for as fished under the quota concerning the zone: EU waters of IIa, IVa; VI, VIIa-c, VIIe-k, VIIIa, b, d and e; EU and international waters of Vb; international waters of XII and XIV. However, the use of this special condition must be notified in advance to the Commission (JAX/\*2A-14).

**b** May only be fished in EU waters of IV.]

ANNEX I
Document Generated: 2024-06-28

Changes to legislation: There are outstanding changes not yet made to Council Regulation (EU) No 53/2010. Any changes that have already been made to the legislation appear in the content and are referenced with annotations. (See end of Document for details) View outstanding changes

[F5Species:	Horse mack	erel <i>Trachuru</i>	s spp.	Zone:	EU waters of IIa, IVa; VI, VIIa- c, VIIe-k, VIIIa, b, d, e; EU and international waters of Vb; international waters of XII and XIV (JAX/2A-14)
Denmark		15 691	a		
Germany		12 243	ab		
Spain		16 699			
France		6 301	ab		
Ireland		40 775	a		
The Netherlan	ıds	49 123	ab		
Portugal	_	1 609			
Sweden		675	а		
United Kingdo	om	14 765	ab		
EU		157 881			
Faroe Islands		2 000	c		
TAC		159 881			Analytical TAC

a Up to 5 % of this quota fished in EU waters of divisions IIa or IVa before June 30 may be accounted for as fished under the quota concerning the zone of EU waters of IVb, IVc and VIId. However, the use of this special condition must be notified in advance to the Commission (JAX/\*4BC7D).

c May be fished in IVa, VIa north of 56° 30'N, VIIe, VIIf and VIIh.]

Species:	Horse mackerel Trachurus spp.			Zone:	VIIIc(JAX/08c.)	
Spain		22 676	ab			
France		393	a			
Portugal		2 241	ab			

a Of which, notwithstanding Article 19 of Regulation (EC) No 850/98, no more than 5 % may consist of horse mackerel between 12 and 14 cm. For the purposes of the control of this quantity, the conversion factor to be applied to the weight of the landings shall be 1,20.

**b** Up to 5 % of this quota may be fished in division VIId. However, the use of this special condition must be notified in advance to the Commission (JAX/\*07D.).

**b** Up to 5 % of this quota may be fished in zone IX. However, the use of this special condition must be notified in advance to the Commission (JAX/\*09).

EU	25 310		
TAC	25 310		Analytical TAC

- a Of which, notwithstanding Article 19 of Regulation (EC) No 850/98, no more than 5 % may consist of horse mackerel between 12 and 14 cm. For the purposes of the control of this quantity, the conversion factor to be applied to the weight of the landings shall be 1,20.
- **b** Up to 5 % of this quota may be fished in zone IX. However, the use of this special condition must be notified in advance to the Commission (JAX/\*09).

Species:	Horse mackerel Trachurus spp.			Zone:	IX(JAX/09.)
Spain		8 057	ab		
Portugal		23 085	ab		
EU		31 142			
TAC		31 142			Analytical TAC

- a Of which, notwithstanding Article 19 of Regulation (EC) No 850/98, no more than 5 % may consist of horse mackerel between 12 and 14 cm. For the purposes of the control of this quantity, the conversion factor to be applied to the weight of the landings shall be 1,20.
- **b** Up to 5 % of this quota may be fished in zone VIIIc. However, the use of this special condition must be notified in advance to the Commission (JAX/\*08C).

Species:	Horse macke	rel <i>Trachurus</i>	spp.	Zone:	X; EU waters of CECAF <sup>a</sup> (JAX/ X34PRT)
Portugal		3 072	b		
EU	_	3 072			
TAC		3 072			Precautionary TAC

- a Waters adjacent to the Azores.
- b Of which, notwithstanding Article 19 of Regulation (EC) No 850/98, no more than 5 % may consist of horse mackerel between 12 and 14 cm. For the purposes of the control of this quantity, the conversion factor to be applied to the weight of the landings shall be 1,20.

Species:	Horse macke	rel <i>Trachurus</i> spp.		Zone:	EU waters of CECAF <sup>a</sup> (JAX/341PRT)
Portugal		1 229	b		
EU		1 229			
TAC		1 229			Precautionary TAC

- a Waters adjacent to Madeira.
- **b** Of which, notwithstanding Article 19 of Regulation (EC) No 850/98, no more than 5 % may consist of horse mackerel between 12 and 14 cm. For the purposes of the control of this quantity, the conversion factor to be applied to the weight of the landings shall be 1,20.

TAC

Changes to legislation: There are outstanding changes not yet made to Council Regulation (EU) No 53/2010. Any changes that have already been made to the legislation appear in the content and are referenced with annotations. (See end of Document for details) View outstanding changes

Species:	Horse mack	erel <i>Trachurus</i> s	spp.	Zone:	EU waters of CECAF*(JAX/341SPN
Spain		1 229			
EU	_	1 229			
TAC		1 229			Precautionary TAC
a Waters adjace	ent to the Canary Islan	ds.			
[F5Species:	Norway pou	tTrisopterus esi	narki	Zone:	IIIa; EU waters of IIa and IV(NOP/2A3A4.)
Denmark		74 931			
Germany		14	а		
The Netherlar	nds	55	a		
EU		75 000			
Norway	_	6 000	b		
TAC		81 000			Analytical TAC Article 3 of Regulation (EC) No 847/96 does not apply. Article 4 of Regulation (EC) No 847/96 does not apply.
	e fished in EU waters of ay be fished only in IV				
z imo quota in	a, or named only in iv		50 Ti.j		
[F5Species:	Norway pou	Norway pout Trisopterus esmarki		Zone:	Norwegian waters of IV(NOP/04- N.)
Denmark		950	a		
United Kingd	om	50	a		
EU	_	1 000	a		
TAC		Not relevant			Analytical

Including inextricably mixed horse mackerel.]

		Article 3 of Regulation
		(EC) No
		847/96 does
		not apply.
		Article 4 of
		Regulation
		(EC) No
		847/96 does
		not apply.
Including inextricably n	ixed horse mackerel.]	,

[F5Species:	Industrial fish			Zone:	Norwegian waters of IV(I/F/04- N.)
Sweden		800	ab		
EU	_	800			
TAC		Not relevant			Precautionary TAC Article 3 of Regulation (EC) No 847/96 does not apply. Article 4 of Regulation (EC) No 847/96 does not apply.

- a By-catches of cod, haddock, pollack and whiting and saithe to be counted against the quotas for these species.
- **b** Of which no more than 400 tonnes of horse mackerel.]

[F5Species:	Combined qu	iota		Zone:	EU waters of Vb, VI and VII(R/ G/5B67-C)
EU		Not relevant			
Norway		140	a		
TAC		Not relevant			Precautionary TAC Article 3 of Regulation (EC) No 847/96 does not apply.

a Taken with long-lines only, including grenadiers, rat tails, *Mora mora* and greater fork beard.]

b

c

ANNEX I

Document Generated: 2024-06-28

Changes to legislation: There are outstanding changes not yet made to Council Regulation (EU) No 53/2010. Any changes that have already been made to the legislation appear in the content and are referenced with annotations. (See end of Document for details) View outstanding changes

					Article 4 of Regulation (EC) No 847/96 does not apply.
a Taken with lon	g-lines only, includir	ng grenadiers, rat tails	, Mora mora and gre	eater fork beard.]	
[F5Species:	Other specie	s		Zone:	Norwegian waters of IV(OTH/04- N.)
Belgium	,	27			
Denmark		2 500			
Germany		282			
France	-	116			
The Netherland	ds	200			
Sweden		Not relevant	a		
United Kingdo	m	1 875			
EU	-	5 000	b		
TAC  a Quota allocate	d by Norway to Swet	Not relevant	at a traditional level		Precautionary TAC Article 3 of Regulation (EC) No 847/96 does not apply. Article 4 of Regulation (EC) No 847/96 does not apply.
		mentioned, exceptions			as appropriate.]
[F5Species:	Other specie	s		Zone:	EU waters of IIa, IV and VIa north of 56° 30'N(OTH/2A46A
EU	I	Not relevant			
Norway		2 720	ab		
a Limited to IIa	and IV.				

Including fisheries not specifically mentioned, exceptions may be introduced after consultations as appropriate.

Limited to by-catches of whitefish in IV and VIa north of 56° 30'N.]

ANNEX I

Document Generated: 2024-06-28

Faroe Islands	150	c	
TAC	Not relevant		

- Limited to IIa and IV.
- b Including fisheries not specifically mentioned, exceptions may be introduced after consultations as appropriate.
- c Limited to by-catches of whitefish in IV and VIa north of 56° 30'N.]

Zone:

Species:

Norway

ANNEXI

Document Generated: 2024-06-28

Greenland

Changes to legislation: There are outstanding changes not yet made to Council Regulation (EU) No 53/2010. Any changes that have already been made to the legislation appear in the content and are referenced with annotations. (See end of Document for details) View outstanding changes

# [F5ANNEX IB U.K.

## NORTH-EAST ATLANTIC AND GREENLAND

## ICES zones I, II, V, XII, XIV and Greenland waters of NAFO 0 and 1

Snow crab Chionoecetes spp.

Species.	Show crabe.	попосесие зрр	•	Zone.	waters of NAFO 0 and 1(PCR/ N01GRN)
Ireland		62			
Spain		437			
EU		500			
TAC		Not relevant			
Species:	ecies: HerringClupea I			Zone:	EU and international waters of I and II(HER/1/2.)
Belgium		34	a		
Denmark		33 079	a		
Germany		5 793	a		
Spain		109	a		
France	_	1 427	a		
Ireland	_	8 563	a		
The Netherlan	ds	11 838	a		
Poland	_	1 674	a		
Portugal	_	109	a		
Finland		512	a		
Sweden	_	12 257	a		
United Kingdo	om	21 148	a		
EU		96 543	a		

a When reporting catches to the European Commission the quantities fished in each of the following areas shall also be reported: NEAFC Regulatory Area, EU waters, Faroese waters, Norwegian waters, the fishery zone around Jan Mayen, the fishery protection zone around Svalbard.

86 889

b Catches taken against this quota are to be deducted from Norway's share of the TAC (access quota). This quota may be fished in EU waters north of 62°N.

Changes to legislation: There are outstanding changes not yet made to Council Regulation (EU) No 53/2010. Any changes that have already been made to the legislation appear in the content and are referenced with annotations. (See end of Document for details) View outstanding changes

TAC	1 483 000	Analytical TAC
-----	-----------	-------------------

- a When reporting catches to the European Commission the quantities fished in each of the following areas shall also be reported: NEAFC Regulatory Area, EU waters, Faroese waters, Norwegian waters, the fishery zone around Jan Mayen, the fishery protection zone around Svalbard.
- b Catches taken against this quota are to be deducted from Norway's share of the TAC (access quota). This quota may be fished in EU waters north of 62°N.

### SPECIAL CONDITION:

Within the limits of the abovementioned quotas, no more than the quantities given below may be taken in the following zone:

	Norwegian waters north of 62°N and the fishery zone around Jan Mayen (HER/*2AJMN)			
Belgium	30	a		
Denmark	29 771	a		
Germany	5 214	a		
Spain	98	а		
France	1 284	а		
Ireland	7 707	а		
The Netherlands	10 654	a		
Poland	1 507	a		
Portugal	98	а		
Finland	461	а		
Sweden	11 032	а		
United Kingdom	19 033	а		

a When the sum of the catches of all Member States has reached 86 889 tonnes no further catches shall be permitted.

[F2SpeciesCodGadus morhua		ZoneNorwegian waters of I and II(COD/1N2AB.)
Germany	2 486	Analytical TAC
Greece	308	Article 3 of Regulation (EU) No 847/96 does not apply.
Spain	2 773	Article 4 of Regulation (EU)
Ireland	308	No 847/96 does not apply.
France	2 281	
Portugal	2 773	
United Kingdom	9 642	
EU	20 571	
TAC	Not relevant]	

[F2SpeciesCodGadus ma	orhua	ZoneGreenland waters of NAFO 0 and 1; Greenland waters of V and XIV(COD/N01514)
Germany	1 636 <sup>ab</sup>	Analytical TAC
United Kingdom	364 <sup>ab</sup>	Article 3 of Regulation (EC) No 847/96 does not apply.
EU 2 500 <sup>abc</sup> TAC Not relevant		Article 4 of Regulation (EC) No 847/96 does not apply.
		100 017750 does not uppry.

- a To be fished south of 62°N in East Greenland.
- b Vessels shall have a scientific observer on board.
- c Of which 500 tonnes are allocated to Norway. May only be fished south of 62°N in XIV and Va and south of 61°N in NAFO 1.]

Species:	Cod <i>Gadus m</i>	orhua		Zone:	I and IIb(COD/1/2B.
Germany		3 928			
Spain		10 155			
France		1 676			
Poland	_	1 838			
Portugal		2 144			
United Kingdo	om	2 515			
All Member S	tates	100	a		
EU	_	22 356	b		
TAC		593 000			Analytical TAC Article 3 of Regulation (EC) No 847/96 does not apply. Article 4 of Regulation (EC) No 847/96 does not apply.

a Except Germany, Spain, France, Poland, Portugal and the United Kingdom.

b The allocation of the share of the cod stock available to the Community in the zone Spitsbergen and BearIsland is entirely without prejudice to the rights and obligations deriving from the 1920 Treaty of Paris.

Species:	Cod and haddock Gadus morhua and	Zone:	Faroese
	Melanogrammus aeglefinus		waters
			of Vb(C/
			H/05B-F.)

Allocated to Iceland. To be fished until 30 April 2010.]

Document Generated: 2024-06-28

[F7SpeciesCapelinMallotus villosus					nland waters of V(CAP/514GRN)
TAC		0			
EU	_	0			
Species:	Capelin <i>Mallo</i>			Zone:	IIb(CAP/02B.)
a Of which 75 t	connes to be fished with	n long-lines, are alloc	ated to Norway.		
		Not relevant	. 1. 37		
EU	_	75	a		
	Atlantic halibut Hippoglossus hippoglossus		Zone.	waters of NAFO 0 and 1(HAL/ N01GRN)	
Species:				Zone:	Greenland
	connes to be fished only	y with long-lines, are	allocated to Norwa	у.	
a To be fished be counted again		demersal long-liners	s targeting Atlantic	halibut. Catches of a	associated species to be
TAC	_	Not relevant			
EU	_	1 075	b		
Portugal	Portugal 1 000		a		711 (1111111111111111111111111111111111
Species:	Atlantic halil hippoglossus	Atlantic halibut Hippoglossus hippoglossus		Zone:	Greenland waters of V and XIV(HAL/514G
TAC		Trot Televant			TAC Article 3 of Regulation (EC) No 847/96 does not apply. Article 4 of Regulation (EC) No 847/96 does not apply.
	_	Not relevant			Analytical
EU					
United Kingdo		430			
Germany France		10			

not apply. Article 4 of Regulation (EC) No

Document Generated: 2024-06-28

EU	11 53	50°		
TAC	Not	relevant		
a Allocated to	celand. To be fished until 30 A	pril 2010.]		
Species:	Haddock <i>Melanogr</i>	rammus aeglefinus	Zone:	Norwegian waters of I and II(HAD/1N2AB.)
Germany	439			
France	264			
United Kingd	om 1 34	7		
EU	2 05	)		
TAC	Not	relevant		Analytical TAC Article 3 of Regulation (EC) No 847/96 does not apply. Article 4 of Regulation (EC) No 847/96 does not apply.
Species:	Blue whiting Micro	mesistius poutassou	Zone:	Faroese waters(WHB/2A4A)
Denmark	1 18	8		
Germany	81			
France	130			
The Netherlan	nds 113			
United Kingd	om 1 18	3		
EU	2 70	)		
TAC	540	000 a		Analytical TAC Article 3 of Regulation (EC) No 847/96 does

TAC agreed by the EU, Faroe Islands, Norway and Iceland.

					847/96 does not apply.
a TAC agreed	by the EU, Faroe Islan	nds, Norway and Icela	nd.		
Species:	Ling and Bl and <i>Molva d</i>	ue ling <i>Molva m</i> ypterygia	olva	Zone:	Faroese waters of Vb(B/ L/05B-F.)
Germany		791			
France		1 755			
United Kingdom		154			
EU		2 700	a		
TAC		Not relevant			Analytical TAC Article 3 of Regulation (EC) No 847/96 does not apply. Article 4 of Regulation (EC) No 847/96 does not apply.
a By-catch of	maximum of 952 tonn	es of roundnose grena	dier and black s	cabbard fish to be count	ed against this quota.

Species:	Northern prawn <i>Pandalus b</i>	prawn <i>Pandalus borealis</i>		Greenland waters of V and XIV(PRA/514GRN)
Denmark	1 282			
France	1 282			
EU	7 000	a		
TAC	Not relevant			Analytical TAC Article 3 of Regulation (EC) No 847/96 does not apply. Article 4 of Regulation (EC) No 847/96 does not apply.

Of which 3 100 tonnes are allocated to Norway and 1 335 tonnes to the Faroe Islands.

Species:	Northern pr	n prawn <i>Pandalus borealis</i>		one:	Greenland waters of NAFO 0 and 1(PRA/ N01GRN)
Denmark		2 000			,
France		2 000			
EU		4 000			
TAC		Not relevant			Analytical TAC Article 3 of Regulation (EC) No 847/96 does not apply. Article 4 of Regulation (EC) No 847/96 does not apply.
Species:	Species: Saithe Pollachius virens		Zo	one:	Norwegian waters of I and II(POK/1N2AB.
Germany		2 400			
France		386			
United King	dom	214			
EU		3 000			
TAC		Not relevant			Analytical TAC Article 3 of Regulation (EC) No 847/96 does not apply. Article 4 of Regulation (EC) No 847/96 does not apply.
Species:	SaithePollac	hius virens	Zo	one:	International waters of I and II(POK/1/2INT)
EU		0			

TAC		Not relevant			
Species:	Saithe Pola	lachius virens		Zone:	Faroese waters of Vb(POK/05B- F.)
Belgium		49			
Germany		301			
France		1 463			
The Netherla	ands	49			
United King	dom	563			
EU		2 425			
TAC		Not relevant			Analytical TAC Article 3 of Regulation (EC) No 847/96 does not apply. Article 4 of Regulation (EC) No 847/96 does not apply.
Species:	Greenland hippogloss	and halibut <i>Reinhardtius</i> lossoides		Zone:	Norwegian waters of I and II(GHL/1N2A
Germany		25	a		
United King	dom	25	a		
EU	-	50	a		
TAC		Not relevant			Analytical TAC Article 3 of Regulation (EC) No 847/96 does not apply. Article 4 of

Species:	Greenland has hippoglossoid	land halibut <i>Reinhardtius</i> lossoides		Zone:	International waters of I and II(GHL/1/2INT)
EU		0			
TAC		Not relevant			
Species:	Greenland ha	nd halibut <i>Reinhardtius</i> ossoides		Zone:	Greenland waters of V and XIV(GHL/514GR
Germany	,	6 271			
United King	dom	330			
EU		7 500	a		
TAC		Not relevant			Analytical TAC Article 3 of Regulation (EC) No 847/96 does not apply. Article 4 of Regulation (EC) No 847/96 does not apply.
a Of which 82	24 tonnes are allocated to	Norway and 75 tonr	nes are allocated	to the Faroe Islands.	
Species:	es: Greenland halibut <i>Reinhardtius</i> hippoglossoides		Zone:	Greenland waters of NAFO 0 and 1(GHL/ N01GRN)	
Germany		1 850			
EU		2 800	a		
TAC		Not relevant			Analytical TAC Article 3 of Regulation (EC) No 847/96 does not apply.

Of which 800 tonnes are allocated to Norway and 150 tonnes are allocated to the Faroe Islands. To be fished in NAFO 1 only.

May be fished in EU waters of IVa (MAC/\*04A.).

Document Generated: 2024-06-28

					(EC) No 847/96 does not apply.
a Of which 80 only.	) tonnes are allocated to Nor	way and 150 tor	nnes are allocated to	the Faroe Islands.	To be fished in NAFO 1
Species:	Mackerel Scombe	MackerelScomber scombrus		Zone:	Norwegian waters of IIa(MAC/02A- N.)
Denmark	11	626	a		
EU	11	626	a		
TAC		ot relevant			Analytical TAC Article 3 of Regulation (EC) No 847/96 does not apply. Article 4 of Regulation (EC) No 847/96 does not apply.
a May also be	fished in IVa and in internati	onal waters of II	la (MAC/*04A2A).		
Species:	MackerelScombe	er scombrus		Zone:	Faroese waters of Vb(MAC/05B- F.)
Denmark	3 7	765	a		
EU	3 7	765	a		

Species:	Redfish.Seb	Redfish <i>Sebastes</i> spp.		Zone:	EU and international waters of V; international waters of XII and XIV(RED/51214.)
Estonia		210			
Germany		4 266			
Spain		749			
France		398			
Ireland		1			
Latvia		76			
The Netherla	ands	2			
Poland		384			
Portugal		896			
United King	dom	10			
EU		6 992	a		
TAC		46 000			Analytical TAC Article 3 of Regulation (EC) No 847/96 does not apply. Article 4 of Regulation (EC) No 847/96 does not apply.

a No more than 70 % of the quota may be taken within the area bounded by the following coordinates and no more than 15 % of the quota may be taken within that area during the period from 1 April to 10 May. (RED/\*5X14.).

Point No	Latitude N	Longitude W
1	64° 45	28° 30
2	62° 50	25° 45
3	61° 55	26° 45
4	61° 00	26° 30
5	59° 00	30° 00
6	59° 00	34° 00
7	61° 30	34° 00
8	62° 50	36° 00
9	64° 45	28° 30

Changes to legislation: There are outstanding changes not yet made to Council Regulation (EU) No 53/2010. Any changes that have already been made to the legislation appear in the content and are referenced with annotations. (See end of Document for details) View outstanding changes

Species:	Redfish.Sebas	RedfishSebastes spp.			Norwegian waters of I and II(RED/1N2AB.)
Germany		766	a		
Spain		95	a		
France		84	a		
Portugal		405	a		
United King	dom	150	a		
EU		1 500	a		
TAC		Not relevant			Analytical TAC Article 3 of Regulation (EC) No 847/96 does not apply. Article 4 of Regulation (EC) No 847/96 does not apply.

a Only as by-catch.

Species:	RedfishSebastes spp.		Zone:	International waters of I and II(RED/1/2INT
EU	Not relevant	ab		
TAC	8 600			Analytical TAC Article 3 of Regulation (EC) No 847/96 does not apply. Article 4 of Regulation (EC) No 847/96 does not apply.

a The fishery will only take place within the period from 15 August to 30 November 2010. The fishery will be closed when the TAC is fully utilised by NEAFC Contracting Parties. The Commission shall inform Member States of the date on which the Secretariat of NEAFC has notified NEAFC Contracting Parties that the TAC has been fully utilised. From this date Member States shall prohibit directed fishery for redfish by vessels flying their flag.

b Vessels shall limit their by-catches of redfish in other fisheries to a maximum of 1 % of the total catch retained on board.

Species:	Redfish <i>Sebas</i>	stes spp.		Zone:	Greenland waters of V and XIV(RED/514GRN)
Germany		6 041	a		
France		30	a		
United Kingd	lom	42	a		
EU		8 000	abc		
TAC		Not relevant			Analytical TAC Article 3 of Regulation (EC) No 847/96 does not apply. Article 4 of Regulation (EC) No 847/96 does not apply.

- **a** May only be fished by pelagic trawl. May be fished east or west. The quota may be taken in the NEAFC Regulatory Area on the condition that Greenlandic reporting conditions are fulfilled (RED/\*51214).
- **b** Of which 1 500 tonnes are allocated to Norway and 385 tonnes are allocated to the Faroe Islands.
- c No more than 70 % of the quota may be taken within the area bounded by the following coordinates and no more than 15 % of the quota may be taken within that area during the period from 1 April to 10 May. (RED/\*5-14.)

Point No	Latitude N	Longitude W
1	64° 45	28° 30
2	62° 50	25° 45
3	61° 55	26° 45
4	61° 00	26° 30
5	59° 00	30° 00
6	59° 00	34° 00
7	61° 30	34° 00
8	62° 50	36° 00
9	64° 45	28° 30

Species:	Redfish Sebastes spp.			Zone:	Icelandic waters of Va(RED/05A- IS)
Belgium		0	abc		

- a Including unavoidable by-catches (cod not allowed).
- **b** To be fished between July and December.
- c Provisional quota pending the conclusions of fisheries consultations with Iceland for 2010.

Germany	0	abc	
France	0	abc	
United Kingdom	0	abc	
EU	0	abc	
TAC	Not relevant		Analytical TAC Article 3 of Regulation (EC) No 847/96 does not apply. Article 4 of Regulation (EC) No 847/96 does not apply.

- Including unavoidable by-catches (cod not allowed).
- b To be fished between July and December.
- Provisional quota pending the conclusions of fisheries consultations with Iceland for 2010.

Species:	Redfish <i>Se</i>	Redfish Sebastes spp.		Faroese waters Vb(RED/05B- F.)
Belgium	1	11		
Germany		1 473		
France		99		
United King	dom	17		
EU		1 600		
TAC		Not relevant		Analytical TAC Article 3 of Regulation (EC) No 847/96 does not apply. Article 4 of Regulation (EC) No 847/96 does not apply.

Changes to legislation: There are outstanding changes not yet made to Council Regulation (EU) No 53/2010. Any changes that have already been made to the legislation appear in the content and are referenced with annotations. (See end of Document for details) View outstanding changes

Species:	By-catches			Zone:	Greenland waters of NAFO 0 and 1(XBC/ N01GRN)
EU		2 300	ab		
TAC		Not relevant			

- a By-catches are defined as any catches of species not covered by the vessel's target species indicated on the fishing authorisation. May be fished east or west.
- b Of which 120 tonnes of roundnose grenadier are allocated to Norway. To be fished in V, XIV and NAFO 1 only.

Species:	Other species <sup>a</sup>			Zone:	Norwegian waters of I and II(OTH/1N2AB.
Germany		117	a		
France		47	a		
United Kingd	om	186	a		
EU		350	a		
TAC		Not relevant			Analytical TAC Article 3 of Regulation (EC) No 847/96 does not apply. Article 4 of Regulation (EC) No 847/96 does not apply.

a Only as by-catch.

Species:	Other species	,a	Zone:	Faroese waters of Vb(OTH/05B- F.)
Germany		305		
France	-	275		
United Kingdo	om	180		
EU		760		
TAC		Not relevant		Analytical TAC

Excluding fish species of no commercial value.

ANNEX I
Document Generated: 2024-06-28

Changes to legislation: There are outstanding changes not yet made to Council Regulation (EU) No 53/2010. Any changes that have already been made to the legislation appear in the content and are referenced with annotations. (See end of Document for details) View outstanding changes

Article 3 of Regulation (EC) No 847/96 does not apply. Article 4 of Regulation (EC) No 847/96 does not apply.
---

a Excluding fish species of no commercial value.

Species:	Flatfish		Zone:	Faroese waters of Vb(FLX/05B- F.)
Germany	,	54		
France		42		
United King	dom	204		
EU		300		
TAC		Not relevant		Analytical TAC Article 3 of Regulation (EC) No 847/96 does not apply. Article 4 of Regulation (EC) No 847/96 does not apply.

# ANNEX IC U.K.

#### NORTH WEST ATLANTIC

## NAFO Convention Area

All TACs and associated conditions are adopted in the framework of NAFO.

Species:	CodGadus morhua			Zone:	NAFO 2J3KL(COD/ N2J3KL)
EU		0	a		
TAC		0	a		

a There will be no direct fishing on this species, which will be caught only as by-catch within the limits defined in Article 4(2) of Regulation (EC) No 1386/2007.

Species:	CodGadus morhua			Zone:	NAFO 3NO(COD/ N3NO.)
EU		0	a		
TAC		0	a		

a There will be no direct fishing on this species, which will be caught only as by-catch within the limits defined in Article 4(2) of Regulation (EC) No 1386/2007.

[F2SpeciesCodGadus m	orhua	ZoneNAFO 3M(COD/ N3M.)
Estonia	61 <sup>ab</sup>	
Germany	247ª	
Latvia	61 <sup>ab</sup>	
Lithuania	61 <sup>ab</sup>	
Poland	209 <sup>ab</sup>	
Spain	796ª	
France	110ª	
Portugal	1 070°	
United Kingdom	521ª	
EU	3 136 <sup>ab</sup>	

- a Directed fishery for cod in NAFO 3M shall be permitted until the moment when the estimated catches, including by-catches, to be taken in the remainder of the year equal 100 % of the allocated quota. After that date, only by-catches shall be permitted within a maximum of 1 250 kg or 5 %, which ever is greater, within the quota allocated to the Flag Member State.
- b Including the fishing entitlements of Estonia, Latvia and Lithuania of 61 tonnes respectively in accordance with sharing arrangements for the former USSR and the allocation for Poland of 209 tonnes, as adopted by the NAFO Fisheries Commission in 2003, following the accession of Estonia, Latvia, Lithuania and Poland to the European Union.]

Changes to legislation: There are outstanding changes not yet made to Council Regulation (EU) No 53/2010. Any changes that have already been made to the legislation appear in the content and are referenced with annotations. (See end of Document for details) View outstanding changes

- Directed fishery for cod in NAFO 3M shall be permitted until the moment when the estimated catches, including bycatches, to be taken in the remainder of the year equal 100 % of the allocated quota. After that date, only by-catches shall be permitted within a maximum of 1 250 kg or 5 %, which ever is greater, within the quota allocated to the Flag Member State.
- b Including the fishing entitlements of Estonia, Latvia and Lithuania of 61 tonnes respectively in accordance with sharing arrangements for the former USSR and the allocation for Poland of 209 tonnes, as adopted by the NAFO Fisheries Commission in 2003, following the accession of Estonia, Latvia, Lithuania and Poland to the European Union.]

Species:	Witch flound cynoglossus	er <i>Glyptocephal</i>	lus	Zone:	NAFO 2J3KL(WIT/ N2J3KL)
EU		0	a		
TAC		0	a		

a There will be no direct fishing on this species, which will be caught only as by-catch within the limits defined in Article 4(2) of Regulation (EC) No 1386/2007.

Species:	Witch flound cynoglossus	er <i>Glyptocephal</i>	lus	Zone:	NAFO 3NO(WIT/ N3NO.)
EU		0	a		
TAC		0	a		

a There will be no direct fishing on this species, which will be caught only as by-catch within the limits defined in Article 4(2) of Regulation (EC) No 1386/2007.

Species:	American plaiceHippoglossoides platessoides			Zone:	NAFO 3M(PLA/ N3M.)
EU		0	a		
TAC		0	a		

a There will be no direct fishing on this species, which will be caught only as by-catch within the limits defined in Article 4(2) of Regulation (EC) No 1386/2007.

Species:	American pla platessoides	nerican plaiceHippoglossoides tessoides			NAFO 3LNO(PLA/ N3LNO.)
EU		0	a		
TAC		0	a		

a There will be no direct fishing on this species, which will be caught only as by-catch within the limits defined in Article 4(2) of Regulation (EC) No 1386/2007.

Species:	Shortfin squid <i>Illex illecebrosus</i>	Zone:	NAFO sub-
_			zones 3

**a** To be fished between 1 July and 31 December.

b No specified Union share; an amount of 29 458 tonnes is available to Canada and the EU Member States except Estonia, Latvia, Lithuania and Poland.

ANNEXI

Document Generated: 2024-06-28

Changes to legislation: There are outstanding changes not yet made to Council Regulation (EU) No 53/2010. Any changes that have already been made to the legislation appear in the content and are referenced with annotations. (See end of Document for details) View outstanding changes

			and 4(SQI/ N34.)
Estonia	128	а	
Latvia	128	а	
Lithuania	128	а	
Poland	227	a	
EU		ab	
TAC	34 000		Analytical TAC Article 3 of Regulation (EC) No 847/96 does not apply. Article 4 of Regulation (EC) No 847/96 does not apply.

a To be fished between 1 July and 31 December.

b No specified Union share; an amount of 29 458 tonnes is available to Canada and the EU Member States except Estonia, Latvia, Lithuania and Poland.

Species:	Yellowtail flounder <i>Limanda ferruginea</i>		Zone:	NAFO 3LNO(YEL/ N3LNO.)	
EU		0	ab		
TAC		17 000			

a Despite having access to a shared quota of 85 tonnes for the Union, it is decided to set this amount to 0. There will be no direct fishing on this species, which will be caught only as by-catch within the limits defined in Article 4(2) of Regulation (EC) No 1386/2007.

**b** Catches taken by vessels under this quota shall be reported to the flag Member State and forwarded to the Executive Secretary of NAFO via the Commission at 48-hour intervals.

Species:	Capelin Mallotus villosus		Zone:	NAFO 3NO(CAP/ N3NO.)	
EU		0	a		
TAC		0	a		

a There will be no direct fishing on this species, which will be caught only as by-catch within the limits defined in Article 4(2) of Regulation (EC) No 1386/2007.

Changes to legislation: There are outstanding changes not yet made to Council Regulation (EU) No 53/2010. Any changes that have already been made to the legislation appear in the content and are referenced with annotations. (See end of Document for details) View outstanding changes

Species:	Northern pra	awn <i>Pandalus</i>	s borealis	Zone:	NAFO 3L <sup>a</sup> (PRA/ N3L.)
Estonia		334			
Latvia		334			
Lithuania		334			
Poland		334			
All Member S	States	334	b		
EU		1 670			
TAC		30 000			Analytical TAC Article 3 of Regulation (EC) No 847/96 does not apply. Article 4 of Regulation (EC) No 847/96 does not apply.

Not including the box bounded by the following coordinates:

Point No	Latitude N	Longitude W
1	47° 20' 0	46° 40' 0
2	47° 20' 0	46° 30' 0
3	46° 00' 0	46° 30' 0
4	46° 00' 0	46° 40' 0

Except Estonia, Latvia, Lithuania and Poland.

Species:	Northern prawn <i>Pandalus borealis</i>		Zone:	NAFO 3M <sup>a</sup> (PRA/ *N3M.)	
TAC		Not relevant	b		

Vessels may also fish this stock in Division 3L in the box bounded by the following coordinates:

Point No	Latitude N	Longitude W
1	47° 20' 0	46° 40' 0
2	47° 20' 0	46° 30' 0
3	46° 00' 0	46° 30' 0
4	46° 00' 0	46° 40' 0

Moreover, fishing for shrimp shall be prohibited from 1 June to 31 December 2010 in the area bounded by the following coordinates:

Point No	Latitude N	Longitude W
----------	------------	-------------

Changes to legislation: There are outstanding changes not yet made to Council Regulation (EU) No 53/2010. Any changes that have already been made to the legislation appear in the content and are referenced with annotations. (See end of Document for details) View outstanding changes

1	47° 55' 0	45° 00' 0
2	47° 30' 0	44° 15' 0
3	46° 55' 0	44° 15' 0
4	46° 35' 0	44° 30' 0
5	46° 35' 0	45° 40' 0
6	47° 30' 0	45° 40' 0
7	47° 55' 0	45° 00' 0

b Not relevant. Fishery managed by limitations in fishing effort. The Member States concerned shall issue special fishing permits for their fishing vessels engaging in this fishery, and shall notify those permits to the Commission prior to the commencement of the vessel's activity, in accordance with Regulation (EC) No 1627/94.

Member State	Maximum number of vessels	Maximum number of fishing days
Denmark	2	65
Estonia	8	833
Spain	10	128
Latvia	4	245
Lithuania	7	289
Poland	1	50
Portugal	1	34

Each Member State shall, within 25 days following the calendar month in which the catches are made, report monthly to the Commission the number of fishing days and the catches made in Division 3M and in the area defined in footnote (1).

Species:	Greenland halibut Reinhardtius hippoglossoides	Zone:	NAFO 3LMNO(GHL N3LMNO)
Estonia	321,3		
Germany	328		
Latvia	45,1		
Lithuania	22,6		
Spain	4 396,5		
Portugal	1 837,5		
EU	6 951		
TAC	11 856		Analytical TAC Article 3 of Regulation (EC) No 847/96 does not apply. Article 4 of Regulation (EC) No 847/96 does not apply.

Changes to legislation: There are outstanding changes not yet made to Council Regulation (EU) No 53/2010. Any changes that have already been made to the legislation appear in the content and are referenced with annotations. (See end of Document for details) View outstanding changes

Species:	Skate <i>Rajidae</i>		Zone:	NAFO 3LNO(SRX/ N3LNO.)
Spain		5 833		
Portugal		1 132		
Estonia		485		
Lithuania		106		
EU		7 556		
TAC		12 000		Analytical TAC Article 3 of Regulation (EC) No 847/96 does not apply. Article 4 of Regulation (EC) No 847/96 does not apply.

[F2SpeciesRedfishSebastes spp.		ZoneNAFO 3LN(RED/ N3LN.)
Estonia	173 <sup>ab</sup>	
Germany	119ª	
Latvia	173 <sup>ab</sup>	
Lithuania	173 <sup>ab</sup>	
EU	638 <sup>ab</sup>	
TAC	3 500 <sup>ab</sup>	

- Directed fishery for redfish in NAFO 3LN shall be permitted until the moment when the estimated catches, including bycatches, to be taken in the remainder of the year equal 100 % of the allocated quota. After that date, only by-catches shall be permitted within a maximum of 1 250 kg or 5 %, which ever is greater, within the quota allocated to the Flag Member State.
- Including the fishing entitlements of Estonia, Latvia and Lithuania of 173 tonnes respectively in accordance with sharing arrangements for the former USSR adopted by the NAFO Fisheries Commission in 2003, following the accession of Estonia, Latvia, Lithuania and Poland to the European Union.]

Species:	RedfishSebastes spp.		Zone:	NAFO 3M(RED/ N3M.)	
Estonia		1 571	a		
Germany		513	a		

This quota is subject to compliance with the TAC of 10 000 tonnes established for this stock for all NAFO Contracting Parties. Upon exhaustion of the TAC, the directed fishery for this stock shall be stopped irrespective of the level of catches.

ANNEXI

N1F3K.)

Document Generated: 2024-06-28

Changes to legislation: There are outstanding changes not yet made to Council Regulation (EU) No 53/2010. Any changes that have already been made to the legislation appear in the content and are referenced with annotations. (See end of Document for details) View outstanding changes

Spain	233	a	
Latvia	1 571	a	
Lithuania	1 571	a	
Portugal	2 354	a	
EU	7 813	a	
TAC	10 000	a	Analytical TAC Article 3 of Regulation (EC) No 847/96 does not apply. Article 4 of Regulation (EC) No 847/96 does not apply.

a This quota is subject to compliance with the TAC of 10 000 tonnes established for this stock for all NAFO Contracting Parties. Upon exhaustion of the TAC, the directed fishery for this stock shall be stopped irrespective of the level of catches.

Species:	Redfish <i>Sebas</i>	Redfish <i>Sebastes</i> spp.		NAFO 3O(RED/ N3O.)
Spain		1 771		
Portugal		5 229		
EU		7 000		
TAC		20 000		Analytical TAC Article 3 of Regulation (EC) No 847/96 does not apply. Article 4 of Regulation (EC) No 847/96 does not apply.
Species:	Redfish <i>Sebas</i>	tes spp.	Zone:	NAFO Subarea 2, Divisions IF and 3K(RED/

Changes to legislation: There are outstanding changes not yet made to Council Regulation (EU) No 53/2010. Any changes that have already been made to the legislation appear in the content and are referenced with annotations. (See end of Document for details) View outstanding changes

Latvia	269		
Lithuania	2 234		
TAC	2 503		

Species:	White hake Urophycis tenuis	Zone:	NAFO 3NO(HKW/ N3NO.)
Spain	1 528		
Portugal	2 001		
EU	3 529		
TAC	6 000		Analytical TAC Article 3 of Regulation (EC) No 847/96 does not apply. Article 4 of Regulation (EC) No 847/96 does not apply.

# ANNEX ID U.K.

## HIGHLY MIGRATORY FISH - All areas

TACs in this area are adopted in the framework of international fisheries organisations on tuna fisheries, such as ICCAT and IATTC.

[F2SpeciesBluefin tuna?	Thunnus thynnus	ZoneAtlantic Ocean, east of 45° W, and Mediterranean(BFT/ AE045W)
Cyprus	70,18°	
Greece	130,3	
Spain	2 526,06 <sup>be</sup>	
France	2 021,93 <sup>bce</sup>	
Italy	1 937,5 <sup>ef</sup>	
Malta	161,34°	
Portugal	237,66	
All Member States	2,41ª	
EU	7 087,38 <sup>bcef</sup>	
TAC	13 500]	

a Except Cyprus, Greece, Spain, France, Italy, Malta and Portugal, and only as by-catch.

**b** Within this TAC, the following catch limits and allocation between Member States shall apply to catches of bluefin tuna between 8 kg/75 cm and 30 kg/115 cm by the vessels referred to in point 1 of Annex IV (BFT/\*8301):

Spain	367,23
France	165,69
EU	532,92

within this TAC, the following catch limits and allocation between Member States shall apply to catches of bluefin tuna weighing no less than 6,4 kg or measuring no less than 70 cm by the vessels referred to in point 1 of Annex IV (BFT/\*641):

France	45
EU	45

- d This quantity may be revised by the Commission upon request of France, up to an amount of 100 tonnes as indicated by ICCAT Recommendation 08-05.
- e Within this TAC, the following catch limit and allocation between Member States shall apply to catches of bluefin tuna between 8 kg and 30 kg by the vessels referred to in point 2 of Annex IV (BFT/\*8302):

Spain	50,52
France	49,84
Italy	39,34
Cyprus	1,4

Changes to legislation: There are outstanding changes not yet made to Council Regulation (EU) No 53/2010. Any changes that have already been made to the legislation appear in the content and are referenced with annotations. (See end of Document for details) View outstanding changes

Malta	3,23
EU	144,34

Within this TAC, the following catch limit and allocation between Member States shall apply to catches of bluefin tuna between 8 kg and 30 kg by the vessels referred to in point 3 of Annex IV (BFT/\*643):

Italy	39,34
EU	39,34

Species:	Swordfish <i>Xi</i> į	ohias gladius		Zone:	Atlantic Ocean, north of 5° N(SWO/ AN05N)
Spain		6 869,8			
Portugal	_	1 408,5			
All Member S	tates	357,5	a		
EU	_	8 635,7			
TAC	_	13 700			

Except Spain and Portugal, and only as by-catch.

Species:	Swordfish <i>Xip</i>	Xiphias gladius		Zone:	Atlantic Ocean, south of 5° N(SWO/ AS05N)
Spain		6 299,8			
Portugal		338,6			
EU		6 638,4			
TAC		15 000			

Species:	Northern albacore Thunnus alalunga	Zone:	Atlantic
_			Ocean,
			north of

The number of EU vessels fishing for northern albacore as a target species is fixed to 1 253 in accordance with Article 12 of Regulation (EC) No 520/2007.

The distribution between the Member States of the maximum number of fishing vessels flying the flag of a Member State authorised to fish for northern albacore as a target species in accordance with Article 12 of Regulation (EC) No 520/2007:

Member State	Maximum number of vessels
Ireland	50
Spain	730
France	151
United Kingdom	12
Portugal	310

Changes to legislation: There are outstanding changes not yet made to Council Regulation (EU) No 53/2010. Any changes that have already been made to the legislation appear in the content and are referenced with annotations. (See end of Document for details) View outstanding changes

			5° N(ALB/ AN05N)
Ireland	4 355,9	b	
Spain	14 659,9	b	
France	5 967,1	b	
United Kingdom	309,4	b	
Portugal	2 624,6	b	
EU	27 916,8	a	
TAC	28 000		

a The number of EU vessels fishing for northern albacore as a target species is fixed to 1 253 in accordance with Article 12 of Regulation (EC) No 520/2007.

b The distribution between the Member States of the maximum number of fishing vessels flying the flag of a Member State authorised to fish for northern albacore as a target species in accordance with Article 12 of Regulation (EC) No 520/2007:

Member State	Maximum number of vessels
Ireland	50
Spain	730
France	151
United Kingdom	12
Portugal	310

Species:	Species: Southern albacore Thunnus alalunga			Zone:	Atlantic Ocean, south of 5° N(ALB/ AS05N)
Spain		943,7			
France		311			
Portugal		660			
EU	_	1 914,7			
TAC		29 900			

Species:	ecies: Bigeye tuna Thunnus obesus		Zone:	Atlantic Ocean(BET/ ATLANT)
Spain		17 012,7		
France		8 026,9		
Portugal		6 160,4		
EU	_	31 200		
TAC		85 000		

Changes to legislation: There are outstanding changes not yet made to Council Regulation (EU) No 53/2010. Any changes that have already been made to the legislation appear in the content and are referenced with annotations. (See end of Document for details) View outstanding changes

Species:	Blue marlin	Makaira nigricans		Zone:	Atlantic Ocean(BUM/ ATLANT)
EU	,	103			
TAC		Not relevant			
Species:	White marlin	marlin Tetrapturus albidus		Zone:	Atlantic Ocean(WHM/ ATLANT)
EU		46,5			
TAC		Not relevant			

ANNEX IE U.K.

#### **ANTARCTIC**

## **CCAMLR** Convention Area

These TACs, adopted by CCAMLR, are not allocated to the members of CCAMLR and hence the Union share is undetermined. Catches are monitored by the Secretariat of CCAMLR, which will communicate when fishing must cease due to TAC exhaustion

Species: Antarctic icefishChampsocephalus gunnari		Zone:	FAO 48.3 Antarctic(ANI/ F483.)		
TAC 1 548					
Species: Antarctic icefi gunnari		efish <i>Champs</i>	fish <i>Champsocephalus</i>		FAO 58.5.2 Antarctic <sup>a</sup> (AN F5852.)
TAC		1 658	b		
lies within (a) startii Agree	the area enclosed by a ling at the point where the ement Boundary then so	ine: e meridian of long uth along the me	gitude 72° 15' E interse	ects the Australia-Fran n with the parallel of l	ical division 58.5.2 that ice Maritime Delimitation atitude 53° 25' S;

- longitude 76° E; then north along the meridian to its intersection with the parallel of latitude 52° S;
- then northwesterly along the geodesic to the intersection of the parallel of latitude 51° S with the meridian of longitude 74° 30' E; and
- then southwesterly along the geodesic to the point of commencement.
- This TAC is applicable for the period from 1 December 2009 to 30 November 2010.

Species:	Antarctic too eleginoides	thfish <i>Dissosti</i>	ichus	Zone:	FAO 48.3 Antarctic(TOP/ F483.)
TAC		3 000	a		

## **Special conditions:**

Within the limits of the abovementioned quota, no more than the quantities given below may be taken in the Subareas specified:

Management Area A: 48° W to 43° 30' W – 52° 30' S to 56° S (TOP/*F483A)	0		
Management Area B: 43° 30' W to 40° W – 52° 30' S to 56° S (TOP/*F483B)	900		

This TAC is applicable for longline fishery for the period from 1 May to 31 August 2010 and for pot fishery for the period from 1 December 2009 to 30 November 2010.

Changes to legislation: There are outstanding changes not yet made to Council Regulation (EU) No 53/2010. Any changes that have already been made to the legislation appear in the content and are referenced with annotations. (See end of Document for details) View outstanding changes

Management A to 33° 30' W – 56° S (TOP/*F	52° 30' S to	2 100			
	oplicable for longline ber 2009 to 30 Nover		od from 1 May to	31 August 2010 and for	pot fishery for the period
Species:	Antarctic too eleginoides	othfish <i>Dissost</i>	thfish <i>Dissostichus</i>		FAO 48.4 Antarctic(TOP/ F484.)
TAC	TAC 75				
Species:	ies: Antarctic toothfishDissostichus eleginoides		Zone:	FAO 58.5.2 Antarctic(TOP/ F5852.)	
TAC		2 550	a		
a This TAC is ap IX).	oplicable for west of	79° 20' E only. Fishi	ng east of this me	ridian within this zone i	s prohibited (see Annex
Species:	Krill <i>Euphau</i>	hausia superba		Zone:	FAO 48(KRI/ F48.)
TAC	,	3 470 000	a		
			ota, no more t	han the quantities	s given below may
Division 48.1 (	(KRI/F48.1.)	155 000			
Division 48.2 (	(KRI/F48.2.)	279 000			
Division 48.3 (	(KRI/F48.3.)	279 000			
Division 48.4 (	(KRI/F48.4.)	93 000			
a This TAC is ap	oplicable for the period	od from 1 December	2009 to 30 Nove	mber 2010.	
Species:	es: KrillEuphausia superba		Zone:	FAO 58.4.1 Antarctic(KRI/ F5841.)	
TAC		440 000	a		
			ota, no more t	han the quantities	s given below may
Division 58.4.1 west of 115° 277 000 E (KRI/*F-41W)		277 000			
Division 58.4.1 E (KRI/*F-41F		163 000			
a This TAC is ap	pplicable for the period	od from 1 December	2009 to 30 Nove	mber 2010.	

ANNEX I
Document Generated: 2024-06-28

Changes to legislation: There are outstanding changes not yet made to Council Regulation (EU) No 53/2010. Any changes that have already been made to the legislation appear in the content and are referenced with annotations. (See end of Document for details) View outstanding changes

Species:	KrillEuphaus	sia superba		Zone:	FAO 58.4.2 Antarctic(KRI/ F5842.)
TAC	,	2 645 000	a		
			ota, no more	than the quantities	s given below may
	Division 58.4.2 west of 55° E (KRI/*F-42W)				
Division 58.4.2 (KRI/*F-42E)	2 east of 55° E	1 080 000			
a This TAC is ap	oplicable for the period	d from 1 Decembe	r 2009 to 30 Nov	/ember 2010.	
Species:	pecies: Grey rockcodLepidonotothen squamifrons		Zone:	FAO 58.5.2 Antarctic(NOS, F5852.)	
TAC		80			
Species:	Crabs <i>Paralomis</i> spp.		Zone:	FAO 48.3 Antarctic(PAI/ F483.)	
TAC	J	1 600	a		
a This TAC is ap	oplicable for the period	d from 1 Decembe	r 2009 to 30 Nov	zember 2010.	
Species:	Grenadiers <i>M</i>	acrourus spp	) <b>.</b>	Zone:	FAO 58.5.2 Antarctic(GRV F5852.)
TAC		360			
Species:	Other species		Zone:	FAO 58.5.2 Antarctic(OTH F5852.)	
TAC		50			
Species:	Skates and ra	nys <i>Rajidae</i>		Zone:	FAO 58.5.2 Antarctic(SRX/F5852.)
TAC		120	a		
a This TAC is ap	oplicable for the period	d from 1 Decembe	r 2009 to 30 Nov	vember 2010.	·

ANNEX IF U.K.

## SOUTH-EAST ATLANTIC OCEAN

## **SEAFO** Convention Area

These TACs are not allocated to the members of SEAFO and hence the Union share is undetermined. Catches are monitored by the Secretariat of SEAFO, who will communicate when fishing must cease due to TAC exhaustion.

Species:	Alfonsinos Be	eryx spp.		Zone:	SEAFO(ALFA SEAFO)
TAC		200			Analytical TAC
Species:	Deep-sea red quinquedens	Deep-sea red crabChaceon (Geryon) quinquedens			SEAFO Sub- Division B1*(CRR/ F47NAM)
TAC		0			Analytical TAC
<ul><li>its west</li><li>its north</li><li>its south</li></ul>	ern boundary on the lo nern boundary on the la nern boundary on the la	titude 20° S,		;: 	
Species:	Deep-sea red quinquedens	crab <i>Chaceon (C</i>	Geryon)	Zone:	SEAFO, excluding Sub- Division B1(CRR/
	200				F47X)
TAC		200			Analytical TAC
TAC Species:	Patagonian t	200 oothfish <i>Dissostic</i>	chus	Zone:	Analytical
			chus	Zone:	Analytical TAC  SEAFO(TOP)

its northern boundary on the latitude 20° S, its southern boundary on the latitude 28° S, and the eastern boundary outer limits of the Namibian EEZ.

ANNEXI

Document Generated: 2024-06-28

Changes to legislation: There are outstanding changes not yet made to Council Regulation (EU) No 53/2010. Any changes that have already been made to the legislation appear in the content and are referenced with annotations. (See end of Document for details) View outstanding changes

			B1°(ORY/ F47NAM)
TAC	0		Analytical TAC

- For the purpose of this Annex, the area open to the fishery is defined as having:

  - its western boundary on the longitude 0° E, its northern boundary on the latitude 20° S, its southern boundary on the latitude 28° S, and the eastern boundary outer limits of the Namibian EEZ.

Species:	Orange rough	ny <i>Hoplostethus</i>	atlanticus	Zone:	SEAFO, excluding Sub- Division B1(ORY/ F47X)
TAC		50			Analytical TAC

Changes to legislation: There are outstanding changes not yet made to Council Regulation (EU) No 53/2010. Any changes that have already been made to the legislation appear in the content and are referenced with annotations. (See end of Document for details) View outstanding changes

# ANNEX IG U.K.

# SOUTHERN BLUEFIN TUNA – All areas

Species:	Southern bluefin tuna Thunnus maccoyii			Zone:	All areas(SBF/ F41-81)
EU		10	a		
TAC		9 449			Analytical TAC

**a** Exclusively for by-catches. No directed fisheries are permitted under this quota.

Changes to legislation: There are outstanding changes not yet made to Council Regulation (EU) No 53/2010. Any changes that have already been made to the legislation appear in the content and are referenced with annotations. (See end of Document for details) View outstanding changes

# [F5ANNEX IH U.K.

# WCFPC area

Species:	Swordfish <i>Xip</i>	Xiphias gladius		Zone:	That part of the WCPFC Area south of 20° S(F7120S)
EU		3 170,36			
TAC	-	Not relevant			Analytical TAC]

Changes to legislation: There are outstanding changes not yet made to Council Regulation (EU) No 53/2010. Any changes that have already been made to the legislation appear in the content and are referenced with annotations. (See end of Document for details) View outstanding changes

# ANNEX IJ U.K.

# SPRFMO Convention Area

Species:	Jack macker	Jack mackerel Trachurus murphyi			SPRFMO Convention Area(CJM)
Germany		49 553			
The Netherland	ds	47 449			
Lithuania		37 998			
Poland		44 000			
EU		179 000			

# Appendix to annex I U.K.

- 1. Cod selectivity in the North Sea and Skagerrak U.K.
- 1.1. Member States shall take measures to distribute, in the course of the year 2010, the use of cod quotas by vessels flying their flag, operating in the North Sea and Skagerrak and using bottom trawls, Danish seines and similar towed gear, with the exception of beam trawls, and to limit cod discards by those vessels, in accordance with conditions set out in points 1.2 to 1.6.
- 1.2. Member States shall adapt the use of the gears mentioned in point 1.1 in respect of the utilisation of their cod quotas. For this purpose, Member States shall establish utilisation targets of their cod quotas by the end of each quarter of 2010, and communicate these to the Commission by 1 February 2010.
- 1.3. If, at the end of any of the first three quarters of 2010, the utilisation of the cod quota is more than 10 % above the target quantity, the Member State concerned shall put in place measures to ensure that its vessels referred to in point 1.1 apply technical changes to their fishing gears deployed which allow for a reduction in cod by-catches to such an extent as sufficient to meet the target for the utilisation of the quota at the end of the following quarter.
- 1.4. Within one month from the end of the quarter in which the target quantity has been exceeded, Member States shall inform the Commission of the measures referred to in point 1.3, outlining the technical changes that are to be introduced to the gears and the vessels that will be affected, together with supporting evidence of the likely effect on catch rates of cod.
- 1.5. Where the cod quota of a Member State has been utilised up to a level of 90 % at any time before 15 October 2010, it shall be obligatory for all vessels of that Member State referred to in point 1.1 using gears with a mesh size of 80 mm or greater, with the exception of vessels using Danish seines, to use for the remainder of the year the fishing gear described in Appendix 4 to Annex III of Regulation (EC) No 43/2009 or any other gear the technical attributes of which result in similar catch rates of cod, as confirmed by STECF, or, for vessels targeting Norway lobster, a sorting grid as described in Appendix 3 to that Annex or any other gear with a proven equivalent escapement capability.
- 1.6. Notwithstanding point 1.5, Member States may also apply the measures referred to in that point to individual vessels or to groups of vessels that, at any time before 15 November 2010, have used 90 % of the part of the national cod quota that was made available to them in accordance with the national method of allocating fishing opportunities.
- 1.7. Notwithstanding points 1.3 and 1.5, Member States may also apply the measures referred to in those points with respect to individual vessels or to groups of vessels to which part of the national cod quota has been made available in accordance with the national method of allocating fishing opportunities.
- 2. Cod selectivity in Eastern Channel U.K.
- 2.1. Member States shall take measures to distribute, in the course of the year 2010, the use of cod quotas by vessels flying their flag, operating in the Eastern Channel and using bottom trawls, Danish seines and similar towed gear, with the exception of beam trawls, and to limit cod discards by those vessels, in accordance with conditions set out in points 2.2, 2.3 and 2.4.

- 2.2. Member States shall adapt the use of the gears mentioned in point 2.1 in respect of the utilisation of its cod quota. For this purpose, Member States shall establish utilisation targets of its cod quotas by the end of each quarter of 2010, and communicate these to the Commission by 1 February 2010.
- 2.3. If, at the end of any of the second and third quarters of 2010, the utilisation of the cod quota is more than 10 % above the target quantity, the Member State concerned shall put in place measures, including real time closures, to ensure that the vessels referred to in point 2.1 flying their flag avoid cod by-catches and target non quota species, to such an extent as sufficient to meet the target for the utilisation of the cod quota at the end of the following quarter.
- 2.4. On request from the Commission, Member States shall inform the Commission of the measures referred to in point 2.3.

# ANNEX IIA U.K.

FISHING EFFORT FOR VESSELS IN THE CONTEXT OF THE MANAGEMENT OF CERTAIN STOCKS IN ICES ZONES IIIa, IV, VIa, VIIa, VIId, AND EU WATERS OF ICES ZONES IIa AND Vb

- 1. Scope U.K.
- 1.1. This Annex shall apply to EU vessels carrying on board or deploying any of the gears referred to in point 1 of Annex I to Regulation (EC) No 1342/2008 and present in any of the geographical areas referred to in point 2 of that Annex.
- 1.2. This Annex shall not apply to vessels of less than 10 metres' length overall. These vessels shall not be required to carry special fishing permits issued in accordance with Article 7 of Regulation (EC) No 1627/94. Member States concerned shall assess the fishing effort of those vessels by effort groups to which they belong, using appropriate sampling methods. During 2010, the Commission shall seek scientific advice for evaluating the effort deployment of those vessels, with a view to their future inclusion into the effort regime.
- 2. Regulated gears and geographical areas U.K.

For the purposes of this Annex, the regulated gears referred to in point 1 of Annex I to Regulation (EC) No 1342/2008 and geographical areas referred to in point 2 of that Annex shall apply.

- 3. Maximum allowable fishing effort U.K.
- 3.1. The maximum allowable effort referred to in Article 12(1) of Regulation (EC) No 1342/2008 and in Article 9(2) of Regulation (EC) No 676/2007 for the 2010 management period, from 1 February 2010 to 31 January 2011, for each of the effort groups of each Member State is set out in Appendix 1.
- 3.2. The maximum levels of annual fishing effort set in accordance with Regulation (EC) No 1954/2003 shall not affect the maximum allowable fishing effort set in this Annex.
- 4. Member States' obligations U.K.
- 4.1. Member States shall manage the maximum allowable effort in accordance with the conditions laid down in Article 9 of Regulation (EC) No 676/2007, Articles 4 and 13

- to 17 of Regulation (EC) No 1342/2008 and Articles 26 to 34 of Regulation (EC) No 1224/2009.
- 4.2. Article 28 of Regulation (EC) No 1224/2009 shall apply to vessels falling under the scope of this Annex. The geographical area referred to in that Article shall be understood, for the purpose of cod management, as each of the geographical areas referred to in point 2 and, for the purpose of sole and plaice management, as ICES zone IV.
- 5. Allocation of fishing effort U.K.
- 5.1. If a Member State deems so appropriate in order to reinforce the sustainable implementation of this effort regime, it shall not permit fishing with a regulated gear in any of the geographical areas to which this Annex applies by any of its vessels which has no record of such fishing activity, unless it ensures that equivalent capacity, measured in kilowatts, is prevented from fishing in the regulated area.
- 5.2. A Member State may establish management periods for allocating all or parts of the maximum allowable effort to individual vessels or groups of vessels. In such case, the number of days or hours for which a vessel may be present within the area during a management period shall be fixed at the discretion of the Member State concerned. During any such management periods, the Member State may reallocate effort between individual vessels or groups of vessels.
- 5.3. If a Member State authorises vessels to be present within an area by hours, the Member State shall continue measuring the consumption of days in accordance with the conditions referred to in point 4. Upon request by the Commission, the Member State shall demonstrate its precautionary measures taken to avoid an excessive consumption of effort within the area due to a vessel terminating presences in the area before the end of a 24-hour period.
- 6. Communication of relevant data U.K.
- 6.1. Without prejudice to Articles 33 and 34 of Regulation (EC) No 1224/2009, Member States shall transmit to the Commission on its request the data on fishing effort deployed by their fishing vessels in the previous month and the months before, using the reporting format set out in Appendix 2.
- 6.2. The data shall be sent to the appropriate electronic mailbox address, which the Commission shall communicate to the Member States. When a data transfer to the Fisheries Data Exchange System (or any future data system decided by the Commission) will become operational, the Member State shall transmit the data to the system before the fifteenth of each month, referring to the effort deployed up to the end of the previous month. The Commission shall notify Member States the date at which the system shall be used for transmission at least two months in advance of the first due date. The first fishing effort declaration that will be sent to the system shall include the effort deployed since 1 February 2010. Member States shall transmit to the Commission on its request the data on fishing effort deployed by their fishing vessels during the month of January 2010.

Changes to legislation: There are outstanding changes not yet made to Council Regulation (EU) No 53/2010. Any changes that have already been made to the legislation appear in the content and are referenced with annotations. (See end of Document for details) View outstanding changes

# Appendix 1 to annex IIA U.K.

# Maximum allowable fishing effort in kilowatt days

Geogra	phical	Regulated gear	DK	DE	SE
(a)	Kattegat	TR1	197 929	4 212	16 610
(u)	Ruttegut	TR2	1 475 629	9 316	582 233
		TR3	523 126	0	55 853
		BT1	0	0	0
		BT2	0	0	0
		GN	115 456	26 534	13 102
		GT	22 645	0	22 060
		LL	1 100	0	25 339

_	ap <b>Ricga</b> lla	t <b>BE</b>	DK	DE	ES	FR	IE	NL	SE	UK
(b) that part of	gear TR1 Skager	432 rak,	4 892 761	[ <sup>F2</sup> 1 269 111]	2 036	2 214 240	227	[ <sup>F2</sup> 371 757]	248 638	8 938 164
ICES zone IIIa not	TR2	279 868	4 106 634	[F2516 154]	0	9 638 858	15 861	[F21 080 920]	872 900	7 409 969
covered by the		0	4 391 356	[F23 501]	0	107 041	0	[ <sup>F2</sup> 48 508]	263 772	21 511
Skagerr and the	a <b>≜</b> T1	1 427 574	1 157 265	[ <sup>F2</sup> 29 271]	0	0	0	[ <sup>F2</sup> 999 808]	0	1 739 759
Kattega ICES zone IV and	tBT2	6 229 751	88 645	[F21 691 253]	0	829 504	0	[ <sup>F2</sup> 34 743 212]	0	7 337 669
EU waters	GN	163 531	2 307 977	[ <sup>F2</sup> 224 484]	0	222 598	0	[ <sup>F2</sup> 438 664]	74 925	546 303
of ICES zone	GT	0	224 124	[F2467]	0	2 374 073	0	[F20]	48 968	14 004
IIa; ICES zone VIId	LL	0	56 312	[F20]	245	71 448	0	[F20]	110 468	134 880

GeographicaRegulated		BE	FR	IE	UK	[F8NL]
area	gear					

(c)	ICI	TR1	0	138 714	[F259 625]	603 719	[F80]
(-)	ZOI	eTR2	17 409	552	[F2778 729]	1 934 646	[F80]
	VII	a TR3	0	0	[F28 433]	1 588	[F80]
		BT1	0	0	[F20]	0	[F80]
		BT2	843 782	0	[F2514 584]	111 693	[F8200 000]
		GN	0	158	[F218 255]	5 970	[F80]
		GT	0	0	[F20]	158	[F80]
		LL	0	0	[F20]	70 614	[F80]

Geogr area	aphic	aRegulated gear	DE	ES	FR	IE	UK
(d)	ICI zor		[F211 151]	0	[F2 685 733]	221 346	1 836 929
		TR2	[F20]	0	[F27 415]	479 043	2 972 845
	anc EU	TED A	[F20]	0	[F20]	20 355	30 042
	wat of	BT1	[F20]	0	[F27 161]	0	117 544
		<b>B</b> T2	[F20]	0	[F213 211]	3 801	4 626
	zor Vb	GN	[F235 442]	13 836	[F2400 503]	5 697	213 454
		GT	[F20]	0	[F20]	1 953	145
		LL	[F20]	1 402 142	[F254 917]	4 250	630 040

Changes to legislation: There are outstanding changes not yet made to Council Regulation (EU) No 53/2010. Any changes that have already been made to the legislation appear in the content and are referenced with annotations. (See end of Document for details) View outstanding changes

# Appendix 2 to annex IIA U.K.

## TABLE II

Reporting format

Country	Country Gear		Year	Month	Cumulative declaration	
(1)	(2)	(3)	(4)	(5)	(6)	

# TABLE III

## Data format

Name	e of field	Maximum number of characters/digits	Alignment <sup>a</sup> L(eft)/ R(ight)	Definition and comments		
(1)	Country	3	_	Member State (Alpha-3 ISO code) in which the vessel is registered		
(2)	Gear	3		one of the following gear types TR1 TR2 TR3 BT1 BT2 GN1 GT1 LL1		
(3)	Area	8	L	one of the following areas 03AS 02A0407D 07A 06A		
(4)	Year	4	_	the year of the month for which the declaration is done		
(5)	Month	2	_	month for which the fishing effort declaration is done (expressed by two digits between 01 and 12)		
(6)	Cumulative declaration	13	R	cumulative amount of fishing effort expressed in kilowatt days from 1 January of the year (4) until		

a Information relevant for transmission of data by fixed-length formatting.

Changes to legislation: There are outstanding changes not yet made to Council Regulation (EU) No 53/2010. Any changes that have already been made to the legislation appear in the content and are referenced with annotations. (See end of Document for details) View outstanding changes

			the end of the month (5)				
a	Information relevant for transmission of data by fixed-length formatting.						

# ANNEX IIB U.K.

# FISHING EFFORT FOR VESSELS IN THE CONTEXT OF THE RECOVERY OF CERTAIN SOUTHERN HAKE AND NORWAY LOBSTER STOCKS IN ICES DIVISIONS VIIIC AND IXa EXCLUDING THE GULF OF CADIZ

1. Scope U.K.

This Annex shall apply to EU vessels of 10 metres' length overall or more carrying on board or deploying trawls, Danish seines or similar gears of mesh size equal to or larger than 32 mm and gill-nets of mesh size equal to or larger than 60 mm or bottom longlines, and present in ICES divisions VIIIc and IXa excluding the Gulf of Cadiz.

2. Definitions U.K.

For the purposes of this Annex:

- (a) 'gear grouping' means the grouping of trawls, Danish seines and similar gears of mesh size equal to or larger than 32 mm and gill-nets of mesh size equal to or larger than 60 mm and bottom longlines;
- (b) 'regulated gear' means any of the two gear categories belonging to the gear grouping;
- (c) 'area' means ICES divisions VIIIc and IXa excluding the Gulf of Cadiz;
- (d) '2010 management period' means the period from 1 February 2010 to 31 January 2011;
- (e) 'special conditions' means the special conditions set out in point 5.2;
- 3. Vessels concerned by fishing effort limitations U.K.
- 3.1. A Member State shall not authorise fishing with a regulated gear in the area by any of its vessels which have no record of such fishing activity in the years 2002, 2003, 2004, 2005, 2006, 2007, 2008 or 2009 in the area, excluding the record of fishing activities as a result of transfer of days between fishing vessels, unless it ensures that equivalent capacity, measured in kilowatts, is prevented from fishing in the area.
- 3.2. A vessel flying the flag of a Member State having no quotas in the area shall not be authorised to fish in the area with a regulated gear, unless the vessel is allocated a quota after a transfer as permitted according to the Article 20(5) of Regulation (EC) No 2371/2002 and is allocated days at sea according to point 10 or 11 of this Annex.
- 4. General obligations and limitation in activity U.K.
- 4.1. Member States shall manage the maximum allowable effort in accordance with the conditions laid down in Article 8 of Regulation (EC) No 2166/2005 and Articles 26 to 34 of Regulation (EC) No 1224/2009.

- 4.2. Each Member State shall ensure that, when carrying on board any regulated gear, EU vessels flying its flag shall be present within the area for no more than the number of days specified in point 5.
- 4.3. Article 28 of Regulation (EC) No 1224/2009 shall apply to vessels falling under the scope of this Annex. The geographical area referred to in that Article shall be understood as the area defined in point 2.

## NUMBER OF DAYS PRESENT WITHIN THE AREA ALLOCATED TO EU VESSELS

- 5. Maximum number of days U.K.
- 5.1. During the 2010 management period, the maximum number of days at sea for which a Member State may authorise a vessel flying its flag to be present within the area having carried on board any regulated gear is shown in Table I.
- 5.2. For the purposes of fixing the maximum number of days at sea an EU vessel may be authorised by its flag Member State to be present within the area, the following special conditions shall apply in accordance with Table I:
- (a) the total landings of hake in the year 2007 or 2008 made by the vessel shall represent less than 5 tonnes according to the landings in live weight consigned in the fishing logbook, and
- (b) the total landings of Norway lobster in the year 2007 or 2008 made by the vessel shall represent less than 2,5 tonnes according to the landings in live weight consigned in the fishing logbook.
- 5.3. The special condition referred to in point 5.2 might be transferred from one vessel to one or more other vessels which replace that vessel in the fleet, provided that the replacing vessel uses similar gear and does not have in any year of its operation a record of landings of hake and Norway lobster higher than the weights specified in point 5.2.
- 5.4. A Member State may manage its fishing effort allocations according to a kilowatt days system. By that system it may authorise any vessel concerned for any regulated gear and special conditions as set out in Table I to be present within the area for a maximum number of days which is different from that set out in that Table, provided that the overall amount of kilowatt days corresponding to the regulated gear and to the special condition referred to in point 5.2 is respected.

This overall amount of kilowatt days shall be the sum of all individual fishing efforts allocated to the vessels flying the flag of that Member State and qualified for the regulated gear and, where applicable, the special condition. Such individual fishing efforts shall be calculated in kilowatt days by multiplying the engine power of each vessel by the number of days at sea it would benefit from, according to Table I, if this point were not applied. For as long as the number of days is unlimited according to Table I, the relevant number of days the vessel would benefit from is 360.

- 5.5. A Member State wishing to benefit from point 5.4 shall submit a request to the Commission with reports in electronic format containing for the gear grouping and special condition as laid down in Table I the details of the calculation based on:
- list of vessels authorised to fish by indicating their EU fishing fleet register number (CFR) and their engine power,

- track records of 2007, 2008 and 2009 for such vessels reflecting the catch composition defined in special conditions 5.2(a) or (b), if these vessels are qualified for such special condition,
- the number of days at sea for which each vessel would have initially been authorised to fish according to Table I and the number of days at sea which each vessel would benefit from in application of point 5.4.

On the basis of that description, the Commission may authorise that Member State to benefit from point 5.4.

- 6. Management periods U.K.
- 6.1. A Member State may divide the days present within the area given in Table I into management periods of durations of one or more calendar months.
- 6.2. The number of days or hours for which a vessel may be present within the area during a management period shall be fixed by the Member State concerned.

In case that a Member State authorises vessels to be present within the area by hours, the Member State shall continue measuring the consumption of days as specified in point 4.1. Upon request by the Commission, the Member State shall demonstrate its precautionary measures taken to avoid an excessive consumption of days within the area due to a vessel terminating presences in the area that do not coincide with the end of a 24-hour period.

- 7. Allocation of additional days for permanent cessation of fishing activities U.K.
- 7.1. An additional number of days at sea on which a vessel may be authorised by its flag Member State to be present within the area when carrying on board any regulated gear may be allocated to Member States by the Commission on the basis of permanent cessations of fishing activities that have taken place since 1 January 2004 either in accordance with Article 7 of Regulation (EC) No 2792/1999, Article 23 of Regulation (EC) No 1198/2006 or Council Regulation (EC) No 744/2008 of 24 July 2008 instituting a temporary specific action aiming to promote the restructuring of the European Community fishing fleets affected by the economic crisis<sup>(47)</sup>, or resulting from other circumstances duly motivated by Member States. Any vessels that can be shown to have been definitively withdrawn from the area may also be considered.

The effort expended in 2003 measured in kilowatt days of the withdrawn vessels using the gears in question shall be divided by the effort expended by all vessels using those gears during 2003. The additional number of days at sea shall be then calculated by multiplying the ratio so obtained by the number of days that would have been allocated according to Table I. Any part of a day resulting from this calculation shall be rounded to the nearest whole day.

This point shall not apply where a vessel has been replaced in accordance with point 3 or 5.3, or when the withdrawal has already been used in previous years to obtain additional days at sea.

- 7.2. Member States wishing to benefit from the allocations referred to in point 7.1 shall submit a request to the Commission with reports in electronic format containing, for the gear grouping and special condition as laid down in Table I, the details of the calculation based on:
- lists of withdrawn vessels with their EU fishing fleet register number (CFR) and their engine power,
- the fishing activity deployed by such vessels in 2003 calculated in days at sea according to the grouping of fishing gears and if necessary special condition.

- 7.3. On the basis of such a request the Commission may amend the number of days defined in point 5.1 for that Member State in accordance with the procedure referred to in Article 30(2) of Regulation (EC) No 2371/2002.
- 7.4. During the 2010 management period, a Member State may re-allocate those additional numbers of days at sea to all or part of the vessels remaining in fleet and qualified for the regulated gears. Additional days stemming from a withdrawn vessel that benefited from a special condition 5.2(a) or (b) may not be allocated to a vessel remaining active that does not benefit from a special condition.
- 7.5. A Member State may not reallocate in the 2010 management period any additional number of days resulting from a permanent cessation of activity previously allocated by the Commission, unless the Commission has taken a decision that reassesses those additional numbers of days on the basis of the current gear groupings and limitations in days at sea. Upon the Member State's request to reassess the number of days, the Member State is provisionally authorised to reallocate 50 % of the additional number of days, until the Commission's decision is taken.
- 8. Allocation of additional days for enhanced observer coverage U.K.
- 8.1. Three additional days on which a vessel may be present within the area when carrying onboard any regulated gear may be allocated to Member States by the Commission on the basis of an enhanced programme of observer coverage in partnership between scientists and the fishing industry. Such a programme shall focus in particular on levels of discarding and on catch composition and go beyond the requirements on data collection, as laid down in Council Regulation (EC) No 199/2008 of 25 February 2008 concerning the establishment of a Community framework for the collection, management and use of data in the fisheries sector and support for scientific advice regarding the Common Fisheries Policy<sup>(48)</sup> and its implementing rules for national programmes.

Observers shall be independent from the owner, the master of the vessel and any crew member.

- 8.2. Member States wishing to benefit from the allocations referred to in point 8.1 shall submit a description of their enhanced observer coverage programme to the Commission for approval.
- 8.3. On the basis of this description, and after consultation with STECF, the Commission may amend the number of days defined in point 5.1 for that Member State and for the vessels, the area and gear concerned by the enhanced programme of observers in accordance with the procedure referred to in Article 30(2) of Regulation (EC) No 2371/2002.
- 8.4. If an enhanced observer coverage programme submitted by a Member State has been approved by the Commission in the past and the Member State wishes to continue its application without changes, the Member State shall inform the Commission of the continuation of that programme four weeks before the beginning of the period for which the programme applies.
- 9. Special conditions for the allocation of days U.K.
- 9.1. If a vessel has received an unlimited number of days resulting from compliance with the special conditions, the vessel's landings in the 2010 management period shall not exceed 5 tonnes live weight of hake and 2,5 tonnes live weight of Norway lobster.
- 9.2. The vessel shall not tranship any fish at sea to another vessel.

9.3. When either of these conditions is not met by a vessel, that vessel shall with immediate effect no longer be entitled to the allocation of days corresponding to the given special condition.

TABLE I

Maximum number of days a vessel may be present within the area by fishing gear per year

Special condition	Regulated gear	Maximum number of days
	Bottom trawls, Danish seines and similar trawls of mesh size ≥32 mm, gill-nets of mesh size ≥60 mm and bottom longlines	158
5.2(a) and 5.2(b)	Bottom trawls, Danish seines and similar trawls of mesh size ≥32 mm, gill-nets of mesh size ≥60 mm and bottom longlines	Unlimited

#### **EXCHANGES OF FISHING EFFORT ALLOCATIONS**

- 10. Transfer of days between vessels flying the flag of a Member State U.K.
- 10.1. A Member State may permit any fishing vessel flying its flag to transfer days present within the area for which it has been authorised to another vessel flying its flag within the area provided that the product of the days received by a vessel multiplied by its engine power in kilowatts (kilowatt days) is equal to or less than the product of the days transferred by the donor vessel and the engine power in kilowatts of that vessel. The engine power in kilowatts of the vessels shall be that recorded for each vessel in the EU fishing fleet register.
- 10.2. The total number of days present within the area transferred under point 10.1 multiplied by the engine power in kilowatts of the donor vessel shall not be higher than the donor vessel's average annual days track record in the area as verified by the fishing logbook in the years 2001, 2002, 2003, 2004 and 2005 multiplied by the engine power in kilowatts of that vessel.
- 10.3. The transfer of days as described in point 10.1 shall be permitted only between vessels operating with any regulated gear and during the same management period.
- 10.4. Transfer of days is only permitted for vessels benefiting from an allocation of fishing days without special condition.
- 10.5. On request from the Commission, Member States shall provide information on the transfers that have taken place. Formats of spreadsheet for the collection and transmission of information referred to in the present point may be adopted in accordance with the procedure referred to in Article 30(2) of Regulation (EC) No 2371/2002.
- 11. Transfer of days between fishing vessels flying the flag of different Member States U.K.

Member States may permit transfer of days present within the area for the same management period and within the area between any fishing vessels flying their flags provided that points 3.1,

3.2, and 10 apply mutatis mutandis. Where Member States decide to authorise such a transfer, they shall notify the Commission, before the transfer takes place, the details of the transfer, including the number of days, the fishing effort and, where applicable, the fishing quotas relating thereto

#### REPORTING OBLIGATIONS

# 12. Collection of relevant data U.K.

Member States, on the basis of information used for the management of fishing days present within the area as set out in this Annex, shall collect on a quarterly basis the information about total fishing effort deployed within the area for towed gears and static gears, effort deployed by vessels using different types of gear in the area, and the engine power of those vessels in kW.

# 13. Communication of relevant data U.K.

Upon request from the Commission, Member States shall make available to the Commission a spreadsheet with the data referred to in point 12 in the format specified in Tables II and III by sending it to the appropriate electronic mailbox address, which shall be communicated to the Member States by the Commission. Member States shall, upon the Commission's request, also send to the Commission detailed information on effort allocated and consumed covering all or parts of the 2009 and 2010 management periods, using the data format specified in Tables IV and V.

#### **TABLE II**

Reporting format kW-day information by year

Country	Gear	Year	Cumulative effort declaration		
(1)	(2)	(3)	(4)		

## TABLE III

Data format kW-day information by year

Name	e of field	Maximum number of characters/digits	Alignment <sup>a</sup> L(eft)/ R(ight)	Definition and comments		
(1)	Country	3		Member State (Alpha-3 ISO code) in which the vessel is registered		
(2)	Gear	2		one of the following gear types:  TR = trawls, Danish seines and similar gear ≥ 32 mm  GN = gillnets ≥ 60 mm  LL = bottom longlines		
(3)	Year	4		either 2006 or 2007 or 2008 or 2009 or 2010		

a Information relevant for transmission of data by fixed-length formatting.

Changes to legislation: There are outstanding changes not yet made to Council Regulation (EU) No 53/2010. Any changes that have already been made to the legislation appear in the content and are referenced with annotations. (See end of Document for details) View outstanding changes

(4) Cumulative effort declaration	7		cumulative amount of fishing effort expressed in kilowatt days deployed from 1 January until 31 December of the year
-----------------------------------	---	--	--

a Information relevant for transmission of data by fixed-length formatting.

## TABLE IV

Reporting format for vessel-related information

Cou	i <b>l</b> tF	filfyExtelenalfibar noti marlifng management period			ed	Special condition applying to notified gear(s)				Days eligible using notified gear(s)			Days spent with notified gear(s)			Transfer of days				
İ				No	No	No		No	No	No		No	No	No	•••	No	No	No	•••	
				1	2	3		1	2	3		1	2	3		1	2	3		
(1)	<b>(2)</b>	(3)	(4)	(5)	(5)	(5)	(5)	(6)	(6)	(6)	(6)	(7)	(7)	(7)	(7)	(8)	(8)	(8)	(8)	(9)

## TABLE V

Data format for vessel-related information

Namo	e of field	Maximum number of characters/digits	Alignment <sup>a</sup> L(eft)/ R(ight)	Definition and comments		
(1)	Country	3		Member State (Alpha-3 ISO code) in which vessel is registered.		
(2)	CFR	12		EU fishing fleet register number Unique identification number of a fishing vessel.  Member State (Alpha-3 ISO code) followed by an identifying series (9 characters). Where a series has fewer than 9 characters additional zeros must be inserted on the left hand side.		
(3)	External marking	14	L	Under Regulation (EEC) No 1381/87.		

a Information relevant for transmission of data by fixed-length formatting.

Changes to legislation: There are outstanding changes not yet made to Council Regulation (EU) No 53/2010. Any changes that have already been made to the legislation appear in the content and are referenced with annotations. (See end of Document for details) View outstanding changes

(4)	Length of management period	2	L	Length of the management period measured in months
(5)	Gears notified	2	L	One of the following gear types TR = trawls, Danish seines and similar gear ≥ 32 mm GN = gillnets ≥ 60 mm LL = bottom longlines
(6)	Special condition applying to notified gear(s)	2	L	Indication of which, if any, of the special condition a-b referred to in point 7.2 of Annex IIB that apply
(7)	Days eligible using notified gear(s)	3	L	Number of days for which the vessel is eligible under Annex IIB for the choice of gears and length of management period notified
(8)	Days spent with notified gear(s)	3	L	Number of days the vessel actually spent present within the area and using a gear corresponding to gear notified during the notified management period
(9)	Transfers of days	4	L	For days transferred indicate '– number of days transferred' and for days received indicate '+ number of days transferred'.

a Information relevant for transmission of data by fixed-length formatting.

ANNEX IIC U.K.

FISHING EFFORT FOR VESSELS IN THE CONTEXT OF THE MANAGEMENT OF WESTERN CHANNEL SOLE STOCKS ICES ZONE VIIE GENERAL PROVISIONS

- 1. Scope U.K.
- 1.1. This Annex shall apply to EU vessels of 10 metres' length overall or more carrying on board or deploying any of the gears defined in point 3, and present in zone VIIe. For the purposes of this Annex, a reference to the 2010 management period means the period from 1 February 2010 to 31 January 2011.
- 1.2. Vessels fishing with static nets with mesh size equal to or larger than 120 mm and with track records of less than 300 kg live weight of sole according to the fishing logbook in 2004 shall be exempt from the provisions of this Annex on the conditions that:
- such vessels catch less than 300 kg live weight of sole during the 2010 management period;
- (b) such vessels shall not tranship any fish at sea to another vessel; and
- (c) each Member State concerned makes a report to the Commission by 31 July 2010 and 31 January 2011 on these vessels' track records for sole in 2004 and catches of sole in 2010.

When either of these conditions is not met, the vessels concerned shall with immediate effect cease to be exempted from the provisions of this Annex.

2. Fishing gear U.K.

For the purposes of this Annex, the following groupings of fishing gears shall apply:

- (a) beam trawls of mesh size equal to or greater than 80 mm;
- (b) static nets including gill-nets, trammel-nets and tangle-nets with mesh size less than 220 mm.
- 3. General obligations and limitation in activity U.K.
- 3.1. Member States shall manage the maximum allowable effort in accordance with Articles 26 to 34 of Regulation (EC) No 1224/2009.
- 3.2. Article 28 of Regulation (EC) No 1224/2009 shall apply to vessels falling under the scope of this Annex. The geographical area referred to in that Article shall be understood as the ICES zone VIIe.

## IMPLEMENTATION OF FISHING EFFORT LIMITATIONS

- 4. Vessels concerned by fishing effort limitations U.K.
- 4.1. Vessels using gear types identified in point 2 and fishing in areas defined in point 1 shall hold a special fishing permit issued in accordance with Article 7 of Regulation (EC) No 1627/94.
- 4.2. A Member State shall not permit fishing with a gear belonging to a grouping of fishing gears defined in point 2 in the area by any of its vessels which have no record of such fishing activity in the years 2002, 2003, 2004, 2005, 2006, 2007, 2008 or 2009 in that area unless it ensures that equivalent capacity, measured in kilowatts, is prevented from fishing in the regulated area.
- 4.3. However, a vessel with a track record of using a gear belonging to a grouping of fishing gears defined in point 2 may be authorised to use a different fishing gear, provided that the number of days allocated to this latter gear is greater than or equal to the number of days allocated to the first gear.

- 4.4. A vessel flying the flag of a Member State having no quotas in the area defined in point 1 shall not be permitted to fish in that area with a gear belonging to a grouping of fishing gear defined in point 2, unless the vessel is allocated a quota after a transfer as permitted according to the Article 20(5) of Regulation (EC) No 2371/2002 and is allocated days at sea according to point 10 or 11 of this Annex.
- 5. Limitations in activity U.K.

Each Member State shall ensure that, when carrying on board any of the groupings of fishing gears referred to in point 2, fishing vessels flying its flag and registered in the Union shall be present within the area for no more than the number of days set out in point 6.

NUMBER OF DAYS PRESENT WITHIN THE AREA ALLOCATED TO EU VESSELS

- 6. Maximum number of days U.K.
- 6.1. During the 2010 management period, the maximum number of days at sea for which a Member State may authorise a vessel flying its flag to be present within the area having carried on board and used any one of the fishing gears referred to in point 2 is shown in Table I.
- 6.2. During the 2010 management period, the number of days at sea for which a vessel is present within the total area covered by this Annex and Annex IIA shall not exceed the number shown in Table I of this Annex. However, where the vessel is subject to allocations of maximum effort for its presence in areas covered by Annex IIA alone, it shall comply with the maximum effort thus fixed.
- 6.3. During the 2010 management period, a Member State may manage its fishing effort allocation according to a kilowatt days system. By that system it may authorise any vessel concerned to be present within the area for a maximum number of days which is different from that set out in Table I for any one of the groupings of fishing gears laid down in that Table, provided that the overall amount of kilowatt days corresponding to such a grouping is respected.

For a specific grouping of fishing gears, the overall amount of kilowatt days shall be the sum of all individual fishing efforts allocated to the vessels flying the flag of the Member State concerned and qualified for that specific grouping. Such individual fishing efforts shall be calculated in kilowatt days by multiplying the engine power of each vessel by the number of days at sea it would benefit from, according to Table I, if this point were not applied.

- 6.4. A Member State wishing to benefit from point 6.3 shall submit a request to the Commission with reports in electronic format containing for each grouping of fishing gears the details of the calculation based on:
- list of vessels authorised to fish by indicating their EU fishing fleet register number (CFR) and their engine power,
- the number of days at sea for which each vessel would have initially been authorised to fish according to Table I and the number of days at sea which each vessel would benefit from in application of point 6.3.

On the basis of that description, the Commission may authorise that Member State to benefit from point 6.3.

- 7. Management periods U.K.
- 7.1. A Member State may divide the days present within the area given in Table I into management periods of durations of one or more calendar months.

7.2. The number of days or hours for which a vessel may be present within the area during a management period shall be fixed at the discretion of the Member State concerned.

In case that a Member State authorises vessels to be present within the area by hours, the Member State shall continue measuring the consumption of days as specified in point 3. Upon request by the Commission, the Member State shall demonstrate its precautionary measures taken to avoid an excessive consumption of days within the area due to a vessel terminating presences in the area that do not coincide with the end of a 24-hours-period.

- 8. Allocation of additional days for permanent cessations of fishing activities U.K.
- 8.1. An additional number of days at sea on which a vessel may be authorised by its flag Member State to be present within the geographical area when carrying on board any of the gears referred to in point 2 may be allocated to Member States by the Commission on the basis of permanent cessations of fishing activities that have taken place since 1 January 2004 either in accordance with Article 7 of Regulation (EC) No 2792/1999 or Article 23 of Regulation (EC) No 1198/2006 or Regulation (EC) No 744/2008, or resulting from other circumstances duly motivated by Member States.

The effort expended in 2003 measured in kilowatt days of the withdrawn vessels using the gear in question shall be divided by the effort expended by all vessels using that gear during 2003. The additional number of days at sea shall be then calculated by multiplying the ratio so obtained by the number of days that would have been allocated according to Table I. Any part of a day resulting from this calculation shall be rounded to the nearest whole day.

This point shall not apply where a vessel has been replaced in accordance with point 4.2 or when the withdrawal has already been used in previous years to obtain additional days at sea.

- 8.2. Member States wishing to benefit from the allocations referred to in point 8.1 shall submit a request to the Commission with reports in electronic format containing for each grouping of fishing gears the details of the calculation based on:
- lists of withdrawn vessels with their EU fishing fleet register number (CFR) and their engine power,
- the fishing activity deployed by such vessels in 2003 calculated in days at sea by concerned grouping of fishing gears.
- 8.3. On the basis of such a request the Commission may amend the number of days defined in point 6.2 for that Member State in accordance with the procedure referred to in Article 30(2) of Regulation (EC) No 2371/2002.
- 8.4. During the 2010 management period, a Member State may re-allocate those additional numbers of days at sea to all or parts of the vessels remaining in fleet and qualified for the relevant grouping of fishing gears.
- 8.5. A Member State may not reallocate in the 2010 management period any additional number of days resulting from a permanent cessation of activity previously allocated by the Commission, unless the Commission has taken a decision that reassesses those additional numbers of days on the basis of the current gear groupings and limitations in days at sea. Upon the Member State's request to reassess the number of days, the Member State is provisionally authorised to reallocate 50 % of the additional number of days, until the Commission's decision is taken.
- 9. Allocation of additional days for enhanced observer coverage U.K.

Changes to legislation: There are outstanding changes not yet made to Council Regulation (EU) No 53/2010. Any changes that have already been made to the legislation appear in the content and are referenced with annotations. (See end of Document for details) View outstanding changes

9.1. Three additional days on which a vessel may be present within the area when carrying onboard any of the groupings of fishing gear referred to in point 2 may be allocated between 1 February 2010 and 31 January 2011 to Member States by the Commission on the basis of an enhanced programme of observer coverage in partnership between scientists and the fishing industry. Such a programme shall focus in particular on levels of discarding and on catch composition and go beyond the requirements on data collection, as laid down in Regulation (EC) No 199/2008 and Regulation (EC) No 665/2008 for national programmes.

Observers shall be independent from the owner, the master of the fishing vessel and any crew member.

- 9.2. Member States wishing to benefit from the allocations referred to in point 9.1 shall submit a description of their enhanced observer coverage programme to the Commission for approval.
- 9.3. On the basis of this description, and after consultation with STECF, the Commission may amend the number of days defined in point 6.1 for that Member State and for the vessels, the area and gear concerned by the enhanced programme of observers in accordance with the procedure referred to in Article 30(2) of Regulation (EC) No 2371/2002.
- 9.4. If an enhanced observer coverage programme submitted by a Member State has been approved by the Commission in the past and the Member State wishes to continue its application without changes, the Member State shall inform the Commission of the continuation of that programme four weeks before the beginning of the period for which the programme applies.

TABLE I

Maximum number of days a vessel may be present within the area by gear grouping per year

Gearpoint 3	DenominationOnly the gear groupings as defined in point 3 are used	Western Channel
3(a)	Beam trawls of mesh size ≥ 80 mm	164
3(b)	Static nets with mesh size < 220 mm	164

#### **EXCHANGES OF FISHING EFFORT ALLOCATIONS**

- 10. Transfer of days between fishing vessels flying the flag of a Member State U.K.
- 10.1. A Member State may permit any of its fishing vessels flying its flag to transfer days present within the area for which it has been authorised to another of its vessels flying its flag within the area provided that the product of the days received by a vessel and its engine power in kilowatts (kilowatt days) is equal to or less than the product of the days transferred by the donor vessel and the engine power in kilowatts of that vessel. The engine power in kilowatts of the vessels shall be that recorded for each vessel in the EU fishing fleet register.
- 10.2. The total number of days present within the area, multiplied by the engine power in kilowatts of the donor vessel, shall not be higher than the donor vessel's average annual

- days track record in the area as verified by the fishing logbook in the years 2001, 2002, 2003, 2004 and 2005 multiplied by the engine power in kilowatts of that vessel.
- 10.3. The transfer of days as described in point 10.1 shall be permitted only between vessels operating within the same gear grouping referred to in point 2 and during the same management period.
- On request from the Commission, Member States shall provide reports on the transfers 10.4. that have taken place. A detailed format of spreadsheet for making these reports available to the Commission may be adopted in accordance with the procedure referred to in Article 30(2) of Regulation (EC) No 2371/2002.
- 11. Transfer of days between fishing vessels flying the flag of different Member States U.K.

Member States may permit transfer of days present within the area for the same management period and within the area between any fishing vessels flying their flags provided that points 4.2, 4.4, 6 and 10 apply mutatis mutandis. Where Member States decide to authorise such a transfer, as a preliminary they shall notify the Commission before the transfer takes place, the details of the transfer, including the number of days transferred, the fishing effort and, where applicable, the fishing quotas relating thereto, as agreed between them. REPORTING OBLIGATIONS

#### 12. Collection of relevant data U.K.

Member States, on the basis of information used for the management of fishing days present within the area as set out in this Annex, shall collect for each annual quarter the information about total fishing effort deployed within the area for towed gears and static gears and effort deployed by vessels using different types of gear in the area concerned by this Annex.

#### 13 Communication of relevant data U.K.

Upon request from the Commission, Member States shall make available to the Commission a spreadsheet with the data referred to in point 12 in the format specified in Tables II and III by sending it to the appropriate electronic mailbox address, which shall be communicated to the Member States by the Commission. Member States shall, upon the Commission's request, also send to the Commission detailed information on effort allocated and consumed covering all or parts of the 2009 and 2010 management periods, using the data format specified in Tables IV and V.

#### **TABLE II**

Reporting format kW-day information by year

Country	Gear	Year	Cumulative effort declaration
(1)	(2)	(3)	(4)

#### TABLE III

Data format kW-day information by year

Name of field	Maximum number of characters/digits	Alignment <sup>a</sup> L(eft)/ R(ight)	Definition and comments		
Information relevant for transmission of data by fived length formatting					

Changes to legislation: There are outstanding changes not yet made to Council Regulation (EU) No 53/2010. Any changes that have already been made to the legislation appear in the content and are referenced with annotations. (See end of Document for details) View outstanding changes

(1)	Country	3		Member State (Alpha-3 ISO code) in which the vessel is registered
(2)	Gear	2		one of the following gear types: BT = beam trawls ≥ 80 mm GN = gillnet < 220 mm TN = trammel net or entangling net < 220 mm
(3)	Year	4		either 2006 or 2007 or 2008 or 2009 or 2010
(4)	Cumulative effort declaration	7	R	cumulative amount of fishing effort expressed in kilowatt days deployed from 1 January until 31 December of the year

a Information relevant for transmission of data by fixed-length formatting.

### TABLE IV

Reporting format for vessel-related information

Cou	ın <b>G</b> Ş		rk <b>óf</b> ig	anagement		Days eligible using notified gear(s)		Days spent with notified gear(s)		Transfer of days						
			per	o <b>N</b> o 1	No 2	No 3	•••	No 1	No 2	No 3	•••	No 1	No 2	No 3	•••	
(1)	(2)	(3)	(4)	(5)	(5)	(5)	(5)	(6)	(6)	(6)	(6)	(7)	(7)	(7)	(7)	(8)

### TABLE V

Data format for vessel-related information


Name of field		Maximum number of characters/digits	Alignment <sup>a</sup> L(eft)/ R(ight)	Definition and comments	
(1)	Country	3		Member State (Alpha-3 ISO code) in which vessel is registered.	
(2)	CFR	12		EU fishing fleet register number	

a Information relevant for transmission of data by fixed-length formatting.

				Unique identification number of a fishing vessel Member State (Alpha-3 ISO code) followed by an identifying series (9 characters). Where a series has fewer than 9 characters additional zeros must be inserted on the left hand side.
(3)	External marking	14	L	Under Regulation (EEC) No 1381/87
(4)	Length of management period	2	L	Length of the management period measured in months
(5)	Gears notified	2	L	One of the following gear types: BT = beam trawls ≥ 80 mm GN = gillnet < 220 mm TN = trammel net or entangling net < 220 mm
(6)	Special condition applying to notified gear(s)	3	L	Number of days for which the vessel is eligible under Annex IIC for the choice of gears and length of management period notified
(8)	Days spent with notified gear(s)	3	L	Number of days the vessel actually spent present within the area and using a gear corresponding to gear notified during the notified management period
(9)	Transfers of days	4	L	For days transferred indicate '– number of days transferred' and for days received

a Information relevant for transmission of data by fixed-length formatting.

Changes to legislation: There are outstanding changes not yet made to Council Regulation (EU) No 53/2010. Any changes that have already been made to the legislation appear in the content and are referenced with annotations. (See end of Document for details) View outstanding changes



### ANNEX IID U.K.

#### FISHING OPPORTUNITIES FOR VESSELS FISHING FOR SANDEEL IN ICES ZONES IIa, IIIa AND IV

- 1. The conditions laid down in this Annex shall apply to EU vessels fishing in EU waters of ICES zones IIa, IIIa and IV with demersal trawl, seine or similar towed gears with a mesh size of less than 16 mm.
- 2. The conditions laid down in this Annex shall apply to third-country vessels authorised to fish for sandeel in EU waters of ICES zone IV unless otherwise specified, or as a consequence of consultations between the Union and Norway as set out in the Agreed Record of conclusions between the European Union and Norway.
- 3. For the purposes of this Annex, a day present within the area shall be:
- (a) the 24-hour period between 00:00 hours of a calendar day and 24:00 hours of the same calendar day or any part of such a period; or
- (b) any continuous period of 24 hours as recorded in the fishing logbook between the date and time of departure and the date and time of arrival or any part of any such time period.
- 4. Each Member State concerned shall maintain a data base containing for EU waters of ICES zones IIa, IIIa and IV and for each vessel flying its flag or registered within the Union which have been fishing with demersal trawl, seine or similar towed gears with a mesh size of less than 16 mm, the following information:
- (a) the name and internal registration number of the vessel;
- (b) the installed engine power of the vessel in kilowatts measured in accordance with Article 5 of Regulation (EEC) No 2930/86;
- (c) the number of days present within the area when fishing with demersal trawl, seine or similar towed gear with a mesh size of less than 16 mm;
- (d) the kilowatt-days as the product of the number of days present within the area and the installed engine power in kilowatts.
- 5. Exploratory fishery relating to sandeel abundance shall start no earlier than 1 April 2010 and end no later than 6 May 2010.

The total ceiling of fishing effort allowed in the exploratory fishery relating to sandeel abundance in 2010 shall be determined on the basis of the total fishing effort deployed by EU vessels in 2007 established in accordance with point 4 and shall be divided among Member States in accordance with the quota allocations for this TAC.

6. The TAC and quotas for sandeel in EU waters of ICES zones IIa, IIIa and IV as laid down in Annex I shall be revised by the Commission as early as possible based on advice from ICES and the STECF on the size of the 2009 year class of North Sea

sandeel, taking into account the following principles as well as other relevant elements contained in the scientific advice:

The TAC for EU waters of ICES zones IIa and IV shall be established according to the following function:

TAC  $_{2010} = -333 + R1,2010*3,692$ 

where R1,2010 is the stock size of age 1 sandeel in billions on 1 January 2010 and the TAC is expressed in 1 000 tonnes.

- 7. If the TAC calculated in point 6 exceeds 400 000 tonnes, the TAC shall be set at 400 000 tonnes.
- 8. Commercial fishing with demersal trawl, seine or similar towed gears with a mesh size of less than 16 mm shall be prohibited from 1 August 2010 until 31 December 2010.

### [F2ANNEX III] U.K.

## QUANTITATIVE LIMITATIONS OF FISHING AUTHORISATIONS FOR EU VESSELS FISHING IN THIRD-COUNTRY WATERS

Area of fishing	Fishery	Number of fishing authori- sations	Allocation of fishing authorisations amongst Member States	Maximum number of vessels present at any time
Norwegian waters and fishery zone around Jan	Herring, north of 62°00′ N	93ª	DK: 32, DE: 6, FR: 1, IE: 9, NL: 11, PL: 1, SV: 12, UK: 21	69
Mayen	Demersal species, north of 62°00′ N	80ª	DE: 16, IE: 1, ES: 20, FR: 18, PT: 9, UK: 14	50
	Mackerel	97 <sup>b</sup>	DK: 15, DE: 4, FR: 2, IE: 23, NL: 11, SE: 6, UK: 36	70
	Industrial species, south of 62°00′ N	480ª	DK: 450, UK: 30	150

- **a** The fishing authorisations for fishing activities in these waters may only be granted as from 26 January 2010.
- **b** The fishing authorisations for fishing activities in these waters may only be granted as from 4 June 2010.
- c Following the Agreed Record of 1999, the figures for the directed fishing for cod and haddock are included in the figures for 'All trawl fisheries with vessels of not more than 180 feet in the zone between 12 and 21 miles from the Faroese baselines'.
- d These figures refer to the maximum number of vessels present at any time.
- e These figures are included in the figures for 'Trawl fisheries outside 21 miles from the Faroese baselines'.]

Faroese waters	All trawl fisheries with vessels of not more than 180 feet in the zone between 12 and 21 miles from the Faroese baselines	26	BE: 0, DE: 4, FR: 4, UK: 18	13
	Directed fisheries for cod and haddock with a minimum mesh of 135 mm, restricted to the area south of 62°28′ N and east of 6°30′ W	8°		4
	Trawl fisheries outside 21 miles from the Faroese baseline. In the periods from 1 March to 31 May and from 1 October to 31 December, these vessels may operate in the area between 61°20′ N and 62°00′ N and between 12 and 21 miles from the baselines.	70	BE: 0, DE: 10, FR: 40, UK: 20	26
	Trawl fisheries for blue ling with a minimum mesh of 100 mm in the area south of 61°30′ N and west of 9°00′ W	70	DE: 8 <sup>d</sup> , FR: 12 <sup>d</sup> , UK: 0 <sup>d</sup>	20°

- a The fishing authorisations for fishing activities in these waters may only be granted as from 26 January 2010.
- **b** The fishing authorisations for fishing activities in these waters may only be granted as from 4 June 2010.
- c Following the Agreed Record of 1999, the figures for the directed fishing for cod and haddock are included in the figures for 'All trawl fisheries with vessels of not more than 180 feet in the zone between 12 and 21 miles from the Faroese baselines'.
- **d** These figures refer to the maximum number of vessels present at any time.
- e These figures are included in the figures for 'Trawl fisheries outside 21 miles from the Faroese baselines'.]

and in the area between 7°00' W and 9°00' W south of 60°30' N and in the area south-west of a line between 60°30' N, 7°00' W and 60°00' N, 6°00' W			
Directed trawl fisheries for saithe with a minimum mesh size of 120 mm and with the possibility to use round-straps around the codend	70		22°
Fisheries for blue whiting. The total number of fishing authorisations may be increased by four vessels to form pairs, should the Faroese authorities introduce special rules of access to an area called 'main fishing area of blue whiting'.	36	DE: 3, DK: 19, FR: 2, NL: 5, UK: 5	20
Line fisheries	10	UK: 10	36
Mackerel	12	DK: 12	12
Herring, north of 61° N	21	DK: 7, DE: 1, IE: 2, FR: 0, NL: 3, SV: 3, UK: 5	21

- a The fishing authorisations for fishing activities in these waters may only be granted as from 26 January 2010.
- **b** The fishing authorisations for fishing activities in these waters may only be granted as from 4 June 2010.
- c Following the Agreed Record of 1999, the figures for the directed fishing for cod and haddock are included in the figures for 'All trawl fisheries with vessels of not more than 180 feet in the zone between 12 and 21 miles from the Faroese baselines'.
- **d** These figures refer to the maximum number of vessels present at any time.
- e These figures are included in the figures for 'Trawl fisheries outside 21 miles from the Faroese baselines'.]

### ANNEX IV U.K.

### ICCAT CONVENTION AREA

1. Maximum number of EU bait boats and trolling boats authorised to fish actively for bluefin tuna between 8 kg/75 cm and 30 kg/115 cm in the Eastern Atlantic

Spain	63
France	44
EU	107

2. Maximum number of EU coastal artisanal fishing vessels authorised to fish actively for bluefin tuna between 8 kg/75 cm and 30 kg/115 cm in the Mediterranean

[F2Spain	139
France	86
Italy	35
Cyprus Malta	25
Malta	83
EU	368]

3. Maximum number of EU vessels authorised to fish actively for bluefin tuna between 8 kg/75 cm and 30 kg/115 cm in the Adriatic Sea for farming purposes

Italy	68
EU	68

[F84. Maximum number and total capacity in gross tonnage of fishing vessels of each Member State that may be authorised to fish for, retain on board, tranship, transport, or land bluefin tuna in the eastern Atlantic and Mediterranean

TABLE A

Number of fishing vessels						
	Cyprus	Greece	Italy	France	Spain	Malta
Purse Seiners	1	1	24	19	6	0
Longliners	12	0	30	0	81	83
Bait boat	0	0	0	8	61	0
Handline	0	0	0	29	2	0

a Polyvalent vessels, using multi-gear equipment (longline, handline, trolling line)

b From which 8 vessels used as longliners

Trawler	0	0	0	78 <sup>b</sup>	0	0
Other artisanal	0	256ª	0	87	33	0

a Polyvalent vessels, using multi-gear equipment (longline, handline, trolling line)

TABLE B

Total capacity in gross tonnage						
_	Cyprus	Greece	Italy	France	Spain	Malta
Purse Seiners	51	260	а	4 826	1 608	0
Longliners	409	_	1 196	0	4 416,73	1 365,64
Bait boat	_	_	_	243	10 335,58	0
Handline	_	_	_	1 436	20,96	0
Trawler	_	_	_	9 212	0	0
Other artisanal	_	3 343,21 <sup>b</sup>	_	943	489,83	0

a Temporary cessation of activities in 2010

5. Maximum number of traps engaged in the eastern Atlantic and Mediterranean bluefin tuna fishery authorised by each Member State

	Number of traps
Spain	6
Italy	6
Portugal	1

6. Maximum bluefin tuna farming capacity and fattening capacity for each Member State and maximum input of wild caught bluefin tuna that each Member State may allocate to its farms in the eastern Atlantic and Mediterranean

TABLE A

	Maximum tuna farmin	Maximum tuna farming capacity and fattening capacity			
	Number of farms	Capacity (in tonnes)			
Spain	14	11 852			
Italy	15	13 000			
Greece	2	2 100			
Cyprus	3	3 000			
Malta	8	12 300			

b From which 8 vessels used as longliners

**b** Polyvalent vessels, using multi-gear equipment (longline, handline, trolling line)

Changes to legislation: There are outstanding changes not yet made to Council Regulation (EU) No 53/2010. Any changes that have already been made to the legislation appear in the content and are referenced with annotations. (See end of Document for details) View outstanding changes

#### TABLE B

	Maximum input of wild caught bluefin tuna (in tonnes)
Spain	5 855
Italy	3 764
Greece	785
Cyprus	2 195
Malta	8 768]

### ANNEX V U.K.

### CCAMLR CONVENTION AREA

## Part A U.K.

### PROHIBITION OF DIRECTED FISHING IN CCAMLR CONVENTION AREA

Target species	Zone	Period of prohibition
Sharks (all species)	Convention Area	All year
Notothenia rossii	FAO 48.1 Antarctic, in the Peninsula Area FAO 48.2 Antarctic, around the South Orkneys FAO 48.3 Antarctic, around South Georgia	All year
Finfish	FAO 48.1 Antarctic <sup>a</sup> FAO 48.2 Antarctic <sup>a</sup>	All year
Gobionotothen gibberifrons Chaenocephalus aceratus Pseudochaenichthys georgianus Lepidonotothen squamifrons Patagonotothen guntheri Electrona carlsbergiv <sup>a</sup>	FAO 48.3	All year
Dissostichus spp.	FAO 48.5 Antarctic	1.12.2009 to 30.11.2010
Dissostichus spp.	FAO 88.3 Antarctic <sup>a</sup> FAO 58.5.1 Antarctic <sup>ab</sup> FAO 58.5.2 Antarctic east of 79° 20' E and outside the EEZ to the west of 79° 20' E <sup>a</sup>	All year

- **a** Except for scientific research purposes.
- **b** Excluding waters subject to national jurisdiction (EEZs).

	FAO 88.2 Antarctic north of 65° S <sup>a</sup> FAO 58.4.4 Antarctic <sup>ab</sup> FAO 58.6 Antarctic <sup>a</sup> FAO 58.7 Antarctic <sup>a</sup>	
Lepidonotothen squamifrons	FAO 58.4.4 <sup>ab</sup>	All year
All species except Champsocephalus gunnari and Dissostichus eleginoides	FAO 58.5.2 Antarctic	1.12.2009 to 30.11.2010
Dissostichus mawsoni	FAO 48.4 Antarctic <sup>a</sup> within the area bounded by latitudes 55° 30' S and 57° 20' S and by longitudes 25° 30' W and 29° 30' W	All year

- a Except for scientific research purposes.
- **b** Excluding waters subject to national jurisdiction (EEZs).

### Part B U.K.

# CATCH AND BY-CATCH LIMITS FOR NEW AND EXPLORATORY FISHERIES IN THE CCAMLR CONVENTION AREA IN 2009/10

Subarea/	Region	Season	SSRU	Dissotichi	sBy-catch	catch limit	(tonnes)
Division				spp. catch limit (tonnes)	Skates and rays	Macrouru spp.	s Other species
58.4.1	Whole Division	1.12.2009 to 30.11.2010	SSRU A, B, D, F and H: 0 SSRU C: 100 SSRU E: 50 SSRU G: 60	Total 210	All Division: 50	All Division: 33	All Division: 20
58.4.2	Whole Division	1.12.2009 to 30.11.2010	SSRU A: 30 SSRU B, C and D: 0 SSRU E: 40	Total 70	All Division: 50	All Division: 20	All Division: 20

- a Rules for catch limits for by-catch species per SSRU, applicable within total by-catch limits per Subarea:
  - skates and rays: 5 % of the catch limit for Dissostichus spp. or 50 tonnes, whichever is greatest,
  - Macrourus spp.: 16 % of the catch limit for Dissostichus spp.,
  - other species: 20 tonnes per SSRU.

Changes to legislation: There are outstanding changes not yet made to Council Regulation (EU) No 53/2010. Any changes that have already been made to the legislation appear in the content and are referenced with annotations. (See end of Document for details) View outstanding changes

88.1	All Subarea	1.12.2009 to 31.08.2010	SSRU A: 0 SSRUs B, C and G: 372 SSRUs D, E and F: 0 SSRUs H, I and K: 2 104 SSRUs J and L: 374 SSRU M: 0	Total 2 850	142 SSRU A: 0 SSRU B, C and G: 50 SSRU D, E and F: 0 SSRU H, I and K: 105 SSRU J and L: 50 SSRU M: 0	430 SSRU A: 0 SSRU B, C and G: 40 SSRU D, E and F: 0 SSRU H, I and K: 320 SSRU J and L: 70 SSRU M: 0	20 SSRU A: 0 SSRU B, C and G: 60 SSRU D, E and F: 0 SSRU H, I and K: 60 SSRU J and L: 40 SSRU M: 0
88.2	South of 65° S	1.12.2009 to 31.08.2010	SSRU A and B: 0 SSRUs C, D, F and G: 214 SSRU E: 361	Total 575 <sup>a</sup>	50 <sup>a</sup> SSRU A and B: 0 SSRU C, D, F and G: 50 SSRU E: 50	92 <sup>a</sup> SSRU A and B: 0 SSRU C, D, F and G: 34 SSRU E: 58	20 SSRU A and B: 0 SSRU C, D, F and G: 80 SSRU E: 20

- a Rules for catch limits for by-catch species per SSRU, applicable within total by-catch limits per Subarea:
  - skates and rays: 5 % of the catch limit for *Dissostichus* spp. or 50 tonnes, whichever is greatest,
  - Macrourus spp.: 16 % of the catch limit for Dissostichus spp.,
  - other species: 20 tonnes per SSRU.

### Part C U.K.

## NOTIFICATION OF INTENT TO PARTICIPATE IN A FISHERY FOR *EUPHAUSIA SUPERBA*

Contracting Party:	
Fishing season:	
Name of vessel:	
Expected level of catch (tonnes):	
Fishing technique:	# Conventional trawl
	# Continuous fishing system
	# Pumping to clear codend
	# Other approved methods: Please specify _

Products to be derived from the catch and their conversion factors<sup>0</sup>:

Product type	% of catch	Conversion factor <sup>b</sup>

- a Information to be provided to the extent possible.
- **b** Conversion factor = whole weight/processed weight.

Subarea/	Dec	Jan	Feb	Mar	Apr	May	Jun	Jul	Aug	Sep	Oct	Nov
Divisian.1												
48.2												
48.3												
48.4												
48.5												
48.6												
58.4.1												
58.4.2												
88.1												
88.2												
88.3												
X	Tick b	oxes v	vhere a	nd whe	n you	are mo	st likel	y to op	perate.			
	Precar		y catch	limits	not set	there	fore co	nsider	ed as ex	kplorat	ory	

Note that the details you provide here are for information only and do not preclude you from operating in areas or times which you did not specify

Part D U.K.

### NET CONFIGURATION AND USE OF FISHING TECHNIQUES

Net opening (mouth) circumference (m)	Vertical opening (m)	Horizontal opening (m)

Net panel length and mesh size

Panel	Length (m)	Mesh size (mm)
1st panel		
2nd panel		
3rd panel		

Changes to legislation: There are outstanding changes not yet made to Council Regulation (EU) No 53/2010. Any changes that have already been made to the legislation appear in the content and are referenced with annotations. (See end of Document for details) View outstanding changes

Final panel (Codend)	

Provide diagram of each net configuration used

Use of multiple fishing technique (49): Yes No

	Fishing technique	Expected proportion of time to be used (%)
1		
2		
3		
4		
5		
		Total 100 %

Presence of marine mammal exclusion device<sup>(50)</sup>: Yes No

Provide explanation of fishing techniques, gear configuration and characteristics and fishing patterns:



### **IOTC AREA**

1. Maximum number of EU vessels authorised to fish for tropical tunas in the IOTC Area

Member State	Maximum number of vessels	Capacity (GT)
Spain	22	61 364
France	21	31 467
Italy	1	2 137
Portugal	5	1 627
EU	49	96 595

2. Maximum number of EU vessels authorised to fish for swordfish and albacore in the IOTC Area

Member State	Maximum number of vessels	Capacity (GT)
Spain	27	11 600
France	25	1 940
Portugal	15	6 925
United Kingdom	4	1 400
EU	71	21 865

- 3. The vessels referred to in point 1 shall also be authorised to fish for swordfish and albacore in the IOTC Area.
- 4. The vessels referred to in point 2 shall also be authorised to fish for tropical tunas in the IOTC Area.

### ANNEX VII U.K.

### WCPFC CONVENTION AREA

Maximum number of EU vessels authorised to fish for swordfish in areas south of  $20^\circ$  S of the WCPFC Convention Area

Spain	14
EU	14

## ANNEX VIII U.K.

# Quantitative limitations of fishing authorisations for third-country vessels fishing in EU waters

Flag State	Fishery	Number of fishing authorisations	Maximum number of vessels present at any time
Norway <sup>a</sup>	Herring, north of 62° 00' N	20	20
Faroe Islands <sup>b</sup>	Mackerel, VIa (north of 56° 30' N); VIIe, f, h, horse mackerel, IV, VIa (north of 56° 30' N), VIIe, f, h; herring, VIa (north of 56° 30' N)	14	14
	Herring, north of 62° 00' N	21	21

	Herring, IIIa	4	4
	Industrial fishing for Norway pout and sprat, IV, VIa (north of 56° 30' N); sandeel, IV (including unavoidable bycatches of blue whiting)	15	15
	Ling and tusk	20	10
	Blue whiting, II, VIa (north of 56° 30' N), VIb, VII (west of 12° 00' W)	20	20
	Blue ling	16	16
Venezuela	Snappers <sup>c</sup> (French Guyana waters)	41	pm
	Sharks <sup>c</sup> (French Guyana waters)	4	pm

a The fishing authorisations for fishing vessels flying the flag of Norway may only be granted as from the date of conclusion of the bilateral fisheries arrangement with Norway for 2010.

b The fishing authorisations for fishing vessels flying the flag of Faroe Islands may only be granted as from the date of conclusion of the bilateral fisheries arrangement with the Faroe Islands for 2010.

c To issue these licences, proof must be produced that a valid contract exists between the vessel owner applying for the licence and a processing undertaking situated in the Department of French Guyana and that it includes an obligation to land at least 75 % of all snapper catches or 50 % of all shark catches from the vessel concerned in that department so that they may be processed in that undertaking's plant. The contract referred to above must be endorsed by the French authorities, which shall ensure that it is consistent both with the actual capacity of the contracting processing undertaking and with the objectives for the development of the Guyanese economy. A copy of the duly endorsed contract shall be appended to the licence application. Where the endorsement referred to above is refused, the French authorities shall notify this refusal and state their reasons for it to the party concerned and to the Commission.

- (1) OJ L 348, 24.12.2008, p. 20.
- (2) OJ L 358, 31.12.2002, p. 59.
- (**3**) OJ L 150, 30.4.2004, p. 1.
- (4) OJ L 345, 28.12.2005, p. 5.
- **(5)** OJ L 65, 7.3.2006, p. 1.
- (6) OJ L 122, 11.5.2007, p. 7.
- (7) OJ L 157, 19.6.2007, p. 1.
- (8) OJ L 344, 20.12.2008, p. 6.
- **(9)** OJ L 96, 15.4.2009, p. 1.
- (10) OJ L 214, 19.8.2009, p. 16.
- (11) OJ L 276, 10.10.1983, p. 1.
- (12) OJ L 274, 25.9.1986, p. 1.
- (13) OJ L 132, 21.5.1987, p. 9.
- (14) OJ L 261, 20.10.1993, p. 1.
- (15) OJ L 171, 6.7.1994, p. 7.
- (16) OJ L 125, 27.4.1998, p. 1.
- (17) OJ L 351, 28.12.2002, p. 6.
- (18) OJ L 289, 7.11.2003, p. 1.
- (19) OJ L 333, 20.12.2003, p. 17.
- (20) OJ L 97, 1.4.2004, p. 16.
- (21) OJ L 340, 23.12.2005, p. 3.
- (22) OJ L 409, 30.12.2006, p. 1.
- (23) OJ L 36, 8.2.2007, p. 6.
- (24) OJ L 123, 12.5.2007, p. 3.
- (25) OJ L 318, 5.12.2007, p. 1.
- (**26**) OJ L 286, 29.10.2008, p. 1.
- (27) OJ L 286, 29.10.2008, p. 33.
- (28) OJ L 295, 4.11.2008, p. 3.
- (29) OJ L 87, 31.3.2009, p. 1.
- (30) OJ L 87, 31.3.2009, p. 42.
- (31) OJ L 87, 31.3.2009, p. 70.
- (32) OJ L 343, 22.12.2009, p. 1.
- (33) Agreement on fisheries between the European Economic Community and the Kingdom of Norway (OJ L 226, 29.8.1980, p. 48).
- (34) Agreement on fisheries between the European Economic Community, of the one part, and the Government of Denmark and the Home Government of the Faeroe Islands, of the other part (OJ L 226, 29.8.1980, p. 12).
- (35) Fisheries Partnership Agreement between the European Community on the one hand, and the Government of Denmark and the Home Rule Government of Greenland, on the other (OJ L 172, 30.6.2007, p. 4) and Protocol setting out the fishing opportunities and financial contribution provided for in that Agreement (OJ L 172, 30.6.2007, p. 9).
- (36) OJ L 184, 17.7.1999, p. 23.

- (37) OJ L 151, 11.6.2008, p. 5.
- (38) Concluded by Council Decision 2002/738/EC (OJ L 234, 31.8.2002, p. 39).
- (39) The European Community acceded by Council Decision 86/238/EEC (OJ L 162, 18.6.1986, p. 33).
- (40) Concluded by Council Decision 2006/539/EC (OJ L 224, 16.8.2006, p. 22).
- (41) The European Community acceded by Council Decision 95/399/EC (OJ L 236, 5.10.1995, p. 24).
- (42) Concluded by Council Decision 2008/780/EC (OJ L 268, 9.10.2008, p. 27).
- (43) The European Community acceded by Council Decision 2005/75/EC (OJ L 32, 4.2.2005, p. 1).
- (44) OJ L 352, 31.12.2008, p. 1.
- (45) OJ L 330, 16.12.2009, p. 1.
- (46) OJ L 347, 24.12.2009, p. 1.
- (47) OJ L 202, 31.7.2008, p. 1.
- (48) OJ L 60, 5.3.2008, p. 1.
- (49) If yes, frequency of switch between fishing techniques:
- (50) If yes, provide design of the device:

### **Changes to legislation:**

There are outstanding changes not yet made to Council Regulation (EU) No 53/2010. Any changes that have already been made to the legislation appear in the content and are referenced with annotations.

View outstanding changes

### Changes and effects yet to be applied to:

- Regulation revoked by 2023 c. 28 Sch. 1 Pt. 2