Council Regulation (EU) No 43/2014 of 20 January 2014 fixing for 2014 the fishing opportunities for certain fish stocks and groups of fish stocks, applicable in Union waters and, to Union vessels, in certain non-Union waters

COUNCIL REGULATION (EU) No 43/2014

of 20 January 2014

fixing for 2014 the fishing opportunities for certain fish stocks and groups of fish stocks, applicable in Union waters and, to Union vessels, in certain non-Union waters

THE COUNCIL OF THE EUROPEAN UNION,

Having regard to the Treaty on the Functioning of the European Union, and in particular Article 43(3) thereof,

Having regard to the proposal from the European Commission,

Whereas:

- (1) Article 43(3) of the Treaty provides that the Council, on a proposal from the Commission, is to adopt measures on the fixing and allocation of fishing opportunities.
- (2) Regulation (EU) No 1380/2013 of the European Parliament and of the Council⁽¹⁾ requires that conservation measures be adopted taking into account available scientific, technical and economic advice, including, where relevant, reports drawn up by the Scientific, Technical and Economic Committee for Fisheries (STECF).
- (3) It is incumbent upon the Council to adopt measures on the fixing and allocation of fishing opportunities, including certain conditions functionally linked thereto, as appropriate. Fishing opportunities should be allocated to Member States in such a way as to ensure relative stability of fishing activities of each Member State for each fish stock or fishery and having due regard to the objectives of the Common Fisheries Policy established in Regulation (EU) No 1380/2013.
- (4) The total allowable catch (TACs) should be established on the basis of available scientific advice, taking into account biological and socio-economic aspects whilst ensuring fair treatment between fishing sectors, as well as in the light of the opinions expressed during the consultation of stakeholders, in particular at the meetings of the Regional Advisory Councils concerned.
- (5) For stocks subject to specific multiannual plans, the TACs should be established in accordance with the rules laid down in those plans. Consequently, the TACs for stocks of Southern hake and Norway lobster, of sole in the Western Channel, of plaice and sole in the North Sea, of herring to the west of Scotland, of cod in the Kattegat, to the west of Scotland, the Irish Sea, the North Sea, Skagerrak and the Eastern Channel and of bluefin tuna in the Eastern Atlantic and the Mediterranean should be established in accordance with the rules laid down in Council Regulations (EC) No 2166/2005⁽²⁾, (EC) No 509/2007⁽³⁾, (EC) No 676/2007⁽⁴⁾, (EC) No 1300/2008⁽⁵⁾, (EC) No 1342/2008⁽⁶⁾ (the "Cod Plan") and (EC) No 302/2009⁽⁷⁾.

With regard, however, to the stocks of northern hake (Council Regulation (EC) No 811/2004⁽⁸⁾ and sole in the Bay of Biscay (Council Regulation (EC) No 388/2006⁽⁹⁾, the minimum targets of the relevant recovery and management plans have been reached and, therefore, it is appropriate to follow scientific advice provided in order to achieve or maintain the TACs at maximum sustainable yield levels, as the case may be.

- (6) For stocks for which there is no sufficient or reliable data in order to provide size estimates, management measures and TAC levels should follow the precautionary approach to fisheries management as defined in Article 4(1)(8) of Regulation (EU) No 1380/2013, while taking into account stock-specific factors, including, in particular, available information on stock trends and mixed fisheries considerations.
- (7) In accordance with Article 2 of Council Regulation (EC) No 847/96⁽¹⁰⁾, the stocks that are subject to the various measures referred to therein should be identified.
- (8) Where a TAC relating to a stock is allocated to one Member State only, it is appropriate to empower that Member State in accordance with Article 2(1) of the Treaty to determine the level of such TAC. Provisions should be made to ensure that, when fixing that TAC level, the Member State concerned acts in a manner fully consistent with the principles and rules of the Common Fisheries Policy.
- (9) It is necessary to establish the fishing effort ceilings for 2014 in accordance with Article 8 of Regulation (EC) No 2166/2005, Article 5 of Regulation (EC) No 509/2007, Article 9 of Regulation (EC) No 676/2007, Articles 11 and 12 of Regulation (EC) No 1342/2008 and Articles 5 and 9 of Regulation (EC) No 302/2009, while taking into account Council Regulation (EC) No 754/2009⁽¹¹⁾.
- (10) In the light of the most recent scientific advice from International Council for the Exploration of the Sea (ICES) and in accordance with the international commitments in the context of the North East Atlantic Fisheries Convention (NEAFC), it is necessary to limit the fishing effort on certain deep-sea species.
- (11) For certain species, such as certain species of sharks, even a limited fishing activity could result in a serious risk to their conservation. Fishing opportunities for such species should therefore be fully restricted through a general prohibition on fishing those species.
- (12) The use of fishing opportunities available to Union vessels set out in this Regulation is subject to Council Regulation (EC) No 1224/2009⁽¹²⁾, and in particular to Articles 33 and 34 of that Regulation, concerning the recording of catches and fishing effort and the notification of data on the exhaustion of fishing opportunities. It is therefore necessary to specify the codes to be used by Member States when sending data to the Commission relating to landings of stocks subject to this Regulation.
- (13) For certain TACs Member States should be allowed to grant additional allocations for vessels participating in trials on fully documented fisheries. The aim of those trials is to test a catch-quota system, i.e. a system where all catches should be landed and counted against quotas in order to avoid discards and the waste of otherwise usable fish resources they entail. Uncontrolled discards of fish are a threat to the long term sustainability of fish as a public good and thus to the Common Fisheries Policy objectives. By contrast,

catch-quota systems inherently present the fishers with an incentive to optimise the catch selectivity of their operations. In order to achieve a rational management of discards, a fully documented fishery should cover every operation at sea, rather than what is landed at port. The conditions for Member States to grant such additional allocations should therefore include an obligation to ensure the use of close circuit television cameras (CCTV) associated to a system of sensors (jointly referred to as "CCTV system"). This should enable the recording, in detail, of all retained and discarded parts of catches. A system based on human observers operating in real time on board would be less efficient, more costly, and less reliable. Consequently, the use of CCTV systems is, at this time, a prerequisite for the achievement of discard reduction schemes such as fully documented fisheries. In the use of such system, the requirements of Directive 95/46/EC of the European Parliament and of the Council⁽¹³⁾ should be complied with.

- (14) In order to ensure that trials of fully documented fisheries can effectively evaluate the potential of catch-quota systems to control the absolute fishing mortality of the stocks concerned, it is necessary for all fish caught in those trials, including those under minimum landing size, to be counted against the total allocation assigned to the participating vessel, and for fishing operations to cease when that total allocation has been fully utilised by that vessel. It is also appropriate to allow transfers of allocations between vessels participating in the fully documented fisheries trials and non-participating vessels provided that it can be demonstrated that discards by nonparticipating vessels do not increase.
- (15) In November 2013, STECF assessed positively the rebuilding management plan proposed by the Pelagic Regional Advisory Council (PELRAC) for the stock of herring in ICES VIaS, VIIb and VIIc. The distribution of this herring stock overlaps with that of its northern neighbouring stock in a mixing zone located between 56° N and 57° 30' N within ICES VIa. In order to ensure the correct assessment of these two stocks as regards their conservation state and to control the fishing mortality inflicted on each of them, it is necessary to exclude all catches taken in the mixing zone.
- (16) It is appropriate, following advice from the ICES, to maintain and revise a system to manage sandeel in Union waters of ICES divisions IIa and IIIa and ICES subarea IV. Given that the ICES scientific advice is expected to become available only in February 2014, it is appropriate to set the TAC and quotas provisionally at zero until such advice is released.
- (17) Since there is no scientific evidence that the TAC areas for pollack correspond to distinct biological stocks and the distribution of this species is continuous from the North of the British Isles to the South of the Iberian Peninsula, it is appropriate, in order to guarantee full use of fishing opportunities, to allow for the implementation of a flexible arrangement between some of these TAC areas. In the same vein, it is appropriate to allow a higher degree of flexibility arrangements between some management areas in respect of certain stocks whose distribution extends over several management areas and where the same biological stocks are concerned.

- (18) In accordance with the procedure provided for in the agreements or protocols on fisheries relations with Norway⁽¹⁴⁾, the Faroe Islands⁽¹⁵⁾ and Iceland⁽¹⁶⁾, the Union has held consultations on fishing rights with those partners. The consultations with Norway and the Faroe Islands on arrangements for 2014 have not been finalised. In order to avoid the interruption of Union fishing activities, whilst allowing for the necessary flexibility for the conclusion of those arrangements early in 2014, it is appropriate to establish the fishing opportunities for stocks subject to those arrangements on a provisional basis. It has not been possible to conclude consultations with Iceland on fisheries arrangements for 2014. In accordance with the procedure provided for in the agreement and protocol on fisheries relations with Greenland⁽¹⁷⁾, the Joint Committee has established the concrete level of fishing opportunities available for the Union in Greenland waters in 2014.
- (19) At its Annual Meeting in 2013, the International Commission for the Conservation of Atlantic Tunas (ICCAT) adopted a one year extension of the existing TAC and quotas for bluefin tuna, and confirmed TACs and quotas for North-Atlantic swordfish, Southern-Atlantic swordfish and North-Atlantic Albacore at the current level for the 2014-2016 period. As a result, the Union quota for these stocks remains the same as in 2013. Although the TAC of Southern-Atlantic albacore was also maintained at the current level for the 2014-2016 period, individual quotas of Contracting Parties, including the Union, were slightly reduced in order to grant a quota to another Contracting Party. All these measures should be implemented in the law of the Union.
- (20) Pursuant to the accession of the Republic of Croatia to the European Union in July 2013, provisions on fishing opportunities for Croatia are included in this Regulation.
- (21) At its Annual Meeting in 2013, the Parties to the Commission for the Conservation of Antarctic Marine Living Resources (CCAMLR) adopted catch limits for both target and by-catch species. Those measures should be implemented in the law of the Union.
- (22) At its Annual Meeting in 2013, the Indian Ocean Tuna Commission (IOTC) adopted a resolution aiming at the protection of oceanic whitetip sharks and applicable to fishing vessels on the IOTC Record of Authorised Vessels by prohibiting, as an interim pilot measure, to retain on board, tranship, land or store any part or whole carcass of oceanic whitetip shark. The resolution provides for an exception for artisanal fisheries, namely fishing vessels engaged in fishing operations within the Exclusive Economic Zones of the Member State whose flag they fly.
- (23) The second Annual Meeting of the South Pacific Regional Fisheries Management Organisation (SPRFMO) will be held from 27 to 31 January 2014. Until such Annual Meeting is held, it is appropriate that the current measures remain in place provisionally and that the TAC for jack mackerel in the SPRFMO Convention Area is provisionally established at the same level as in 2013.
- (24) At its 84th Annual Meeting in 2013, the Inter-American Tropical Tuna Commission (IATTC) maintained its conservation measures for yellowfin tuna, bigeye tuna and skipjack tuna. IATTC also maintained its resolution on the conservation of oceanic

whitetip sharks. Those measures should continue to be implemented in the law of the Union.

- (25) At its Annual Meeting in 2013, the South East Atlantic Fisheries Organisation (SEAFO) adopted a recommendation for new bi-annual TACs for Patagonian toothfish and deep-sea red crab for 2014 and 2015, the existing TACs for orange roughy and alfonsinos agreed for 2013 and 2014 at its annual meeting in 2012 remained in force. The currently applicable measures on allocation of fishing opportunities adopted by SEAFO should be implemented in the law of the Union.
- (26) The 10th Annual Meeting of the Western and Central Pacific Fisheries Commission (WCPFC) in 2013 modified its measures regarding fishing opportunities by setting a total amount of days that can be fished in the high seas and by adapting the closure concerning aggregation devices (FAD) fishing. The revision of the measure of FAD fishing requires that the Union as a Contracting Party to WCPFC decides on one of two available options, either to confirm the current period of FAD fishing closure or to opt for a reduction of FAD sets. Until such a decision is taken, the currently applicable closure adopted by the WCFPC should continue to be implemented in the law of the Union.
- (27) At its Annual Meeting in 2013, the Parties to the Convention on the Conservation and Management of Pollock resources in the central Bering Sea did not modify its measures regarding fishing opportunities. Those measures should be implemented in the law of the Union.
- (28) At its 35th Annual Meeting in 2013, the Northwest Atlantic Fisheries Organisation (NAFO) adopted a number of fishing opportunities for 2014 of certain stocks in Subareas 1-4 of the NAFO Convention Area. In that context, NAFO adopted a procedure for increasing the TAC for white hake in NAFO Subdivision 3NO fixed for 2014, if certain conditions related to the situation of this stock are met. A Contracting Party to NAFO may notify to the Executive Secretary of NAFO that higher than normal catches per unit of effort have been observed for the stock of white hake in NAFO Subdivision 3NO. If the in-year 2014 TAC increase is confirmed by a positive vote within NAFO, it should be implemented into the law of the Union and the quotas of the Member States concerned should be increased.
- (29) Certain international measures which create or restrict fishing opportunities for the Union are adopted by the relevant Regional Fisheries Management Organisations (RFMOs) at the end of the year and become applicable before the entry into force of this Regulation. It is therefore necessary for the provisions that implement such measures in the law of the Union to apply retroactively. In particular, since the fishing season in CCAMLR Convention Area runs from 1 December to 30 November, and thus certain fishing opportunities or prohibitions in the CCAMLR Convention Area are laid down for a period of time starting from 1 December 2013, it is appropriate that the relevant provisions of this Regulation apply from that date. Such retroactive application will be without prejudice to the principle of legitimate expectations as CCAMLR members are forbidden to fish in the CCAMLR Convention Area without authorisation.

- (30) In accordance with the declaration by the Union addressed to the Bolivarian Republic of Venezuela on the granting of fishing opportunities in EU waters to fishing vessels flying the flag of Bolivarian Republic of Venezuela in the exclusive economic zone off the coast of French Guyana⁽¹⁸⁾, it is necessary to fix the fishing opportunities for snappers available to Venezuela in Union waters.
- (31) In order to ensure uniform conditions for granting an individual Member State an authorisation to benefit from the system of managing its fishing effort allocations in accordance with a kilowatt days system, implementing powers should be conferred on the Commission.
- (32) In order to ensure uniform conditions for the implementation of this Regulation, implementing powers should be conferred on the Commission relating to the granting of additional days at sea for permanent cessation of fishing activities and for enhanced scientific observer coverage as well as to establish the formats of spreadsheet for the collection and transmission of information concerning transfer of days at sea between fishing vessels flying the flag of a Member State. Those powers should be exercised in accordance with Regulation (EU) No 182/2011⁽¹⁹⁾.
- (33) In order to avoid the interruption of fishing activities and to ensure the livelihood of the fishermen of the Union, this Regulation should apply from 1 January 2014, except for the provisions concerning fishing effort limits, which should apply from 1 February 2014, and certain provisions in particular regions, which should have a specific date of application. For reasons of urgency, this Regulation should enter into force immediately after its publication.
- (34) Fishing opportunities should be used in full compliance with the applicable law of the Union,

HAS ADOPTED THIS REGULATION:



GENERAL PROVISIONS



Subject matter

1 This Regulation fixes the fishing opportunities available in Union waters and, to Union vessels, in certain non-Union waters for certain fish stocks and groups of fish stocks.

- 2 The fishing opportunities referred to in paragraph 1 include:
 - a catch limits for the year 2014 and, where specified in this Regulation, for the year 2015;
 - b fishing effort limits for the period from 1 February 2014 to 31 January 2015;
 - c fishing opportunities for the period from 1 December 2013 to 30 November 2014 for certain stocks in the CCAMLR Convention Area;

d fishing opportunities for the periods set out in Article 32 for certain stocks in the IATTC Convention Area for the year 2014 and, where specified in this Regulation, for the year 2015.

^{F1}3

Textual Amendments

F1 Deleted by Council Regulation (EU) No 432/2014 of 22 April 2014 amending Regulation (EU) No 43/2014 as regards certain fishing opportunities.



This Regulation shall apply to the following vessels:

- (a) Union vessels;
- (b) third-country vessels in Union waters.



Definitions

For the purposes of this Regulation the following definitions shall apply:

- (a) 'Union vessel' means a fishing vessel flying the flag of a Member State and registered in the Union;
- (b) 'third-country vessel' means a fishing vessel flying the flag of, and registered in, a third country;
- (c) 'Union waters' means waters under the sovereignty or jurisdiction of the Member States with the exception of waters adjacent to the overseas countries and territories listed in Annex II to the Treaty;
- (d) 'international waters' means waters falling outside the sovereignty or jurisdiction of any State;
- (e) 'total allowable catch' (TAC) means the quantity that can be taken and landed from each fish stock each year;
- (f) 'quota' means a proportion of the TAC allocated to the Union or a Member State;
- (g) 'analytical assessments' means a quantitative evaluation of trends in a given stock, based on data about the stock's biology and exploitation, which scientific review has indicated to be of sufficient quality to provide scientific advice on options for future catches.
- (h) 'mesh size' means the mesh size of fishing nets as determined in accordance with Commission Regulation (EC) No 517/2008⁽²⁰⁾;
- (i) 'Union fishing fleet register' means the register set up by the Commission in accordance with Article 24(3) of Regulation (EU) No 1380/2013;

(j) 'fishing logbook' means the logbook referred to in Article 14 of Regulation (EC) No 1224/2009;



Fishing zones

For the purposes of this Regulation the following zone definitions shall apply:

- (a) ICES (International Council for the Exploration of the Sea) zones are the geographical areas specified in Annex III to Regulation (EC) No 218/2009⁽²¹⁾;
- (b) 'Skagerrak' means the geographical area bounded on the west by a line drawn from the Hanstholm lighthouse to the Lindesnes lighthouse and on the south by a line drawn from the Skagen lighthouse to the Tistlarna lighthouse and from this point to the nearest point on the Swedish coast;
- (c) 'Kattegat' means the geographical area bounded on the north by a line drawn from the Skagen lighthouse to the Tistlarna lighthouse and from this point to the nearest point on the Swedish coast and on the south by a line drawn from Hasenøre to Gnibens Spids, from Korshage to Spodsbjerg and from Gilbjerg Hoved to Kullen;
- (d) 'Functional Unit 16 of ICES subarea VII' means the geographical area bounded by rhumb lines sequentially joining the following positions:
 - 53° 30′ N 15° 00′ W,
 - 53° 30′ N 11° 00′ W,
 - 51° 30′ N 11° 00′ W,
 - 51° 30′ N 13° 00′ W,
 - 51° 00′ N 13° 00′ W,
 - 51° 00' N 15° 00' W,
 - 53° 30′ N 15° 00′ W;
- (e) 'Gulf of Cádiz' means the geographical area of ICES division IXa east of longitude 7° 23' 48" W;
- (f) CECAF (Committee for Eastern Central Atlantic Fisheries) areas are the geographical areas specified in Annex II to Regulation (EC) No 216/2009 of the European Parliament and of the Council⁽²²⁾;
- (g) NAFO (Northwest Atlantic Fisheries Organisation) areas are the geographical areas specified in Annex III to Regulation (EC) No 217/2009 of the European Parliament and of the Council⁽²³⁾;
- (h) 'SEAFO (South East Atlantic Fisheries Organisation) Convention Area' is the geographical area defined in the Convention on the Conservation and Management of Fishery Resources in the South-East Atlantic Ocean⁽²⁴⁾;
- (i) 'ICCAT (International Commission for the Conservation of Atlantic Tunas) Convention Area' is the geographical area defined in the International Convention for the Conservation of Atlantic Tunas⁽²⁵⁾;
- (j) 'CCAMLR (Commission for the Conservation of Antarctic Marine Living Resources) Convention Area' is the geographical area defined in point (a) of Article 2 of Regulation (EC) No 601/2004⁽²⁶⁾;

- (k) 'IATTC (Inter–American Tropical Tuna Commission) Convention Area' is the geographical area defined in the Convention for the Strengthening of the Inter-American Tropical Tuna Commission established by the 1949 Convention between the United States of America and the Republic of Costa Rica ("the Antigua Convention")⁽²⁷⁾;
- (1) 'IOTC (Indian Ocean Tuna Commission) Convention Area' is the geographical area defined in the Agreement for the establishment of the Indian Ocean Tuna Commission⁽²⁸⁾;
- (m) 'SPRFMO (South Pacific Regional Fisheries Management Organisation) Convention Area' is the high seas geographical area south of 10° N, north of the CCAMLR Convention Area, east of the SIOFA Convention Area as defined in the Southern Indian Ocean Fisheries Agreement⁽²⁹⁾, and west of the areas of fisheries jurisdictions of South American States;
- (n) 'the WCPFC (Western and Central Pacific Fisheries Commission) Convention Area' is the geographical area defined in the Convention on the Conservation and Management of Highly Migratory Fish Stocks in the Western and Central Pacific Ocean⁽³⁰⁾;
- (o) 'high seas of the Bering Sea' is the geographical area of the high seas of the Bering Sea beyond 200 nautical miles from the baselines from which the breadth of the territorial sea of the coastal States of the Bering Sea is measured.
- (p) 'overlap area between IATTC and WCPFC' is the geographical area defined by the following limits:
 - longitude 150° W,
 - longitude 130° W,
 - latitude 4° S.
 - latitude 50° S.

TITLE II U.K.

FISHING OPPORTUNITIES FOR UNION VESSELS



General provisions

Article 5 U.K.

TACs and allocations

1 The TACs for Union vessels in Union waters or certain non-Union waters and the allocation of such TACs among Member States, and the conditions functionally linked thereto, where appropriate, are set out in Annex I.

2 Union vessels are authorised to make catches, within the TACs set out in Annex I, in waters falling within the fisheries jurisdiction of the Faroe Islands, Greenland, Iceland and Norway, and the fishing zone around Jan Mayen, subject to the condition set out in Article 14 of and Annex III to this Regulation and in Regulation (EC) No 1006/2008⁽³¹⁾ and its implementing provisions.

3 For the purposes of the special condition laid down in Annex IA for the stock of sandeel in Union waters of ICES zones IIa, IIIa and IV, the management areas defined in Annex IID shall apply.



TACs to be determined by Member States

1 The TACs for certain fish stocks shall be determined by the Member State concerned. Those stocks are identified in Annex I.

- 2 The TACs to be determined by a Member State shall:
 - a be consistent with the principles and rules of the Common Fisheries Policy, in particular the principle of sustainable exploitation of the stock; and
 - b result:
 - (i) if analytical assessments are available, in the exploitation of the stock consistent with maximum sustainable yield from 2015 onwards, with as high a probability as possible;
 - (ii) if analytical assessments are unavailable or incomplete, in the exploitation of the stock consistent with the precautionary approach to fisheries management.

3 By 15 March 2014, each Member State concerned shall submit to the Commission the following information:

- a the TACs adopted;
- b the data collected and assessed by the Member State concerned on which the TACs adopted are based;
- c details on how the TACs adopted comply with paragraph 2.

Article 7 U.K.

Conditions for landing catches and by-catches

Fish from stocks for which TACs are established shall be retained on board or landed only if:

- (a) the catches have been taken by vessels flying the flag of a Member State having a quota and that quota is not exhausted; or
- (b) the catches consist of a share in a Union quota which has not been allocated by quota among Member States, and that Union quota has not been exhausted.



Fishing effort limits

From 1 February 2014 to 31 January 2015, the following fishing effort measures shall apply:

(a) Annex IIA for the management of certain cod, sole, and plaice stocks in the Kattegat, the Skagerrak, that part of ICES division IIIa not covered by the Skagerrak and the

Kattegat, ICES subarea IV and ICES divisions VIa, VIIa and VIId and Union waters of ICES divisions IIa and Vb;

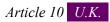
- (b) Annex IIB for the recovery of hake and Norway lobster in ICES divisions VIIIc and IXa, with the exception of the Gulf of Cádiz;
- (c) Annex IIC for the management of the sole stock in ICES division VIIe.

Article 9 U.K.

Catch and effort limits for deep-sea fisheries

1 Article 3(1) of Regulation (EC) No $2347/2002^{(32)}$ establishing the requirement of holding a deep-sea fishing permit shall apply to Greenland halibut. The catching, retaining on board, transhipping and landing of Greenland halibut shall be subject to the conditions referred to in that Article.

2 Member States shall ensure that for 2014 the fishing effort levels, measured in kilowatt days absent from port, by vessels holding deep-sea fishing permits referred to in Article 3(1) of Regulation (EC) No 2347/2002, do not exceed 65 % of the average annual fishing effort deployed by the vessels of the Member State concerned in 2003 on trips when deep-sea fishing permits were held or deep-sea species, as listed in Annexes I and II to that Regulation, were caught. This paragraph shall apply only to fishing trips on which more than 100 kg of deep-sea species, other than greater silver smelt, were caught.



Special provisions on allocations of fishing opportunities

1 The allocation of fishing opportunities among Member States as set out in this Regulation shall be without prejudice to:

- a exchanges made pursuant to Article 16(8) of Regulation (EU) No 1380/2013;
- b deductions and reallocations made pursuant to Article 37 of Regulation (EC) No 1224/2009;
- c reallocations made pursuant to Article 10(4) of Regulation (EC) No 1006/2008;
- d additional landings allowed under Article 3 of Regulation (EC) No 847/96;
- e quantities withheld in accordance with Article 4 of Regulation (EC) No 847/96;
- f deductions made pursuant to Articles 105, 106 and 107 of Regulation (EC) No 1224/2009;
- g quota transfers and exchanges pursuant to Article 20 of this Regulation.

2 Except where otherwise specified in Annex I to this Regulation, Article 3 of Regulation (EC) No 847/96 shall apply to stocks subject to precautionary TAC and Article 3(2) and (3) and Article 4 of that Regulation shall apply to stocks subject to analytical TAC.

Article 11 U.K.

Closed fishing seasons

1 It shall be prohibited to fish or retain on board any of the following species in the Porcupine Bank during the period from 1 May to 31 May 2014: cod, megrims, anglerfish,

haddock, whiting, hake, Norway lobster, plaice, pollack, saithe, skates and rays, common sole, tusk, blue ling, ling and spurdog.

For the purposes of this paragraph, the Porcupine Bank shall comprise the geographical area bounded by rhumb lines sequentially joining the following positions:

Point	Latitude	Longitude
1	52° 27′ N	12° 19′ W
2	52° 40′ N	12° 30′ W
3	52° 47′ N	12° 39,600′ W
4	52° 47′ N	12° 56′ W
5	52° 13,5′ N	13° 53,830′ W
6	51° 22′ N	14° 24′ W
7	51° 22′ N	14° 03′ W
8	52° 10′ N	13° 25′ W
9	52° 32′ N	13° 07,500′ W
10	52° 43′ N	12° 55′ W
11	52° 43′ N	12° 43′ W
12	52° 38,800′ N	12° 37′ W
13	52° 27′ N	12° 23′ W
14	52° 27′ N	12° 19′ W

By way of derogation from the first subparagraph, transit through the Porcupine Bank while carrying on board the species referred to in that paragraph, shall be permitted in accordance with Article 50(3), (4) and (5) of Regulation (EC) No 1224/2009.

2 Commercial fishing for sandeel with demersal trawl, seine or similar towed gears with a mesh size of less than 16 mm shall be prohibited in ICES divisions IIa, IIIa and ICES subarea IV from 1 January to 31 March 2014 and from 1 August to 31 December 2014.

The prohibition set out in the first subparagraph shall also apply to third-country vessels authorised to fish for sandeel in Union waters of ICES subarea IV unless otherwise specified.

Article 12 U.K.

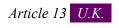
Prohibitions

1 It shall be prohibited for Union vessels to fish for, to retain on board, to tranship or to land the following species:

- a basking shark (*Cetorhinus maximus*) and white shark (*Carcharodon carcharias*) in all waters;
- b porbeagle (*Lamna nasus*) in all waters, except where it is otherwise provided in Annex IA;
- c angel shark (Squatina squatina) in Union waters;

- d common skate (*Dipturus batis*) complex (*Dipturus* cf. *flossada* and *Dipturus* cf. *intermedia*) in Union waters of ICES division IIa and ICES subareas III, IV, VI, VII, VIII, IX and X;
- e undulate ray (*Raja undulata*) in Union waters of ICES subareas VI, IX and X and white skate (*Raja alba*) in Union waters of ICES subareas VI, VII, VIII, IX and X;
- f guitarfishes (*Rhinobatidae*) in Union waters of ICES subareas I, II, III, IV, V, VI, VII, VIII, IX, X and XII;
- g giant manta ray (Manta birostris) in all waters.

2 When accidentally caught, species referred to in paragraph 1 shall not be harmed. Specimens shall be promptly released.



Data transmission

When, pursuant to Articles 33 and 34 of Regulation (EC) No 1224/2009, Member States submit to the Commission data relating to landings of quantities of stocks caught, they shall use the stock codes set out in Annex I to this Regulation.

CHAPTER II U.K.

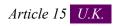
Additional allocations for vessels participating in trials on fully documented fisheries

Article 14 U.K.

Additional allocations

1 For certain stocks, a Member State may grant an additional allocation to vessels flying its flag and participating in trials on fully documented fisheries. Those stocks are identified in Annex I.

2 The additional allocation referred to in paragraph 1 shall not exceed the overall limit set out in Annex I as a percentage of the quota allocated to that Member State.



Conditions for additional allocations

1 The additional allocation referred to in Article 14 shall comply with the following conditions:

- a the vessel makes use of close circuit television cameras (CCTV) associated to a system of sensors (jointly referred to as "the CCTV system") to record all on board fishing and processing activities;
- b the additional allocation granted to an individual vessel that participates in trials on fully documented fisheries shall not exceed any of the following limits:
 - (i) 75 % of the discards of the stock, as estimated by the relevant Member State, produced by the type of vessel to which the individual vessel that has been granted the additional allocation belongs.

- (ii) 30 % of the vessel's individual allocation prior to participating in the trials.
- c all catches by the vessel from the stock subject to the additional allocation, including fish that are under minimum landing size as defined in Annex XII of Council Regulation (EC) No 850/98⁽³³⁾, shall be counted against the individual allocation of the vessel, as resulting from any additional allocation granted under Article 14.
- d once the individual allocation for any stock subject to the additional allocation has been fully utilised by a vessel, the vessel in question must cease all fishing activity in the relevant TAC area.
- e in respect of the stocks for which this Article may be used, the Member States may allow transfers of the individual allocation or any part thereof from vessels not participating in trials on fully documented fisheries to vessels participating in those trials provided that it can be demonstrated that discards by the non-participating vessels do not increase.

2 Notwithstanding paragraph 1(b)(i), a Member State may exceptionally grant to a vessel flying its flag an additional allocation exceeding 75 % of the estimated discards of the stock produced by the type of vessel to which the individual vessel that has been granted the additional allocation belongs, provided that:

- a the rate of stock discards, as estimated for the relevant type of vessel, is less than 10 %;
- b the inclusion of that type of vessel is important to evaluate the potential of the CCTV system for control purposes;
- c an overall limit of 75 % of the estimated stock discards produced by all vessels participating in the trials is not exceeded.

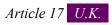
3 Prior to granting the additional allocation referred to in Article 14, a Member State shall submit the following information to the Commission:

- a the list of vessels flying its flag and participating in trials on fully documented fisheries;
- b the specifications of the remote electronic monitoring equipment installed on board those vessels;
- c the capacity, type and specification of gears used by those vessels;
- d the estimated discards for each type of vessel participating in the trials;
- e the amount of catches of the stock subject to the relevant TAC made in 2013 by the vessels participating in the trials.

Article 16 U.K.

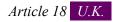
Processing of personal data

To the extent that the recordings obtained in accordance with Article 15(1)(a) involve the processing of personal data within the meaning of Directive 95/46/EC, that Directive shall apply to the processing of such data.



Withdrawal of additional allocations

Where a Member State detects that a vessel participating in trials on fully documented fisheries fails to comply with the conditions set out in Article 15, it shall immediately withdraw the additional allocation granted to that vessel and exclude it from participation in those trials for the remainder of the year 2014.



Scientific review of discard assessments

The Commission may request any Member State that avails itself of this Chapter to submit its assessment of the discards produced per type of vessel to a scientific advisory body for review, in order to monitor the implementation of the requirement set out in Article 15(1)(b)(i). In the absence of an assessment confirming such discards, the Member State concerned shall take any appropriate measure to ensure compliance with that requirement and shall inform the Commission thereof.

[^{F2}Article 18a U.K.

Flexibility in the fixing of fishing opportunities of certain stocks

This Article shall apply to the following stocks:

- a haddock in zone IV, Union waters of IIa;
- b blue whiting in Union and international waters of I, II, III, IV, V, VI, VII, VIIIa, VIIIb, VIIId, VIIIe, XII and XIV;
- c mackerel in zones IIIa and IV; Union waters of IIa, IIIb, IIIc and IIId;
- d mackerel in areas VI, VII, VIIIa, VIIIb, VIIId and VIIIe; Union and international waters of Vb; international waters of IIa, XII and XIV;
- e mackerel in zones VIIIc, IX and X; Union waters of CECAF 34.1.1;
- f mackerel in Norwegian waters of IIa and IVa;
- g herring in Union, Norwegian and international waters of I and II.
- h saithe in the North Sea;
- i plaice in the North Sea;
- j herring in the North Sea north of 53° N;
- k herring in areas IVc and VIId;
- l haddock in area IIIa^{[F3};]
- [herring in zones VIIa, VIIg, VIIh, VIIj and VIIk;
- F4 n

1

- n horse mackerel in Union waters of IIa, IVa, VI, VIIa-c, VIIe-k, VIIIa, VIIIb, VIIId and VIIIe; in Union and international waters of Vb; in international waters of XII and XIV[^{F5};]]
- [northern prawn in area IIIa.]

15

Г ^{F6}0

2 For any of the stocks identified in paragraph 1, a Member State may opt to increase its initial set in Annex I quota by up to 10%. The Member State concerned shall notify its decision to the Commission in writing. Upon such notification, the increased quota shall be considered as the quota allocated to that Member State for 2014.

3 Any quantities used in 2014 under such increased quota, that exceed the initial quota, shall be deducted on a tonne-for-tonne basis for the purpose of calculating the quota of the Member State concerned for the relevant stock for 2015.

Changes to legislation: There are outstanding changes not yet made to Council Regulation (EU)
No 43/2014. Any changes that have already been made to the legislation appear in the content
and are referenced with annotations. (See end of Document for details) View outstanding changes

4 Any quantities not used under the initial quota up to 10 % of that quota shall be added for the purpose of calculating the quota of the Member State concerned for the relevant stock for 2015.

5 Any quantities transferred to other Member States pursuant to Article 16(8) of Regulation (EU) No 1380/2013 as well as any quantities deducted pursuant to Articles 37, 105 and 107 of Regulation (EC) No 1224/2009 shall be taken into account for the purpose of establishing quantities used and quantities not used under paragraphs 3 and 4 of this Article.

6 Where a Member States has used the option in paragraph 2 of this Article in respect of a particular stock, Articles 3 and 4 of Regulation (EC) No 847/96 shall not apply to such stock in respect of that Member State.

[By way of derogation from paragraph 4, the percentage of 10 % shall be increased $b\sqrt[4]{}$ an additional 15 % in respect of stocks referred to in paragraph 1(c), (d), (f), (g), (j), (k), (m) and (n).]]

Textual Amendments

- **F2** Inserted by Council Regulation (EU) No 432/2014 of 22 April 2014 amending Regulation (EU) No 43/2014 as regards certain fishing opportunities.
- **F3** Substituted by Council Regulation (EU) No 1221/2014 of 10 November 2014 fixing for 2015 the fishing opportunities for certain fish stocks and groups of fish stocks applicable in the Baltic Sea and amending Regulations (EU) No 43/2014 and (EU) No 1180/2013.
- **F4** Inserted by Council Regulation (EU) No 1221/2014 of 10 November 2014 fixing for 2015 the fishing opportunities for certain fish stocks and groups of fish stocks applicable in the Baltic Sea and amending Regulations (EU) No 43/2014 and (EU) No 1180/2013.
- **F5** Substituted by Council Regulation (EU) 2015/104 of 19 January 2015 fixing for 2015 the fishing opportunities for certain fish stocks and groups of fish stocks, applicable in Union waters and, for Union vessels, in certain non-Union waters, amending Regulation (EU) No 43/2014 and repealing Regulation (EU) No 779/2014.
- **F6** Inserted by Council Regulation (EU) 2015/104 of 19 January 2015 fixing for 2015 the fishing opportunities for certain fish stocks and groups of fish stocks, applicable in Union waters and, for Union vessels, in certain non-Union waters, amending Regulation (EU) No 43/2014 and repealing Regulation (EU) No 779/2014.

CHAPTER III U.K.

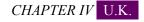
Fishing authorisations in third-country waters

Article 19 U.K.

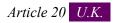
Fishing authorisations

1 The maximum number of fishing authorisations for Union vessels fishing in waters of a third country is set out in Annex III.

2 Where one Member State transfers quota to another Member State ("swap") in the fishing areas set out in Annex III on the basis of Article 16(8) of Regulation (EU) No 1380/2013, the transfer shall include an appropriate transfer of fishing authorisations and shall be notified to the Commission. However, the total number of fishing authorisations for each fishing area, as set out in Annex III, shall not be exceeded.



Fishing opportunities in waters of regional fisheries management organisations



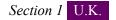
Quota transfers and exchanges

1 Where, under the rules of a regional fisheries management organisation ("RFMO"), quota transfers or exchanges between the Contracting Parties to the RFMO are permitted, a Member State ("the Member State concerned") may discuss with a Contracting Party to the RFMO and, as appropriate, establish a possible outline of an intended quota transfer or exchange.

2 Upon notification to the Commission by the Member State concerned, the Commission may endorse the outline of the intended quota transfer or exchange that the Member State has discussed with the relevant Contracting Party to the RFMO. Thereupon, the Commission shall exchange, without undue delay, the consent to be bound by such quota transfer or exchange with the relevant Contracting Party to the RFMO. The Commission shall then give notification of the agreed quota transfer or exchange to the secretariat of the RFMO in accordance with the rules of that organisation.

3 The Commission shall inform the Member States of the agreed quota transfer or exchange.

4 The fishing opportunities received from or transferred to the relevant Contracting Party to the RFMO under the quota transfer or exchange shall be deemed to be quotas allocated to, or deducted from, the allocation of the Member State concerned, as of the moment that the quota transfer or exchange takes effect in accordance with the terms of the agreement reached with the relevant Contracting Party to the RFMO or in accordance with the rules of the relevant RFMO, as appropriate. Such allocation shall not change the existing distribution key for the purpose of allocating fishing opportunities among Member States in accordance with the principle of relative stability of fishing activities.



ICCAT Convention Area

Article 21 U.K.

Fishing, farming and fattening capacity limitations for bluefin tuna

1 The number of Union bait boats and trolling boats authorised to fish actively for bluefin tuna between 8 kg/75 cm and 30 kg/115 cm in the Eastern Atlantic shall be limited as set out in point 1 of Annex IV.

2 The number of Union coastal artisanal fishing vessels authorised to fish actively for bluefin tuna between 8 kg/75 cm and 30 kg/115 cm in the Mediterranean shall be limited as set out in point 2 of Annex IV.

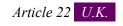
Council Regulation (EU) No 43/2014 of 20 January 2014 fixing for 2014 the		
TITLE II CHAPTER IV Section 2		
Document Generated: 2024-06-09		
and an outstanding changes not not made to Council Deculation (EU)		

3 The number of Union vessels fishing for bluefin tuna in the Adriatic Sea for farming purposes authorised to fish actively for bluefin tuna between 8 kg/75 cm and 30 kg/115 cm shall be limited as set out in point 3 of Annex IV.

4 The number and total capacity in gross tonnage of fishing vessels authorised to fish for, retain on board, tranship, transport, or land bluefin tuna in the eastern Atlantic and Mediterranean shall be limited as set out in point 4 of Annex IV.

5 The number of traps engaged in the eastern Atlantic and Mediterranean bluefin tuna fishery shall be limited as set out in point 5 of Annex IV.

6 The bluefin tuna farming capacity, the fattening capacity and the maximum input of wild caught bluefin tuna allocated to the farms in the eastern Atlantic and Mediterranean shall be limited as set out in point 6 of Annex IV.



Recreational and sport fisheries

Member States shall allocate a specific quota of bluefin tuna for recreational and sport fisheries from their quotas allocated in Annex ID.



1 Retaining on board, transhipping or landing any part or whole carcass of bigeye thresher sharks (*Alopias superciliosus*) in any fishery shall be prohibited.

2 It shall be prohibited to undertake a directed fishery for species of thresher sharks of the *Alopias* genus.

3 Retaining on board, transhipping or landing any part or whole carcass of hammerhead sharks of the *Sphyrnidae* family (except for the *Sphyrna tiburo*) in association with fisheries in the ICCAT Convention Area shall be prohibited.

4 Retaining on board, transhipping or landing any part or whole carcass of oceanic whitetip sharks (*Carcharhinus longimanus*) taken in any fishery shall be prohibited.

5 Retaining on board silky sharks (*Carcharhinus falciformis*) taken in any fishery shall be prohibited.

Section 2	U.K.

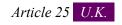
CCAMLR Convention Area

Article 24 U.K.

Prohibitions and catch limitations

1 Direct fishing of the species set out in Part A of Annex V, shall be prohibited in the zones and during the periods set out therein.

2 For exploratory fisheries, the TACs and by-catch limits set out in Part B of Annex V, shall apply in the subareas set out therein.



Exploratory fisheries

1 Only those Member States which are members of the CCAMLR Commission may participate in longline exploratory fisheries for Dissostichus spp. in FAO subareas 88.1 and 88.2 as well as in divisions 58.4.1, 58.4.2 and 58.4.3a outside areas of national jurisdiction in 2014. If such a Member State intends to participate in such fisheries, it shall notify the CCAMLR Secretariat in accordance with Articles 7 and 7a of Regulation (EC) No 601/2004 and in any case no later than 1 June 2014.

2 With regard to FAO subareas 88.1 and 88.2 as well as divisions 58.4.1,58.4.2 and 58.4.3a TACs and by-catch limits per subarea and division, and their distribution among Small Scale Research Units (SSRUs) within each of them, shall be as set out in Part B of Annex V. Fishing in any SSRU shall cease when the reported catch reaches the specified TAC, and the SSRU shall be closed to fishing for the remainder of the season.

3 Fishing shall take place over as large a geographical and bathymetric range as possible to obtain the information necessary to determine fishery potential and to avoid overconcentration of catch and fishing effort. However, fishing in FAO subareas 88.1 and 88.2 as well as in divisions 58.4.1, 58.4.2 and 58.4.3a shall be prohibited in depths less than 550 m.

Article 26 U.K.

Krill fishery during the 2014/2015 fishing season

1 Only those Member States which are members of the CCAMLR Commission may fish for krill (*Euphausia superba*) in the CCAMLR Convention Area during the 2014/2015 fishing season. If such a Member State intends to fish for krill in the CCAMLR Convention Area, it shall notify, no later than 1 June 2014, the CCAMLR Secretariat, in accordance with Article 5a of Regulation (EC) No 601/2004, and the Commission, using the format laid down in Part C of Annex V of this Regulation of its intention to fish for krill.

2 The notification referred to in paragraph 1 of this Article shall include the information provided for in Article 3 of Regulation (EC) No 601/2004 for each vessel to be authorised by the Member State to participate in the krill fishery.

3 A Member State intending to fish for krill in the CCAMLR Convention Area shall only notify its intention to do so in respect of authorised vessels either flying its flag at the time of the notification or flying the flag of another CCAMLR member that are expected, at the time the fishery takes place, to be flying the flag of that Member State.

4 Member States shall be entitled to authorise participation in a krill fishery by vessels other than those notified to CCAMLR Secretariat in accordance with paragraphs 1, 2 and 3 of this Article, if an authorised vessel is prevented from participation due to legitimate operational reasons or *force majeure*. In such circumstances the Member States concerned shall immediately inform the CCAMLR Secretariat and the Commission, providing:

a full details of the intended replacement vessel(s), including information provided for in Article 3 of Regulation (EC) No 601/2004;

20	Council Regulation (EU) No 43/2014 of 20 January 2014 fixing for 2014 the	
	TITLE II CHAPTER IV Section 3	
	Document Generated: 2024-06-09	
Changes to legislation: There are outstanding changes not yet made to Council Regulation (EU)		
No 43/2014. Any changes that have already been made to the legislation appear in the content		
	and are referenced with annotations. (See end of Document for details) View outstanding changes	

b a comprehensive account of the reasons justifying the replacement and any relevant supporting evidence or references.

5 Member States shall not authorise a vessel on any CCAMLR illegal, unreported and unregulated (IUU) Vessel List to participate in krill fisheries.

Section 3 U.K.

IOTC Convention Area

Article 27 U.K.

Limitation of fishing capacity of vessels fishing in the IOTC Convention Area

1 The maximum number of Union vessels fishing for tropical tunas in the IOTC Convention Area and the corresponding capacity in gross tonnage shall be as set out in point 1 of Annex VI.

2 The maximum number of Union vessels fishing for swordfish (*Xiphias gladius*) and albacore (*Thunnus alalunga*) in the IOTC Convention Area and the corresponding capacity in gross tonnage shall be as set out in point 2 of Annex VI.

3 Member States may re-allocate vessels assigned to one of the two fisheries referred to in paragraphs 1 and 2 to the other fishery, provided that they can demonstrate to the Commission that this change does not lead to an increase of fishing effort on the fish stocks involved.

4 Member States shall ensure that, where there is a proposed transfer of capacity to their fleet, vessels to be transferred are on the IOTC Record of Vessels or on the record of vessels of other tuna regional fisheries organisations. Furthermore, no vessels featuring on the list of vessels engaged in IUU fishing activities (IUU vessels) of any RFMO may be transferred.

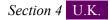
5 In order to take into account the implementation of the development plans submitted to the IOTC, Member States may only increase their fishing capacity beyond the ceilings referred to in paragraphs 1 and 2 within the limits set out in those plans.



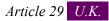
1 Retaining on board, transhipping or landing any part or whole carcass of thresher sharks of all the species of the *Alopiidae* family in any fishery shall be prohibited.

2 Retaining on board, transshipping or landing any part or whole carcass of oceanic whitetip sharks (*Carcharhinus longimanus*) in any fishery shall be prohibited, except for vessels under 24 metres overall length engaged solely in fishing operations within the Exclusive Economic Zone (EEZ) of the Member State whose flag they fly, and provided that their catch is destined solely for local consumption.

3 When accidentally caught, species referred to in paragraph 1 and 2 shall not be harmed. Specimens shall be promptly released.



SPRFMO Convention Area



Pelagic fisheries - capacity limitation

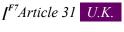
Member States having actively exercised pelagic fisheries activities in the SPRFMO Convention Area in 2007, 2008 or 2009 shall limit the total level of gross tonnage of vessels flying their flag and fishing for pelagic stocks in 2014 to the total Union level of 78 600 gross tonnage in that area.



Pelagic fisheries – TACs

1 Only Member States having actively exercised pelagic fisheries activities in the SPRFMO Convention Area in 2007, 2008 or 2009, as specified in Article 29, may fish for pelagic stocks in that area in accordance with the TACs set out in Annex IJ.

2 The fishing opportunities set out in Annex IJ may only be fished under the condition that Member States send to the Commission, in order to communicate them to the SPRFMO Secretariat, the list of vessels actively fishing or engaged in transhipment in the SPRFMO Convention Area, records from vessel monitoring systems (VMS), monthly catch reports and, where available, port calls at the latest by the fifth day of the following month.

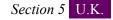


Bottom fisheries

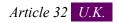
Member States with a track record in bottom fishing catch or effort in the SPRFMO Convention Area over the period from 1 January 2002 to 31 December 2006 shall limit their bottom fishing catch or effort in the Convention Area to those parts of the Convention Area where bottom fishing has occurred in that period and to a level that does not exceed the annual average levels of catches or effort parameters over the period from 1 January 2002 to 31 December 2006.]

Textual Amendments

F7 Substituted by Council Regulation (EU) No 432/2014 of 22 April 2014 amending Regulation (EU) No 43/2014 as regards certain fishing opportunities.



IATTC Convention Area



Purse-seine fisheries

1 The fishing by purse-seine vessels for yellowfin tuna (*Thunnus albacares*), bigeye tuna (*Thunnus obesus*) and skipjack tuna (*Katsuwonus pelamis*) shall be prohibited:

- a from 29 July to 28 September 2014 or from 18 November 2014 to 18 January 2015 in the area defined by the following limits:
 - the Pacific coastlines of the Americas,
 - longitude 150° W,
 - latitude 40° N.
 - latitude 40° S;
- b from 29 September to 29 October 2014 in the area defined by the following limits:
 - longitude 96° W,
 - longitude 110° W,
 - latitude 4° N,
 - latitude 3° S.

2 The Member States concerned shall notify the Commission of the selected period of closure referred to in paragraph 1 before 1 April 2014. All the purse-seine vessels of the Member States concerned shall stop purse-seine fishing in the areas defined in paragraph 1 during the selected period.

3 Purse-seine vessels fishing for tuna in the IATTC Convention Area shall retain on board and then land or tranship all yellowfin, bigeye and skipjack tuna caught.

- Paragraph 3 shall not apply in the following cases:
 - a where the fish is considered unfit for human consumption for reasons other than size; or
 - b during the final set of a trip when there may be insufficient well space remaining to accommodate all the tuna caught in that set.

5 It shall be prohibited to fish for oceanic whitetip sharks (*Carcharhinus longimanus*) in the IATTC Convention Area, and to retain on board, to tranship, to store, to offer to sell, to sell or to land any part or whole carcass of oceanic whitetip sharks in that area.

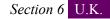
6 When accidentally caught, the species referred to in paragraph 5 shall not be harmed. Specimens shall be promptly released by vessel operators, who shall also:

- a record the number of releases with indication of status (dead or alive);
- [^{F7}b report the information specified in paragraph (a) to the Member State of which they are nationals. Member States shall transmit the information collected during the previous year to the Commission by 31 January 2014.]

Textual Amendments

4

F7 Substituted by Council Regulation (EU) No 432/2014 of 22 April 2014 amending Regulation (EU) No 43/2014 as regards certain fishing opportunities.



SEAFO Convention Area

Article 33 U.K.

Prohibition of fishing for deep water sharks

Directed fishing for the following deep water sharks in the SEAFO Convention Area shall be prohibited:

- skates (*Rajidae*),
- spiny dogfish (Squalus acanthias),
- blurred smooth lanternshark (*Etmopterus bigelowi*),
- shorttail lanternshark (*Etmopterus brachyurus*),
- great lanternshark (*Etmopterus princeps*),
- smooth lanternshark (*Etmopterus pusillus*),
- ghost catshark (Apristurus manis),
- velvet dogfish (*Scymnodon squamulosus*),
- deep-sea sharks of the *Selachimorpha* super-order.

Section 7 U.K.

WCPFC Convention Area

Article 34 U.K.

Conditions for bigeye tuna, yellowfin tuna, skipjack tuna and south Pacific albacore fisheries

1 Member States shall ensure that the number of fishing days allocated to purse-seine vessels fishing for bigeye tuna (*Thunnus obesus*), yellowfin tuna (*Thunnus albacares*) and skipjack tuna (*Katsuwonus pelamis*) in the part of the WCPFC Convention Area in the high seas and located between 20° N and 20° S does not exceed 403 days.

2 Union vessels shall not target south Pacific albacore (*Thunnus alalunga*) in the WCPFC Convention Area south of 20° S.

Article 35 U.K.

Closed area for FAD fishing

1 In the part of the WCPFC Convention Area located between 20° N and 20° S, fishing activities of purse-seine vessels making use of fish aggregating devices (FADs) shall be prohibited between 00:00 hours of 1 July 2014 and 24:00 hours of 31 October 2014. During that period, a purse-seine vessel may only engage in fishing operations within that part of the WCPFC Convention Area if it carries onboard an observer to monitor that at no time does the vessel:

- a deploy or service a FAD or associated electronic device;
- b fish on schools in association with FADs.

2 All purse- seine vessels fishing in the part of the WCPFC Convention Area referred to in paragraph 1 shall retain onboard and land or tranship all bigeye, yellowfin and skipjack tuna caught.

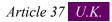
- Paragraph 2 shall not apply in the following cases:
 - a in the final set of a trip, if the vessel has insufficient well space left to accommodate all fish;
 - b where the fish is unfit for human consumption for reasons other than size; or
 - c when a serious malfunction of freezer equipment occurs.

Article 36 U.K.

Overlap area between IATTC and WCPFC

1 Vessels listed exclusively in the WCPFC register shall apply the measures set out in Articles 34 to 37 when fishing in the overlap area between IATTC and WCPFC as defined in Article 4(p).

2 Vessels listed in both the WCPFC register and the IATTC register and vessels listed exclusively in the IATTC register shall apply the measures set out in Article 32(1)(a) and (2) to (6) when fishing in the overlap area between IATTC and WCPFC as defined in Article 4(p).



Limitations to the number of Union vessels authorised to fish swordfish

The maximum number of Union vessels authorised to fish for swordfish (*Xiphias gladius*) in areas south of 20° S of the WCPFC Convention Area shall be as indicated in Annex VII.

I^{F8}Article 37a U.K.

Oceanic whitetip sharks

1 Retaining on board, transhipping, storing or landing any part or whole carcass of oceanic whitetip sharks (*Carcharhinus longimanus*) in the WCPFC Convention Area shall be prohibited.

2 When accidentally caught, species referred to in paragraph 1 shall not be harmed. Specimens shall be promptly released.]

Textual Amendments

F8 Inserted by Council Regulation (EU) No 732/2014 of 3 July 2014 amending Regulations (EC) No 754/2009 and (EU) No 43/2014 as regards certain fishing opportunities.

3

^{F8} Article 37b	IIV
Article 5/0	$O.\Lambda$.

Silky sharks

1 Retaining on board, transhipping, storing or landing any part or whole carcass of silky sharks (*Carcharhinus falciformis*) in the WCPFC Convention Area shall be prohibited.

2 When accidentally caught, species referred to in paragraph 1 shall not be harmed. Specimens shall be promptly released.]

Textual Amendments

F8 Inserted by Council Regulation (EU) No 732/2014 of 3 July 2014 amending Regulations (EC) No 754/2009 and (EU) No 43/2014 as regards certain fishing opportunities.

Section 8 U.K.

Bering Sea

Article 38 U.K.

Prohibition on fishing in the high seas of the Bering Sea

Fishing for pollock (*Theragra chalcogramma*) in the high seas of the Bering Sea shall be prohibited.



FISHING OPPORTUNITIES FOR THIRD-COUNTRY VESSELS IN UNION WATERS

Article 39 U.K.

Fishing vessels flying the flag of Norway and fishing vessels registered in the Faroe Islands shall be authorised to make catches in Union waters within the TACs set out in Annex I to this Regulation and subject to the conditions provided for in this Regulation and Chapter III of Regulation (EC) No 1006/2008.



Fishing authorisations

1 The maximum number of fishing authorisations for third-country vessels fishing in Union waters is laid down in Annex VIII.

2 Fish from stocks for which TACs are fixed shall not be retained on board or landed unless the catches have been taken by third-country vessels having a quota and that quota is not exhausted.



1 It shall be prohibited for third-country vessels to fish for, to retain on board, to tranship or to land the following species:

- a basking shark (*Cetorhinus maximus*) and white shark (*Carcharodon carcharias*) in Union waters;
- b angel shark (Squatina squatina) in Union waters;
- c common skate (*Dipturus batis*) complex (*Dipturus* cf. *flossada* and *Dipturus* cf. *intermedia*) in Union waters of ICES division IIa and ICES subareas III, IV, VI, VII, VIII, IX and X;
- d undulate ray (*Raja undulata*) in Union waters of ICES subareas VI, IX and X and white skate (*Raja alba*) in Union waters of ICES subareas VI, VII, VIII, IX and X;
- e porbeagle (Lamna nasus) in Union waters;
- f guitarfishes (*Rhinobatidae*) in Union waters of ICES subareas I, II, III, IV, V, VI, VII, VIII, IX, X and XII;
- g giant manta ray (Manta birostris) in Union waters.

2 When accidentally caught, the species referred to in paragraph 1 shall not be harmed. Specimens shall be promptly released.

TITLE IV U.K.

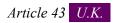
FINAL PROVISIONS

Article 42 U.K.

Committee procedure

1 The Commission shall be assisted by the Committee for Fisheries and Aquaculture established by Regulation (EU) No 1380/2013. That committee shall be a committee within the meaning of Regulation (EU) No 182/2011.

2 Where reference is made to this paragraph, Article 5 of Regulation (EU) No 182/2011 shall apply.



Entry into force

This Regulation shall enter into force on the day following that of its publication in the *Official Journal of the European Union*.

It shall apply from 1 January 2014.

However, Article 8 shall apply from 1 February 2014.

The provisions on fishing opportunities set out in Articles 24, 25 and 26 and Annexes IE and V for the CCAMLR Convention Area shall apply from the dates specified therein.

This Regulation shall be binding in its entirety and directly applicable in all Member States.

U.K.

LIST OF ANNEXES

ANNEX I	TACs applicable to Union vessels in areas where TACs exist by species and by area	
ANNEX IA	Skagerrak, Kattegat, ICES subareas I, II, III, IV, V, VI, VII, VIII, IX, X,	
	XII and XIV, Union waters of CECAF, French Guiana waters	
ANNEX IB	: North East Atlantic and Greenland, ICES subareas I, II, V, XII and XIV	
	and Greenland waters of NAFO 1	
ANNEX IC	: North West Atlantic — NAFO Convention Area	
ANNEX ID	: Highly migratory fish — all areas	
ANNEX IE	: Antarctic — CCAMLR Convention Area	
ANNEX IF	: South-East Atlantic Ocean — SEAFO Convention Area	
ANNEX IG	: Southern bluefin tuna — all areas	
ANNEX IH	: WCPFC Convention Area	
ANNEX IJ	: SPRFMO Convention Area	
ANNEX IIA	: Fishing effort for vessels in the context of the management of certain	
	cod, plaice and sole stocks in ICES divisions IIIa, VIa, VIIa, VIId, ICES	
	subarea IV and Union waters of ICES divisions IIa and Vb	
ANNEX IIB	: Fishing effort for vessels in the context of the recovery of certain	
	Southern hake and Norway lobster stocks in ICES divisions VIIIc and	
	IXa excluding the Gulf of Cádiz	
ANNEX IIC	: Fishing effort for vessels in the context of the management of Western	
	Channel sole stocks in ICES division VIIe	
ANNEX IID	: Management areas for sandeel in ICES divisions IIa, IIIa and ICES	
ANNIEV III	subarea IV	
ANNEX III	: Maximum number of fishing authorisations for Union vessels in third- country waters	
ANNEX IV	: ICCAT Convention Area	
ANNEX V	: CCAMLR Convention Area	
ANNEX VI	: IOTC Convention Area	
ANNEX VII	: WCPFC Convention Area	
ANNEX VIII	: Quantitative limitations of fishing authorisations for third-country	
	vessels fishing in Union waters	
U.K.	0 - - - - - - - - - -	

ANNEX I

TACS APPLICABLE TO UNION VESSELS IN AREAS WHERE TACS EXIST BY SPECIES AND BY AREA

The tables in Annexes IA, IB, IC, ID, IE, IF, IG, IJ set out the TACs and quotas (in tonnes live weight, except where otherwise specified) by stock, and conditions functionally linked thereto, where appropriate.

All fishing opportunities set out in this Annex shall be subject to the rules set out in Regulation (EC) No 1224/2009, and in particular Articles 33 and 34 of that Regulation.

The references to fishing zones are references to ICES zones, unless otherwise specified. Within each area, fish stocks are referred to following the alphabetical order of the Latin names of the species. Only Latin names identify species for regulatory purposes; vernacular names are provided for ease of reference.

For the purposes of this Regulation, the following comparative table of Latin names and common names is provided:

Scientific name	Alpha-3 code	Common name
Amblyraja radiata	RJR	Starry ray
Ammodytes spp.	SAN	Sandeels
Argentina silus	ARU	Greater silver smelt
Beryx spp.	ALF	Alfonsinos
Brosme brosme	USK	Tusk
Caproidae	BOR	Boarfish
Centrophorus squamosus	GUQ	Leafscale gulper shark
Centroscymnus coelolepis	СҮО	Portuguese dogfish
Chaceon spp.	GER	Deep sea red crab
Chaenocephalus aceratus	SSI	Blackfin icefish
Champsocephalus gunnari	ANI	Mackerel icefish
Channichthys rhinoceratus	LIC	Unicorn icefish
Chionoecetes spp.	PCR	Snow crab
Clupea harengus	HER	Herring
Coryphaenoides rupestris	RNG	Roundnose grenadier
Dalatias licha	SCK	Kitefin shark
Deania calcea	DCA	Birdbeak dogfish
Dipturus batis (Dipturus cf. flossada and Dipturus cf. intermedia)	RJB	Common skate complex
Dissostichus eleginoides	ТОР	Patagonian toothfish
Dissostichus mawsoni	ТОА	Antarctic toothfish
Dissostichus spp.	ТОТ	Toothfish
Engraulis encrasicolus	ANE	Anchovy
Etmopterus princeps	ETR	Great lanternshark
Etmopterus pusillus	ETP	Smooth lanternshark
Euphausia superba	KRI	Krill
Gadus morhua	COD	Cod
Galeorhinus galeus	GAG	Tope shark
Glyptocephalus cynoglossus	WIT	Witch flounder
Gobionotothen gibberifrons	NOG	Humped rockcod
Hippoglossoides platessoides	PLA	American plaice

Hippoglossus hippoglossus	HAL	Atlantic halibut
Hoplostethus atlanticus	ORY	Orange roughy
Illex illecebrosus	SQI	Shortfin squid
Lamna nasus	POR	Porbeagle
Lepidonotothen squamifrons	NOS	Grey rockcod
Lepidorhombus spp.	LEZ	Megrims
Leucoraja naevus	RJN	Cuckoo ray
Limanda ferruginea	YEL	Yellowtail flounder
Limanda limanda	DAB	Common dab
Lophiidae	ANF	Anglerfish
Macrourus spp.	GRV	Grenadiers
Makaira nigricans	BUM	Blue marlin
Mallotus villosus	САР	Capelin
Manta birostris	RMB	Giant manta ray
Martialia hyadesi	SQS	Squid
Melanogrammus aeglefinus	HAD	Haddock
Merlangius merlangus	WHG	Whiting
Merluccius merluccius	НКЕ	Hake
Micromesistius poutassou	WHB	Blue whiting
Microstomus kitt	LEM	Lemon sole
Molva dypterygia	BLI	Blue ling
Molva molva	LIN	Ling
Nephrops norvegicus	NEP	Norway lobster
Notothenia rossii	NOR	Marbled rockcod
Pandalus borealis	PRA	Northern prawn
Paralomis spp.	PAI	Crabs
Penaeus spp.	PEN	"Penaeus" shrimps
Platichthys flesus	FLE	European flounder
Pleuronectes platessa	PLE	Plaice
Pleuronectiformes	FLX	Flatfish
Pollachius pollachius	POL	Pollack
Pollachius virens	РОК	Saithe
Psetta maxima	TUR	Turbot

Pseudochaenichthys georgianus	SGI	South Georgia icefish
Raja alba	RJA	White skate
Raja brachyura	RJH	Blonde ray
Raja circularis	RJI	Sandy ray
Raja clavata	RJC	Thornback ray
Raja fullonica	RJF	Shagreen ray
Raja (Dipturus) nidarosiensis	JAD	Norwegian skate
Raja microocellata	RJE	Small-eyed ray
Raja montagui	RJM	Spotted ray
Raja undulata	RJU	Undulate ray
Rajiformes	SRX	Skates and rays
Reinhardtius hippoglossoides	GHL	Greenland halibut
Scomber scombrus	MAC	Mackerel
Scophthalmus rhombus	BLL	Brill
Sebastes spp.	RED	Redfish
Solea solea	SOL	Common sole
Solea spp.	SOO	Sole
Sprattus sprattus	SPR	Sprat
Squalus acanthias	DGS	Spurdog/dogfish
Tetrapturus albidus	WHM	White marlin
Thunnus maccoyii	SBF	Southern bluefin tuna
Thunnus obesus	BET	Bigeye tuna
Thunnus thynnus	BFT	Bluefin tuna
Trachurus murphyi	СЈМ	Jack mackerel
Trachurus spp.	JAX	Horse mackerel
Trisopterus esmarkii	NOP	Norway pout
Urophycis tenuis	HKW	White hake
Xiphias gladius	SWO	Swordfish

The following comparative table of common names and Latin names is provided exclusively for explanatory purposes:

Alfonsinos	ALF	Beryx spp.
American plaice	PLA	Hippoglossoides platessoides
Anchovy	ANE	Engraulis encrasicolus

Anglerfish	ANF	Lophiidae
Antarctic toothfish	ТОА	Dissostichus mawsoni
Atlantic halibut	HAL	Hippoglossus hippoglossus
Bigeye tuna	BET	Thunnus obesus
Birdbeak dogfish	DCA	Deania calcea
Blackfin icefish	SSI	Chaenocephalus aceratus
Blonde ray	RJH	Raja brachyura
Blue ling	BLI	Molva dypterygia
Blue marlin	BUM	Makaira nigricans
Blue whiting	WHB	Micromesistius poutassou
Bluefin tuna	BFT	Thunnus thynnus
Boarfish	BOR	Caproidae
Brill	BLL	Scophthalmus rhombus
Capelin	САР	Mallotus villosus
Cod	COD	Gadus morhua
Common dab	DAB	Limanda limanda
Common skate complex	RJB	<i>Dipturus batis (Dipturus</i> cf. <i>flossada</i> and <i>Dipturus</i> cf. <i>intermedia)</i>
Common sole	SOL	Solea solea
Crabs	PAI	Paralomis spp.
Cuckoo ray	RJN	Leucoraja naevus
Deep sea red crab	GER	Chaceon spp.
European flounder	FLE	Platichthys flesus
Flatfish	FLX	Pleuronectiformes
Giant manta ray	RMB	Manta birostris
Great lanternshark	ETR	Etmopterus princeps
Greater silver smelt	ARU	Argentina silus
Greenland halibut	GHL	Reinhardtius hippoglossoides
Grenadiers	GRV	Macrourus spp.
Grey rockcod	NOS	Lepidonotothen squamifrons
Haddock	HAD	Melanogrammus aeglefinus
Hake	HKE	Merluccius merluccius
Herring	HER	Clupea harengus
Horse mackerel	JAX	Trachurus spp.

Humped rockcod	NOG	Gobionotothen gibberifrons		
Jack mackerel	СЈМ	Trachurus murphyi		
Kitefin shark	SCK	Dalatias licha		
Krill	KRI	Euphausia superba		
Leafscale gulper shark	GUQ	Centrophorus squamosus		
Lemon sole	LEM	Microstomus kitt		
Ling	LIN	Molva molva		
Mackerel	MAC	Scomber scombrus		
Mackerel icefish	ANI	Champsocephalus gunnari		
Marbled rockcod	NOR	Notothenia rossii		
Megrims	LEZ	Lepidorhombus spp.		
Northern prawn	PRA	Pandalus borealis		
Norway lobster	NEP	Nephrops norvegicus		
Norway pout	NOP	Trisopterus esmarkii		
Norwegian skate	JAD	Raja (Dipturus) nidarosiensis		
Orange roughy	ORY	Hoplostethus atlanticus		
Patagonian toothfish	ТОР	Dissostichus eleginoides		
"Penaeus" shrimps	PEN	Penaeus spp.		
Plaice	PLE	Pleuronectes platessa		
Pollack	POL	Pollachius pollachius		
Porbeagle	POR	Lamna nasus		
Portuguese dogfish	СҮО	Centroscymnus coelolepis		
Redfish	RED	Sebastes spp.		
Roundnose grenadier	RNG	Coryphaenoides rupestris		
Saithe	РОК	Pollachius virens		
Sandeels	SAN	Ammodytes spp.		
Sandy ray	RJI	Raja circularis		
Shagreen ray	RJF	Raja fullonica		
Shortfin squid	SQI	Illex illecebrosus		
Skates and rays	SRX	Rajiformes		
Small-eyed ray	RJE	Raja microocellata		
Smooth lanternshark	ETP	Etmopterus pusillus		
Snow crab	PCR	Chionoecetes spp.		
Sole	SOO	<i>Solea</i> spp.		

South Georgia icefish	SGI	Pseudochaenichthys georgianus	
Southern bluefin tuna	SBF	Thunnus maccoyii	
Spotted ray	RJM	Raja montagui	
Sprat	SPR	Sprattus sprattus	
Spurdog/dogfish	DGS	Squalus acanthias	
Squid	SQS	Martialia hyadesi	
Starry ray	RJR	Amblyraja radiata	
Swordfish	SWO	Xiphias gladius	
Thornback ray	RJC	Raja clavata	
Toothfish	ТОТ	Dissostichus spp.	
Tope shark	GAG	Galeorhinus galeus	
Turbot	TUR	Psetta maxima	
Tusk	USK	Brosme brosme	
Undulate ray	RJU	Raja undulata	
Unicorn icefish	LIC	Channichthys rhinoceratus	
White hake	HKW	Urophycis tenuis	
White marlin	WHM	Tetrapturus albidus	
White skate	RJA	Raja alba	
Whiting	WHG	Merlangius merlangus	
Witch flounder	WIT	Glyptocephalus cynoglossus	
Yellowtail flounder	YEL	Limanda ferruginea	

U.K.

ANNEX IA

SKAGERRAK, KATTEGAT, ICES SUBAREAS I, II, III, IV, V, VI, VII, VIII, IX, X, XII AND XIV, UNION WATERS OF CECAF, FRENCH GUIANA WATERS

SpeciesSandeelAmmodytes spp.		ZoneNorwegian waters of IV(SAN/04-N.)	
Denmark	0	Analytical TAC	
United Kingdom	0	Article 3 of Regulation (EC) No 847/96 shall not apply	
Union	0	Article 4 of Regulation (EC) No 847/96 shall not apply	
TAC	Not relevant		

[^{F9} SpeciesSandeelAmmodytes spp.		ZoneUnion waters of IIa, IIIa and IV ^a
Denmark	195 471 ^b	Analytical TAC
United Kingdom	4 273 ^b	Article 3 of Regulation (EC) No 847/96 shall not apply
Germany	298 ^b	Article 4 of Regulation (EC) No 847/96 shall not apply
Sweden	7 177 ^b	
Union	207 219	
TAC	207 219]	
a Excluding waters within size	a nautical miles of the UK baselines at	Shetland Fair Isle and Foula

Excluding waters within six nautical miles of the UK baselines at Shetland, Fair Isle and Foula. a

At least 98 % of landings counted against this quota shall be of sandeel. By-catches of dab, mackerel and whiting to be b counted against the remaining 2 % of the quota (OT1/*2A3A4).

Special condition:

Within the limits of the abovementioned quotas, no more than the quantities given below may be taken in the following sandeel management areas, as defined in Annex IID:

ZoneUnion	ZoneUnion waters of sandeel management areas						
	1	2	3	4	5	6	7
	(SAN/234_1)	(SAN/234_2)	(SAN/234_3)	(SAN/234_4)	(SAN/234_5)	(SAN/234_6)	(SAN/234_7)
Denmark	53 769	4 717	132 062	4 717	0	206	0
United Kingdom	1 175	103	2 887	103	0	5	0
Germany	82	7	202	7	0	0	0
Sweden	1 974	173	4 849	173	0	8	0
Union	57 000	5 000	140 000	5 000	0	219	0
Total	57 000	5 000	140 000	5 000	0	219	0

SpeciesGreater silver smelt <i>Argentina silus</i>		ZoneUnion and international waters of I and II(ARU/1/2.)	
Germany	24	Analytical TAC	
France	8		
The Netherlands	19		
United Kingdom	39		
Union	90		
TAC	90		
SpeciesGreater silver smelt <i>Argentina silus</i>		ZoneUnion waters of III and IV(ARU/34-C)	
Denmark	911	Analytical TAC	
Germany 9			
France	7		
Ireland 7			
The Netherlands	43		

Sweden	35	
United Kingdom	16	
Union	1 028	
TAC	1 028	
SpeciesGreater silver	smelt <i>Argentina silus</i>	ZoneUnion and international waters of V, VI and VII(ARU/567.)
Germany	329	Analytical TAC
France	7	
Ireland	305	
The Netherlands	3 434	
United Kingdom	241	
Union	4 316	
TAC	4 316	
SpeciesTusk <i>Brosme bi</i>	rosme	ZoneUnion and international waters of I, II and XIV(USK/1214EI)
Germany	6 ^a	Analytical TAC
France	6ª	
United Kingdom	6 ^a	
Others	3ª	
Union	21ª	
TAC	21	
	No directed fisheries are permitted	-
SpeciesTusk <i>Brosme br</i>	osme	ZoneIIIa; Union waters of Subdivisions 22-32(USK/3A/BCD)
Denmark	15	Analytical TAC
Sweden	7	
Germany	7	
Union	29	
TAC	29	
SpeciesTusk <i>Brosme brosme</i>		ZoneUnion waters of IV(USK/04-C.)
Denmark	64	Analytical TAC
Germany	19	
France	44	
a Exclusively for by-catches.	No directed fisheries are permitted	d under this quota.

Sweden	6
United Kingdom	96
Others	6 ^a
Union	235
TAC	235

a Exclusively for by-catches. No directed fisheries are permitted under this quota.

[^{F7} Species:	TuskBrosme brosme		Zone:	Union and international waters of V, VI and VII(USK/567EI.
Germany		13		
Spain		46		
France		548		
Ireland		53		
United Kingdom	-	264		
Others		13 ^a		
Union		937		
Norway	_	2 923 ^{bcd}		
TAC		3 860		Analytical TAC Article 11 of this Regulation applies

a Exclusively for by-catches. No directed fisheries are permitted under this quota.

b To be fished in Union waters of IIa, IV, Vb, VI and VII (USK/*24X7C).

c Special condition: of which an incidental catch of other species of 25 % per ship, at any moment, is authorised in Vb, VI and VII. However, this percentage may be exceeded in the first 24 hours following the beginning of the fishing on a specific ground. The total incidental catch of other species in Vb, VI and VII shall not exceed the following amount in tonnes (OTH/*5B67-): 3 000

d Including ling. The following quotas for Norway shall only be fished with long-lines in Vb, VI and VII:

Ling (LIN/*5B67-)	5 500
Tusk (USK/*5B67-)	2 923

(⁵)The tusk and ling quotas for Norway are interchangeable up to the following amount, in tonnes: 2 000]

[^{F7} Species:	TuskBrosme brosme		Zone:	Norwegian waters of IV(USK/04- N.)
Belgium		0		
Denmark		165		

Germany		1		
France		0		
The Netherlands		0		
United Kingdom		4		
Union TAC		170 Not relevant		Analytical TAC Article 3 of Regulation (EC) No 847/96 shall not apply Article 4 of Regulation (EC) No 847/96 shall not apply]
[^{F7} Species:	Boarfish <i>Caproid</i>	lae	Zone:	Union and international waters of VI, VII and VIII(BOR/678-)
Denmark		31 291		
Ireland		88 115		
United Kingdom		8 103		
Union	-	127 509		
TAC		127 509		Analytical TAC]
[^{F7} Species:	Herring ^a Clupea	harengus	Zone:	IIIa(HER/03A.)
Denmark		19 357 ^b		
Germany		310 ^b		
Sweden	-	20 248 ^b		
Union		39 915 ^b		
Faroe Islands		600°		
TAC		46 750		Analytical TAC Article 3 of Regulation (EC) No 847/96 shall not apply Article 4 of Regulation (EC) No 847/96 shall not apply
a Landings of herrin	g taken in fisheries using n	ets with mesh sizes equ	al to or larger than 32 i	
b Special condition:	up to 50 % of this amount	may be fished in Union	waters of IV (HER/*0	4-C.).
c May only be fished	d in the Skagerrak (HER/*	03AN.).]		

[^{F7} Species:	Herring [®] Clupea harengus		Zone:	Union and Norwegian waters of IV north of 53° 30' N(HER/4AB.)
Denmark		80 026		
Germany		49 675		
France	-	23 226		
The Netherlands		59 291		
Sweden		4 782		
United Kingdom	_	65 022		
Union		282 022		
Norway		136 311 ^b		
TAC		470 037		Analytical TAC]

a Landings of herring taken in fisheries using nets with mesh sizes equal to or larger than 32 mm. Member States shall report separately their landings of herring in IVa (HER/04A.) and IVb (HER/04B.).

b Catches taken within this quota are to be deducted from Norway's share of the TAC. Within the limit of this quota, no more than the quantity given below may be taken in Union waters of IVa and IVb (HER/*4AB-C). 50 000

Special condition:

Within the limits of the abovementioned quotas, no more than the quantities given below may be taken in the following zone:

	Norwegian waters south of 62° N(HER/*04N-) ^c
Union	50 000

c Landings of herring taken in fisheries using nets with mesh sizes equal to or larger than 32 mm. Member States shall report separately their landings of herring in IVa (HER/*4AN.) and IVb (HER/*4BN.).

[^{F7} Species:	Herring [®] <i>Clupea harengus</i>	Zone:	Norwegian waters south of 62° N(HER/04-N.)
Sweden	866 ^a		
Union	866		
Union 866 TAC 470 03'			Analytical TAC Article 3 of Regulation (EC) No 847/96 shall not apply Article 4 of Regulation (EC) No 847/96 shall not apply

40

[^{F7} Species:	Herring ^a Clupea	harengus	Zone:	IIIa(HER/03A- BC)
Denmark		5 692		
Germany		51		
Sweden		916		
Union		6 659		
TAC		6 659		Analytical TAC Article 3 of Regulation (EC) No 847/96 shall not apply Article 4 of Regulation (EC) No 847/96 shall not apply
a Exclusively for	landings of herring taken as l	by-catch in fisheries u	using nets with mesh siz	es smaller than 32 mm.]
[^{F7} Species:	Herring ^a Clupea	harengus	Zone:	IV, VIId and Union waters of Ha(HER/2A47D)
Belgium		65		
Denmark		12 526		
Germany		65		
France		65		
The Netherland	S	65		
Sweden		61		
United Kingdor	n	238		
Union		13 085		
TAC		13 085		Analytical TAC Article 3 of Regulation (EC) No 847/96 shall not apply Article 4 of Regulation (EC) No 847/96 shall

[^{F7} Species:	Herring ^a Clupea harengus		Zone:	IVc, VIId ^b (HER/4CXB7D)
Belgium		9 229°		
Denmark		1 153°		
Germany	-	716 ^e		
France		12 800°		
The Netherlands		22 837°		
United Kingdom	-	4 969°		
Union	-	51 704		
TAC		470 037		Analytical TAC
a Exclusively for lan	dings of herring taken in f	isheries using nets w	with mesh sizes equal to o	or larger than 32 mm.

b Except Blackwater stock: reference is to the herring stock in the maritime region of the Thames estuary within a zone delimited by a rhumb line running due south from Landguard Point (51° 56' N, 1° 19,1' E) to latitude 51° 33' N and hence due west to a point on the coast of the United Kingdom.

c Special condition: up to 50 % of this quota may be taken in IVb (HER/*04B.).]

SpeciesHerring <i>Clupea</i>	ZoneUnion and international waters of Vb, VIb and VIaN ^a (HER/5B6ANB)	
Germany	3 137 ^b	Analytical TAC
France	594 ^b	
Ireland	4 240 ^b	
The Netherlands	3 137 ^ь	
United Kingdom	16 959 ^b	
Union	28 067 ^b	
TAC	28 067	

a Reference is to the herring stock in the part of ICES zone VIa which lies east of the meridian of longitude 7°W and north of the parallel of latitude 55°N, or west of the meridian of longitude 7°W and north of the parallel of latitude 56°N, excluding the Clyde.

b It shall be prohibited to fish or retain on board any herring in the part of the ICES zones subject to this TAC that lies between 56° N and 57° 30′ N, with the exception of a six nautical mile belt measured from the baseline of the United Kingdom's territorial sea.

SpeciesHerringClupea harengus		ZoneVIaS ^a , VIIb, VIIc(HER/6AS7BC)
Ireland	3 342	Analytical TAC
The Netherlands	334	Article 3 of Regulation (EC) No 847/96 shall not apply
Union	3 676	Article 4 of Regulation (EC)
TAC	3 676	No 847/96 shall not apply
a Reference is to the herring	stock in VIa south of 56° 00' N and	west of 07° 00' W.

SpeciesHerringClupea harengus			ZoneV Clyde ^a	I (HER/06ACL.)			
United Kingdom		To be established ^b			Precauti	Precautionary TAC	
Union		To be established ^e					
TAC		To be	e established ^e				
 the Mull of K a point at pos 	nce is to the herrin intyre (55°17.9'N ition (55°04'N, 05 int (55°00.5'N, 05	, 05°47. °23′W)	8′W); and;	situated to	the north-east of	of a line drawn between:	
b Article 6 of this Re	gulation applies.						
			eccordance with foot	note 2.			
SpeciesHerring	Clupea haren	gus			ZoneV	IIa ^a (HER/07/MM)	
Ireland		1 367	1		Analytic	cal TAC	
United Kingdom		3 884	ļ				
Union		5 2 5 1					
TAC		5 2 5 1					
	the coast of Irela the coast of the U Clupea haren	nited Ki	ingdom.			IIe and ER/7EF.)	
France		465			· · · ·	Precautionary TAC	
United Kingdom		465	5				
Union		930	0				
TAC		930					
[^{F7} Species:	Herring <i>Cl</i>	Herring <i>Clupea harengus</i>		Zo	ne:	VIIg ^a , VIIh ^a , VIIj ^a and VIIk ^a (HER/7G- K.)	
Germany		248					
France		1 380					
Ireland		19 324					
				1			
The Netherlands			1 380				
The Netherlands United Kingdom			1 380 28				

This zone is increased by the area bounded: — to the north by latitude 52° 30' N, — to the south by latitude 52° 00' N, — to the west by the coast of Ireland, a

to the east by the coast of the United Kingdom.] —

SpeciesAnchovyEngraulis encrasicolus				ZoneIX and X; Union waters of CECAF 34.1.1(ANE/9/3411)		
Spain		4 198			Precautionary TAC	
Portugal		4 580				
Union		8 778			=	
TAC		8 778				
[^{F7} Species:	CodGadı	us morh	ua	Zon	e: Skagerrak(COD/	'03AN.
Belgium			10 ^a			
Denmark	-		3 177 ^a			
Germany			80ª			
The Netherlands			20ª			
Sweden			556*			
Union			3 843			
TAC			3 972		Analytical TAC Article 3 of Regulation (EC) No 847/96 shall not apply Article 4 of Regulation (EC) No 847/96 shall not apply	

a In addition to this quota, a Member State may grant to vessels flying its flag and participating in trials on fully documented fisheries an additional allocation within an overall limit of 12 % of the quota allocated to that Member State, under the conditions set out in Chapter II of Title II of this Regulation.]

SpeciesCod <i>Gadus morhua</i>		
62 ^a	Analytical TAC	
1ª		
37ª		
100ª		
100ª		
	62 ^a 1 ^a 37 ^a 100 ^a	

a Exclusively for by-catches. No directed fisheries are permitted under this quota.

[^{F7} Species:	Cod <i>Gadus morhua</i>	Zone:	IV; Union waters of IIa; that part of IIIa not covered by the Skagerrak and Kattegat(COD/2A3AX4
Belgium	821ª		
Denmark	4 720ª		
Germany	2 992ª		
France	1 015 ^a		
The Netherlands	2 667ª		
Sweden	31ª		
United Kingdom	10 827ª		
Union	23 073		
Norway	4 726 ^b		
TAC	27 799		Analytical TAC Article 3 of Regulation (EC) No 847/96 shall not apply Article 4 of Regulation (EC) No 847/96 shall not apply]

a In addition to this quota, a Member State may grant to vessels flying its flag and participating in trials on fully documented fisheries an additional allocation within an overall limit of 12 % of the quota allocated to that Member State, under the conditions set out in Chapter II of Title II of this Regulation.

b May be taken in Union waters. Catches taken within this quota are to be deducted from Norway's share of the TAC.

Special condition:

Within the limits of the abovementioned quotas, no more than the quantities given below may be taken in the following zone:

		Norw	Norwegian waters of IV(COD/*04N-)			
Union						
[^{F7} Species:	Cod <i>Gadus morhua</i>		Zone:	Norwegian waters south of 62° N(COD/04-N.)		
Sweden		382ª				
Union		382				
TAC		Not relevant		Analytical TAC Article 3 of Regulation (EC)		
a By-catches of had	ddock, pollack and whiting	and saithe are to be co	ounted against the quota	a for these species.]		

TAC

Changes to legislation: There are outstanding changes not yet made to Council Regulation (EU) No 43/2014. Any changes that have already been made to the legislation appear in the content and are referenced with annotations. (See end of Document for details) View outstanding changes

		No 847/96 shall not apply Article 4 of Regulation (EC) No 847/96 shall not apply
		be counted against the quota for these species.]
SpeciesCod <i>Gadus mor</i>	hua	ZoneVIb; Union and international waters of Vb west of 12° 00' W and of XII and XIV(COD/5W6-14)
Belgium	0	Precautionary TAC
Germany	1	
France	12	
Ireland	16	
United Kingdom	45	
Union	74	
TAC	74	
SpeciesCod <i>Gadus mor</i>	hua	ZoneVIa; Union and international waters of Vb east of 12° 00' W(COD/5BE6A)
Belgium	0	Analytical TAC
Germany	0	
France	0	
Ireland	0	
United Kingdom	0	
Union	0	
TAC	0 ^a	
	covered by this TAC may be land retained on board per fishing tr	ded provided that it does not comprise more than 1,5 % of the ip.
SpeciesCodGadus mor		ZoneVIIa(COD/07A.)
Belgium	3	Analytical TAC
France	8	
Ireland	150	
The Netherlands	1	
United Kingdom	66	
Union	228	

228

SpeciesCod <i>Gadus morhua</i>				k, VIII, I Union wa	b, VIIc, VIIe- X and X; aters of CECAF DD/7XAD34)		
Belgium		304			Analytical TAC Article 11 of this Regulation applies		
France		4 977	,				
Ireland		1 030	6		- uhbues		
The Netherlands		1			-		
United Kingdom		536					
Union		6 848			-		
ТАС		6 848	;		-		
[^{F7} Species:	CodGadus	s morh	ua	Zon	e:	VIId(COD/07D.)	
Belgium			70 ^a				
France	-		1 360ª				
The Netherlands	_		40ª				
United Kingdom	-		150ª				
Union	-		1 620				
ТАС			1 620			Analytical TAC	

a In addition to this quota, a Member State may grant to vessels flying its flag and participating in trials on fully documented fisheries an additional allocation within an overall limit of 12 % of the quota allocated to that Member State, under the conditions set out in Chapter II of Title II of this Regulation.]

OONo 847/96 shall not applyIreland0aSpain0aUnited Kingdom0aUnion0a	SpeciesPorbeagle <i>Lam</i>	na nasus	ZoneFrench Guiana waters, Kattegat; Union waters of Skagerrak, I, II, III, IV, V, VI, VII, VIII, IX, X, XII and XIV; Union waters of CECAF 34.1.1, 34.1.2 and 34.2(POR/3-1234)
France0ªNo 847/96 shall not applyGermany0ªArticle 4 of Regulation (EC No 847/96 shall not applyIreland0ªSpain0ªUnited Kingdom0ªUnion0ª	Denmark	0ª	-
OONo 847/96 shall not applyIreland0aSpain0aUnited Kingdom0aUnion0a	France	0 ^a	
Ireland0ªSpain0ªUnited Kingdom0ªUnion0ª	Germany	0 ^a	Article 4 of Regulation (EC) No 847/96 shall not apply
United Kingdom 0 ^a Union 0 ^a	Ireland	0 ^a	
Union O ^a	Spain	0 ^a	
	United Kingdom	0 ^a	
	Union	0 ^a	
111C U	TAC	0ª	

a When accidentally caught, this species shall not be harmed. Specimens shall be promptly released.

SpeciesMegrims <i>Lepidorhom</i>	<i>bus</i> spp.	ZoneUnion waters of IIa and IV(LEZ/2AC4-C)
Belgium	6	Analytical TAC
Denmark	5	
Germany	5	
France	34	-
The Netherlands	27	-
United Kingdom	2 006	-
Union	2 083	-
TAC	2 083	-
SpeciesMegrims <i>Lepidorhom</i>	<i>ibus</i> spp.	ZoneUnion and international waters of Vb; VI; international waters of XII and XIV(LEZ/56-14)
Spain	463	Analytical TAC
France	1 805	
Ireland	528	
United Kingdom	1 278	-
Union	4 074	
TAC	4 074	-
SpeciesMegrimsLepidorhom	<i>ibus</i> spp.	ZoneVII(LEZ/07.)
Belgium	470 ^a	Analytical TAC
Spain	5 216 ^a	Article 11 of this Regulation applies
France	6 329ª	
Ireland	2 878 ^a	
United Kingdom	2 492ª	
Union	17 385	-
ТАС	17 385	

a In addition to this quota, a Member State may grant to vessels flying its flag and participating in trials on fully documented fisheries an additional allocation within an overall limit of 1 % of the quota allocated to that Member State, pursuant to Chapter II of Title II of this Regulation.

SpeciesMegrims <i>Le</i>	pidorhombus spp.	ZoneVIIIa, VIIIb, VIIId and VIIIe(LEZ/8ABDE.)
Spain	950	Analytical TAC
France	766	
Union	1 716	
TAC	1 716	

SpeciesMegrims <i>Lepid</i>	ZoneVIIIc, IX and X; Union waters of CECAF 34.1.1(LEZ/8C3411)	
Spain	2 084	Analytical TAC
France	104	
Portugal	69	
Union	2 257	
TAC	2 257	
SpeciesCommon dab a <i>limanda</i> and <i>Platichth</i>	ZoneUnion waters of IIa and IV(DAB/2AC4-C) for common dab;(FLE/2AC4- C) for European flounder	
Belgium	503	Precautionary TAC
Denmark	1 888	
Germany	2 832	
France	196	
The Netherlands	11 421	
Sweden	6	
United Kingdom	1 588	
Union	18 434	
TAC	18 434	
SpeciesAnglerfishLop	hiidae	ZoneUnion waters of IIa and IV(ANF/2AC4-C)
Belgium	277ª	Analytical TAC
Denmark	610ª	
Germany	298ª	
France	57 ^a	
The Netherlands	209ª	
Sweden	7ª	—
United Kingdom	6 375ª	
Union	7 833ª	
TAC	7 833	_

a Special condition: of which up to 10 % may be fished in: VI; Union and international waters of Vb; international waters of XII and XIV (ANF/*56-14).

[^{F7} Species:	Anglerfish <i>Lophiidae</i>	Zone:	Norwegian waters of IV(ANF/04- N.)
--------------------------	-----------------------------	-------	---

Belgium		45		
Denmark		1 152		
Germany		18		
The Netherlands		16		
United Kingdom		269		
Union		1 500		
TAC		Not relevant		Analytical TAC Article 3 of Regulation (EC) No 847/96 shall not apply Article 4 of Regulation (EC) No 847/96 shall not apply]
SpeciesAnglerfish <i>Loph</i>	iidae			ZoneVI; Union and international waters of Vb; international waters of XII and XIV(ANF/56-14)
Belgium	159	159		Precautionary TAC
Germany	182	182		
Spain	170	170		
France	1 961	1 961		
Ireland	443	443		
The Netherlands	153	153		
United Kingdom	1 364	1 364		
Union	4 432	2		
TAC	4 432	2		
SpeciesAnglerfishLoph	iidae			ZoneVII(ANF/07.)
Belgium	3 097	7ab		Analytical TAC Article 11 of this Regulation
Germany	345 ^{ab}			applies
Spain	1 231	1 231 ^{ab}		
France	19 87	19 875 ^{ab}		
Ireland	2 540	2 540 ^{ab}		
The Netherlands	401 ^{ab}			-
a Special condition: of which ub In addition to this quota, a M				VIIIe (ANF/*8ABDE).

b In addition to this quota, a Member State may grant to vessels flying its flag and participating in trials on fully documented fisheries an additional allocation within an overall limit of 1 % of the quota allocated to that Member State, pursuant to Chapter II of Title II of this Regulation.

United Kingdom	6 027 ^{ab}
Union	33 516 ^a
ТАС	33 516 ^a

a Special condition: of which up to 5 % may be fished in VIIIa, VIIIb, VIIId and VIIIe (ANF/*8ABDE).

b In addition to this quota, a Member State may grant to vessels flying its flag and participating in trials on fully documented fisheries an additional allocation within an overall limit of 1 % of the quota allocated to that Member State, pursuant to Chapter II of Title II of this Regulation.

SpeciesAnglerfishLophiidae					Ia, VIIIb, VIIId e(ANF/8ABDE.)
Spain	1 368			Analytical TAC	
France	7 6	512			
Union	8 9	980			
TAC	8 9	980			
[^{F7} Species:	AnglerfishLoj	1Lophiidae		e:	VIIIc, IX and X; Union waters of CECAF 34.1.1(ANF/8C3411)
Spain		2 191			
France		2			
Portugal		436			
Union	Union				
TAC		2 629			Analytical TAC]
[^{F7} Species:	Haddock <i>Melanogrammus</i> aeglefinus		Zon	e:	IIIa, Union waters of Subdivisions 22-32(HAD/3A/ BCD)
Belgium		11			
Denmark		1 898			
Germany		121			
The Netherlands		2			
Sweden	Sweden				
Union		2 256			
TAC	2 355				Analytical TAC]

51

[^{F7} Species:	Haddock <i>Melanogrammus</i> aeglefinus	Zone:	IV; Union waters of Ha(HAD/2AC4.)
Belgium	238		
Denmark	1 637		
Germany	1 042		
France	1 816		
The Netherlands	179		
Sweden	165		
United Kingdom	27 002		
Union	32 079		
Norway	6 205		
TAC	38 284		Analytical TAC]
Special condition:	-	I	1

Special condition:

Belgium

Germany France

Ireland

Within the limits of the abovementioned quotas, no more than the quantities given below may be taken in the following zones:

		Norwegi	an waters of IV(HA	D/*04N-)
Union 2		23 862		
[^{F7} Species:	Haddock <i>Melanogrammu</i> aeglefinus	Haddock <i>Melanogrammus</i> aeglefinus		Norwegian waters south of 62° N(HAD/04-N.)
Sweden	707ª			
Union	707			
TAC No		vant		Analytical TAC Article 3 of Regulation (EC) No 847/96 shall not apply Article 4 of Regulation (EC) No 847/96 shall not apply
	cod, pollack, whiting and saithe are to be co ock <i>Melanogrammus aeglefinu</i>	-	Zonel intern of VII	union and Union and National waters (AD/6B1214)

3

133 95 Analytical TAC

United Kingdom	976	
Union	1 210	
TAC	1 210	
SpeciesHaddock <i>Melar</i>	ZoneUnion and international waters of Vb and VIa(HAD/5BC6A.)	
Belgium	4	Analytical TAC
Germany	5	
France	220	
Ireland	653	
United Kingdom	3 106	
Union	3 988	
TAC	3 988	
SpeciesHaddock <i>Melar</i>	ogrammus aeglefinus	ZoneVIIb-k, VIII, IX and X; Union waters of CECAF 34.1.1(HAD/7X7A34)
Belgium	105ª	Analytical TAC
France	6 320ª	Article 11 of this Regulation applies
Ireland	2 106 ^a	
United Kingdom	948ª	
Union	9 479ª	
TAC	AC 9 479	
1		ts flag and participating in trials on fully of 5 % of the quota allocated to that Member State,
SpeciesHaddock <i>Melan</i>	nogrammus aeglefinus	ZoneVIIa(HAD/07A.)
Belgium	19	Analytical TAC
France	85	

Belgium		19		Analytical '	ГАС	
France		85				
Ireland		511				
United Kingdom		566				
Union		1 181				
TAC		1 181				
[^{F7} Species:	Whiting <i>M</i>	gMerlangius merlangus		Zone	e:	IIIa(WHG/03A.)
Denmark			929			
The Netherlands			3			
Sweden			99			
Union			1 031			

TAC		1 050		Precautionary TAC]
[^{F7} Species:	Whiting <i>Merlang</i>	gius merlangus	Zone:	IV; Union waters of Ha(WHG/2AC4.)
Belgium		326		
Denmark		1 410		
Germany		367		
France		2 119		
The Netherlands		815		
Sweden		3		
United Kingdom		10 193		
Union		15 233		
Norway		859ª		
TAC		16 092		Analytical TAC Article 3 of Regulation (EC) No 847/96 shall not apply Article 4 of Regulation (EC) No 847/96 shall not apply]

a May be taken in Union waters. Catches taken within this quota are to be deducted from Norway's share of the TAC.

Special condition:

Within the limits of the abovementioned quotas, no more than the quantities given below may be taken in the following zones:

Norwegia			aters of IV(WHG/*04N-)
Union 10 320			
SpeciesWhiting <i>Merlangiu</i>	s merlangus		ZoneVI; Union and international waters of Vb; international waters of XII and XIV(WHG/56-14)
Germany	2		Analytical TAC
France	36		
Ireland	87		
United Kingdom	ited Kingdom 167		
Union	292		
TAC	292		
SpeciesWhiting <i>Merlangiu</i>	s merlangus		ZoneVIIa(WHG/07A.)
Belgium	0		Analytical TAC

France		3				
Ireland	4	46			-	
The Netherlands	(0			-	
United Kingdom		31			-	
Union	:	80			-	
TAC	:	80			-	
[^{F7} Species:	WhitingMe	Merlangius merlangus		Zone	e:	VIIb, VIIc, VIId, VIIe, VIIf, VIIg, VIIh, VIIj and VIIk(WHG/7X7A C)
Belgium]		202			
France			12 400			
Ireland	-		5 747			
The Netherlands			101			
United Kingdom			2 218			
Union			20 668			
TAC		20 668				Analytical TAC Article 11 of this Regulation applies]
SpeciesWhiting			gus			(WHG/08.)
Spain		1 270			Precautionary TAC	
France		1 905			_	
Union		3 175			_	
TAC		3 175				
SpeciesWhiting <i>I</i>	Merlangius m	erlan	gus		ZoneIX and X; Union waters of CECAF 34.1.1(WHG/9/3411)	
Portugal	,	To be	established ^a		Precaution	ary TAC
Union	,	To be	established ^b			
TAC	,	To be established ^b			-	
a Article 6 of this Re	gulation applies.				I	
b Fixed at the same q	uantity as determin	ned in ac	ccordance with footnote	1.		
[^{F7} Species:	Whiting and pollack Merlangus and Pollachius pollachiusZo			Zone	e:	Norwegian waters south of 62° N(WHG/04-
a By-catches of cod,	haddock and saithe	e are to l	be counted against the qu	uota for th	nese species.]	·

		N.) for whiting;(POL/04- N.) for pollack
Sweden	190ª	
Union	190	
TAC	Not relevant	Precautionary

a By-catches of cod, haddock and saithe are to be counted against the quota for these species.]

SpeciesHake <i>Merlue</i>	ccius merluccius	ZoneIIIa; Union waters of Subdivisions 22-32(HKE/3A/BCD)
Denmark	2 273 ^b	Analytical TAC
Sweden	193 ^b	
Union	2 466	
TAC	2 466ª	

a Within the following overall TAC for the northern stock of hake: 81 846

b Transfers of this quota may be effected to Union waters of IIa and IV. However, such transfers shall be notified in advance to the Commission.

SpeciesHakeMerluccius merluccius		ZoneUnion waters of IIa and IV(HKE/2AC4-C)
Belgium	41	Analytical TAC
Denmark	1 661	
Germany	191	
France	368	
The Netherlands	95	
United Kingdom	518	
Union	2 874	
TAC 2 874 ^a		

a Within the following overall TAC for the northern stock of hake: 81 846

SpeciesHake <i>Merluccius merluccius</i>		ZoneVI and VII; Union and international waters of Vb; international waters of XII and XIV(HKE/571214)
Belgium	422 ^{ac}	Analytical TAC
Spain	13 529°	Article 11 of this Regulation applies
France	20 893 ^{ac}	
Ireland	2 532°	
The Netherlands	272 ^{ac}	
United Kingdom	8 248 ^{ac}	
Union	45 896	
TAC	45 896 ^b	

a Transfers of this quota may be effected to Union waters of IIa and IV. However, such transfers must be notified in advance to the Commission.

b Within the following overall TAC for the northern stock of hake: 81 846

c In addition to this quota, a Member State may grant to vessels flying its flag and participating in trials on fully documented fisheries an additional allocation within an overall limit of 1 % of the quota allocated to that Member State, pursuant to Chapter II of Title II of this Regulation.

Special condition:

Within the limits of the abovementioned quotas, no more than the quantities given below may be taken in the following zones:

	VIIIa, VIIIb, VIIId and VIIIe(HKE/*8ABDE)
Belgium	55
Spain	2 181
France	2 181
Ireland	273
The Netherlands	27
United Kingdom	1 228
Union	5 947

SpeciesHake <i>Merluccius mer</i>	luccius	ZoneVIIIa, VIIIb, VIIId and VIIIe(HKE/8ABDE.)
Belgium	14 ^a	Analytical TAC
Spain	9 418	
France	21 151	
The Netherlands	27ª	
Union	30 610	
TAC	30 610 ^b	

a Transfers of this quota may be effected to IV and Union waters of IIa. However, such transfers must be notified in advance to the Commission.

b Within the following overall TAC for the northern stock of hake: 81 846

Special condition:

Within the limits of the abovementioned quotas, no more than the quantities given below may be taken in the following zones:

	VI and VII; Union and international waters of Vb; international waters of XII and XIV(HKE/*57-14)
Belgium	3
Spain	2 728
France	4 911
The Netherlands	8
Union	7 650

SpeciesHake <i>Merlucciu</i>	is merluccius	ZoneVIIIc, IX and X; Union waters of CECAF 34.1.1(HKE/8C3411)
Spain	10 409	Analytical TAC
France	999	
Portugal	4 858	
Union	16 266	
TAC	16 266	
[^{F9} SpeciesBlue whiting	Micromesistius poutassou	ZoneNorwegian waters of II and IV(WHB/24-N.)
Denmark	0	Analytical TAC
United Kingdom 0		
Union 0		
TAC	1 200 000]	

[^{F7} Species:	Blue whiting <i>Micromesistius</i> poutassou		Zone:	Union and international waters of I, II, III, IV, V, VI, VII, VIIIa, VIIIb, VIIId, VIIIe, XII and XIV(WHB/1X14)
Denmark		28 325ª		
Germany		11 013ª		
Spain	_	24 013 ^{ab}		
France	_	19 712ª		
Ireland	_	21 934ª		
The Netherlands	_	34 539ª		
Portugal	_	2 231 ^{ab}		
Sweden		7 007ª		
United Kingdom		36 751ª		
Union		185 525 ^{ac}		
Norway		100 000		
Faroe Islands		15 000		
ТАС		1 200 000		Analytical TAC

a Special condition: of which up to the following percentage may be fished in Norwegian Economic Zone or in the fishery zone around Jan Mayen (WHB/*NZJM1):
 61,4 %

b Transfers of this quota may be effected to VIIIc, IX and X; Union waters of CECAF 34.1.1. However, such transfers shall be notified in advance to the Commission.

c Special condition: of which up to the following quantity may be fished in Faroese waters (WHB/*05-F.): 25 000]

[^{F9} SpeciesBlue whitingMicromesistius poutassou		ZoneVIIIc, IX and X; Union waters of CECAF 34.1.1(WHB/8C3411)
Spain	24 658	Analytical TAC
Portugal	6 165	
Union	30 823ª	
TAC 1 200 000		

a Special condition: of which up to the following percentage may be fished in Norwegian EEZ or in the fishery zone around Jan Mayen (WHB/*NZJM2): 0 %.]

[^F	⁷ Species:	Blue whiting <i>Mid</i> poutassou	cromesistius	Zone	2:	Union waters of II, IVa, V, VI north of 56° 30' N and VII west of 12° W(WHB/24A567)
No	orway		177 983 ^{ab}			
Fa	roe Islands		25 000 ^{cd}			
TA	чС		1 200 000			Analytical TAC
a	To be counted agai	nst Norway's catch limits	established under the	Coastal State	s arrangement.	
b	44 496	the catch in IV shall be no IV amounts to the followi				
c	To be counted agai	nst the catch limits of the	Faroe Islands.			
d	amount (WHB/*04 6 250]	,				
		ble and witch flou blus cynoglossus	nder <i>Microstom</i>	us kitt	and IV(L	on waters of IIa EM/2AC4-C) for e;(WIT/2AC4-C) flounder
Ве	lgium	346			Precaution	ary TAC
De	Denmark 953					
Ge	ermany	122				
Fr	ance	261				
Th	e Netherlands	794				
Sv	veden	11				
Ur	nited Kingdom	3 904	4			
Ur	nion	6 391	1			
TA	мС	6 391	1			
[^F	⁷ Species:	Blue ling <i>Molva</i>	dypterygia	Zone	2:	Union and international waters of Vb, VI, VII(BLI/5B67-)
Ge	ermany		24			
Es	tonia		4			
Sp	ain	-	74			
a	Exclusively for by-	catches. No directed fishe	eries are permitted unc	ler this quota		
b	To be fished in Uni	on waters of IIa, IV, Vb,	VI and VII (BLI/*24X	(7C).		
c	By-catches of roun of VIa north of 56c		k scabbard fish to be c	ounted agains	st this quota. To	be fished in Union waters

France	1 693	
Ireland	6	
Lithuania	1	
Poland	1	
United Kingdom	431	
Others	6 ^a	
Union	2 240	
Norway	150 ^b	
Faroe Islands	150°	
TAC	2 540	Analytical TAC Article 11 of this Regulation applies

a Exclusively for by-catches. No directed fisheries are permitted under this quota.

b To be fished in Union waters of IIa, IV, Vb, VI and VII (BLI/*24X7C).

c By-catches of roundnose grenadier and black scabbard fish to be counted against this quota. To be fished in Union waters of VIa north of 560 30' N and VIb.]

dypterygia	ZoneInternational waters of XII(BLI/12INT-)
2ª	Precautionary TAC
665ª	
16 ^a	
6 ^a	
6 ^a	
2ª	
697ª	
697ª	
	$ \begin{array}{c} 2^{a} \\ 665^{a} \\ 16^{a} \\ 6^{a} \\ 2^{a} \\ 697^{a} \end{array} $

a Exclusively for by-catches. No directed fisheries are permitted under this quota.

SpeciesBlue lingMolva dypterygia		ZoneUnion and international waters of II and IV(BLI/24-)
Denmark	4	Precautionary TAC
Germany	4	
Ireland	4	
France	23	
United Kingdom	14	
a Exclusively for by-catches.	No directed fisheries are permitte	d under this quota.

Others	4 ^a
Union	53
TAC	53

a Exclusively for by-catches. No directed fisheries are permitted under this quota.

SpeciesBlue ling <i>Molve</i>	a dypterygia	ZoneUnion and international waters of III(BLI/03-)
Denmark	3	Precautionary TAC
Germany	2	
Sweden	3	
Union	8	
TAC	8	
SpeciesLing <i>Molva mo</i>	lva	ZoneUnion and international waters of I and II(LIN/1/2.)
Denmark	8	Analytical TAC
Germany	8	
France	8	
United Kingdom	8	
Others	4ª	
Union	36	
TAC	36	

a Exclusively for by-catches. No directed fisheries are permitted under this quota.

SpeciesLing <i>Molva mol</i>	lva	ZoneIIIa; Union waters of IIIbcd(LIN/3A/BCD)
Belgium	6ª	Analytical TAC
Denmark	50	
Germany	6 ^a	
Sweden	19	
United Kingdom	6 ^a	
Union	87	
TAC	87	

a Quota may be fished in Union waters of IIIa and Union waters of IIIbcd only.

[^{F7} Species:	Ling <i>Molva molva</i>		Zone:	Union waters of IV(LIN/04- C.)
Belgium		16		
Denmark		243		

Germany	many		50		
France	France		35		
The Netherlands		5	;		
Sweden		1	0		
United Kingdom		1	869		
Union	-	2	2 428		
TAC		2	2 428		Analytical TAC]
SpeciesLing <i>Mol</i> y	va molva	I		ZoneUn internat V(LIN/0	ional waters of
Belgium		9		Precaution	nary TAC
Denmark		6			
Germany		6			
France		6			
United Kingdom		6			
Union		33			
TAC		33			
[^{F7} Species:	Ling <i>Molve</i>				international waters of VI, VII, VIII, IX, X, XII and XIV(LIN/6X14.)
Belgium		3	2		
Denmark		6)		
Germany		1	15		
Spain		2	2 332		
France		2	2 487		
Ireland		6	523		
Portugal		6)		
United Kingdom 2 8		2 863			
Union	ion 8 46		3 464		
Norway		5	5 500 ^{abc}		
Faroe Islands		2	200 ^{de}		
ТАС		1	4 164		Analytical TAC Article 11 of this Regulation applies

Special condition: of which an incidental catch of other species of 25 % per ship, at any moment, is authorised in Vb, VI and VII. However, this percentage may be exceeded in the first 24 hours following the beginning of the fishing on a specific ground. The total incidental catch of other species in VI and VII shall not exceed the following amount in tonnes (OTH/*6X14.):
 2 000

b Including tusk. The quotas for Norway shall only be fished with long-lines in Vb, VI and VII, and they amount to:

Ling (LIN/*5B67-)	5 500
Tusk (USK/*5B67-)	2 923

c The ling and tusk quotas for Norway are interchangeable up to the following amount, in tonnes: 3 000

d Including tusk. To be fished in VIb and VIa north of 56° 30' N (LIN/*6BAN.).

e Special condition: of which an incidental catch of other species of 25 % per ship, at any moment, is authorised in VIa and VIb. However, this percentage may be exceeded in the first 24 hours following the beginning of the fishing on a specific ground. The total incidental catch of other species in VIa and VIb shall not exceed the following amount in tonnes (OTH/ *6AB.):
 75]

[^{F7} Species:	Ling <i>Molva molv</i>	va	Zone:	Norwegian waters of IV(LIN/04-N.)
Belgium		7		
Denmark		835		
Germany		23		
France		9		
The Netherlands		1		
United Kingdom		75		
Union		950		
TAC	obster <i>Nephrops n</i>	Not relevant	Zon	Analytical TAC Article 3 of Regulation (EC) No 847/96 shall not apply Article 4 of Regulation (EC) No 847/96 shall not apply] eIIIa; Union
Speciesnorway	obster <i>wephrops</i> n	lorvegicus	wate	errs of Subdivisions 2(NEP/3A/BCD)
Denmark	3 688	3	Analy	rtical TAC
Germany	11			
Sweden	1 320)		
Union	5 019)		
TAC	5 019	5 019		
SpeciesNorway lobster <i>Nephrops norvegicus</i>				eUnion waters of IIa IV(NEP/2AC4-C)

Denmark 811 Germany 12 France 24 The Netherlands 417 United Kingdom 13 424 Union 15 499 TAC 15 499 If"Species: Norway lobsterNephrops norvegicus Zone: Norwegian waters of IV(NEP/04-N.) Denmark 947 Germany 0 United Kingdom 53 Union 1 000 Analytical TAC Article 3 of Regulation (EC) No 847/96 shall not apply] SpeciesNorway lobsterNephrops norvegicus XoneVI; Union and international waters of Vb(NEP/5BC6.) Spain 31 Analytical TAC France 124 Union 14 925 Union 14 925	Belgium		811			Analytical	TAC
Germany 12 France 24 The Netherlands 417 United Kingdom 13 424 Union 15 499 TAC 15 499 TAC 15 499 I [*] Species: Norway lobsterNephrops norvegicus Zone: Norwegian waters of IV(NEP/04-N.) Denmark 947 Germany 0 United Kingdom 53 United Kingdom 1 000 TAC 1 000 TAC S3 United Kingdom 1 000 TAC Not relevant Analytical TAC Article 3 of Regulation (EC) No 847/96 shall not apply] SpeciesNorway lobsterNephrops norvegicus Software							inte
France24The Netherlands417United Kingdom13 424Union15 499TAC15 499TAC15 499I ^r Species:Norway lobsterNephrops norvegicusZone:Norwagious947Germany0United Kingdom53Union1 000TAC1 000TACNot relevantAnalytical TAC Regulation (EC) No 847/96 shall not applySpeciesNorway lobsterNephrops norvegicusZoneVI; Union and international waters of V(NEP/5BCG.)Spain31France124Ireland207Union14 925Union15 287							
The Netherlands 417 United Kingdom 13 424 Union 15 499 TAC 15 499 I ^r Species: Norway lobster.Nephrops norvegicus Zone: Norwegian waters of IV(NEP/04-N.) Denmark 947 Image: Comparison of the second							
United Kingdom13 424Union15 499TAC15 499TAC15 499If"Species:Norway lobster.Nephrops norvegicusZone:Norwegian waters of IV(NEP/04-N.)Denmark947Germany0United Kingdom53Union1 000TACNot relevantAnalytical TAC Article 3 of Regulation (EC) No 847/96 shall not apply Article 4 of Regulation (EC) No 847/96 shall not apply 						_	
Initial StateTAC15 499TAC15 499TACNorway lobster/lephrops norvegicusZone:Norwegian waters of IV(NEP/04-N.)Denmark947Germany0United Kingdom53Union1 000TACNot relevantAnalytical TAC Article 3 of Regulation (EC) No 847/96 shall not apply Article 4 of Regulation (EC) No 847/96 shall not apply]SpeciesNorway lobster/lephrops norvegicusZoneVI; Union and international waters of Vb(NEP/5BC6.)Spain31France124Ireland207United Kingdom14 925Union15 287							
TAC 15 499 TAC 15 499 TAC 15 499 It ^{P7} Species: Norway lobster/vephrops norvegicus Zone: Norwegian waters of IV(NEP/04-N.) Denmark 947 Image: Constraint of the second se						_	
If TS Species:Norway lobster Nephrops norvegicusZone:Norwegian waters of IV(NEP/04-N.)Denmark947 $\ \ \ \ \ \ \ \ \ \ \ \ \ $	Union		15 49	99			
Image: Norvegicus waters of IV(NEP/04-N.) Denmark 947 Germany 0 United Kingdom 53 Union 1 000 TAC Not relevant Analytical TAC Article 3 of Regulation (EC) No 847/96 shall not apply Article 4 of Regulation (EC) No 847/96 shall not apply] SpeciesNorway lobster/Vephrops norvegicus ZoneVI; Union and international waters of Vb(NEP/5BC6.) Spain 31 France 124 United Kingdom 14 925 United Kingdom 15 287	TAC						
Germany 0 United Kingdom 53 Union 1 000 TAC Not relevant Analytical TAC Article 3 of Regulation (EC) No 847/96 shall not apply Article 4 of Regulation (EC) No 847/96 shall not apply] SpeciesNorway lobsterNephrops norvegicus ZoneV1; Union and international waters of Vb(NEP/5BC6.) Spain 31 France 124 Ireland 207 Union 15 287	[^{F7} Species:			Nephrops	Zon	e:	waters of
United Kingdom53United Kingdom1000TACNot relevantAnalytical TAC Article 3 of Regulation (EC) No 847/96 shall not apply Article 4 of Regulation (EC) No 847/96 shall not apply]SpeciesNorway lobsterNephrops norvegicusZoneVI; Union and international waters of Vb(NEP/5BC6.)Spain31France124Ireland207United Kingdom14 925Union15 287	Denmark			947			
Union1 000TACNot relevantAnalytical TAC Article 3 of Regulation (EC) No 847/96 shall not apply Article 4 of Regulation (EC) No 847/96 shall not apply]SpeciesNorway lobsterNephrops norvegicusZoneVI; Union and international waters of Vb(NEP/5BC6.)Spain31France124Ireland207United Kingdom14 925Union15 287	Germany			0			
TACNot relevantAnalytical TAC Article 3 of Regulation (EC) No 847/96 shall not apply Article 4 of Regulation (EC) No 847/96 shall not apply]SpeciesNorway lobsterNephrops norvegicusZoneVI; Union and international waters of Vb(NEP/5BC6.)Spain31France124Ireland207United Kingdom14 925Union15 287	United Kingdom			53			
Article 3 of Regulation (EC) No 847/96 shall not apply Article 4 of Regulation (EC) No 847/96 shall not apply]SpeciesNorway lobsterNephrops norvegicusZoneVI; Union and international waters of Vb(NEP/5BC6.)Spain31France124Ireland207United Kingdom14 925Union15 287	Union			1 000			
International waters of Vb(NEP/5BC6.)Spain31France124Ireland207United Kingdom14 925Union15 287	TAC			Not relevant			Article 3 of Regulation (EC) No 847/96 shall not apply Article 4 of Regulation (EC) No 847/96 shall
France124Ireland207United Kingdom14 925Union15 287	SpeciesNorway lobster <i>Nephrops n</i>		orvegicus		internatio	onal waters of	
Ireland207United Kingdom14 925Union15 287	Spain		31			Analytical	TAC
United Kingdom14 925Union15 287	France		124				
Union 15 287	Ireland	207					
	United Kingdom 14 925		25		-		
TAC 15 287	Union 15 287		37		1		
	ТАС		15 28	37		-1	

SpeciesNorway lobsterNeph	ZoneVII(NEP/07.)	
Spain	1 259	Analytical TAC
France	5 104	Article11 of this Regulation applies
Ireland	7 741	
United Kingdom	6 885	
Union	20 989	
TAC	20 989	

Special condition: Within the limits of the abovementioned quotas, no more than the quantities given below may be taken in the following zone:

	Functional Unit 16 of ICES Subarea VII(NEP/*07U16)
Spain	557
France	349
Ireland	671
United Kingdom	271
Union	1 848

SpeciesNorway lobster <i>Nephrops norvegicus</i>					Ia, VIIIb, VIIId (e(NEP/8ABDE.)	
Spain		234			Analytical TAC	
France		3 665	, 			
Union		3 899)		-	
TAC		3 899)			
SpeciesNorway	lobster <i>Nephi</i>	rops n	orvegicus		ZoneVII	Ic(NEP/08C.)
Spain		64			Analytica	l TAC
France		3				
Union		67				
TAC		67			-	
SpeciesNorway	lobster <i>Nephi</i>	rops n	orvegicus		waters o	and X; Union f CECAF EP/9/3411)
Spain		55			Analytical TAC	
Portugal		166				
Union		221				
TAC		221			_	
[^{F7} Species:	Northern J <i>borealis</i>	Northern prawn <i>Pandalus</i> Zon borealis			e:	IIIa(PRA/03A.)
Denmark			2 308			
Sweden	Sweden 1 243					
Union 3 551						

TAC		6 650			Analytical TAC
					Article 3 of Regulation (EC)
					No 847/96 shall
					not apply Article 4 of
					Regulation (EC)
					No 847/96 shall
					not apply]
SpeciesNorthern	ı prawn <i>Pan</i> d	dalus borealis			n waters of IIa RA/2AC4-C)
Denmark		1 818		Analytical '	ТАС
The Netherlands		17			
Sweden		73			
United Kingdom		538		_	
Union		2 446			
TAC		2 446			
[^{F7} Species:	Northern <i>borealis</i>	orthern prawn <i>Pandalus</i> realis		e:	Norwegian waters south of 62°
Denmark		357			N(PRA/04-N.)
Sweden		123ª			
Union		480			
TAC		Not relevant			Analytical TAC
					Article 3 of
					Regulation (EC) No 847/96 shall
					not apply
					Article 4 of
					Regulation (EC) No 847/96 shall
					not apply
		, whiting and saithe are to be c	ounted agair		
Species"Penaeus	s" shrimps <i>P</i>	enaeus spp.		ZoneFren waters(PE	ch Guiana EN/FGU.)
France To be		To be established ^{ab}		Precautionary TAC	
Union To be		To be established ^{bc}	e established ^{bc}		
TAC To be		To be established ^{bc}	e established ^{be}		
a Article 6 of this Re	gulation applies.				
		and Penaeus brasiliensis is pro		aters less than 30	metres deep.
		nined in accordance with footno			Chagomal-(DI E/02 AN)
[^{F7} Species:	ronectes platessa	Zon	e:	Skagerrak(PLE/03AN.)	

Belgium		60				
Denmark		7 830				
Germany		40				
The Netherlands		1 506				
Sweden		419				
Union	-	9 855				
TAC		10 056			Analytical TAC Article 3 of Regulation (EC) No 847/96 shall not apply Article 4 of Regulation (EC) No 847/96 shall not apply]	
SpeciesPlaicePla	euronectes pl	latessa		ZoneKatt	tegat(PLE/03AS.)	
Denmark		1 922				
Germany		22			of Regulation (EC) 5 shall not apply of Regulation (EC)	
Sweden		216	Article 4 d			
Union		2 160	No 847/96 shall not app		shall not apply	
TAC		2 160				
[^{F7} Species:	Plaice <i>Pleuronectes platesse</i>		Zon	e:	IV; Union waters of IIa; that part of IIIa not covered by the Skagerrak and the Kattegat(PLE/2A3AX4	
Belgium		6 407ª				
Denmark		20 823ª				
Germany		6 007ª				
France		1 202ª				
The Netherlands		40 045 ^a				
documented fisher	ies an additional a	State may grant to vessels flyin Illocation within an overall lim ter II of Title II of this Regulat	nit of 5 % of 1	d participating in the quota allocate	trials on fully ed to that Member State,	

Special condition:

Within the limits of the abovementioned quotas, no more than the quantities given below may be taken in the following zone:

	Norwegian waters of IV(PLE/*04N-)
Union	42 723

United Kingdom	29 633ª	
Union	104 117	
Norway	7 514	
TAC	111 631	Analytical TAC]

a In addition to this quota, a Member State may grant to vessels flying its flag and participating in trials on fully documented fisheries an additional allocation within an overall limit of 5 % of the quota allocated to that Member State, under the conditions set out in Chapter II of Title II of this Regulation.

Special condition:

Within the limits of the abovementioned quotas, no more than the quantities given below may be taken in the following zone:

Union 42 723			n waters of IV(PLE/*0	94N-)		
SpeciesPlaice <i>Pleuronectes platessa</i>				internati of Vb; in	Union and ional waters iternational f XII and E/56-14)	
France		9		Precaution	nary TAC	
Ireland		261				
United Kingdon	n	388				
Union		658				
TAC		658				
SpeciesPlaice	Pleuronectes pl	latessa		ZoneVII	a(PLE/07A.)	
Belgium		31	Analytical TAC		l TAC	
France		14 854 9 312				
Ireland						
The Netherland	s					
United Kingdon	n					
Union		1 220				
TAC		1 220				
SpeciesPlaice	Pleuronectes pl	latessa		ZoneVII VIIc(PL		
France		11			Precautionary TAC	
Ireland		63		Article 11 applies	Article 11 of this Regulation	
Union 74 TAC 74		74	74			
[^{F7} Species:	PlaicePleu	nice <i>Pleuronectes platessa</i> Zon		Zone:	VIId and VIIe(PLE/7DE.)	
				s flag and participating 1° of the quota allocation	in trials on fully	

documented fisheries an additional allocation within an overall limit of 1 % of the quota allocated to that Member State, under the conditions set out in Chapter II of Title II of this Regulation.]

Belgium	8	71ª			
France		903ª			
United Kingdom		548ª			
Union		322			
TAC	5	322		Analytical TAC	
a In addition to this quota, a M documented fisheries an aduunder the conditions set out	ditional allocation wi	ithin an overall li	nit of 1 % of the q	ticipating in trials on fully uota allocated to that Member State,	
SpeciesPlaicePleurone	ectes platessa			ZoneVIIf and VIIg(PLE/7FG.)	
Belgium	69		A	nalytical TAC	
France	125				
Ireland	202				
United Kingdom	65				
Union	461				
TAC	461				
SpeciesPlaicePleurone	ectes platessa			ConeVIIh, VIIj and /IIk(PLE/7HJK.)	
Belgium	8	8		nalytical TAC	
France	17	17		Article 11 of this Regulation applies	
Ireland	59		I		
The Netherlands	34				
United Kingdom	17				
Union	135	135			
TAC	135				
SpeciesPlaice <i>Pleurone</i>	ectes platessa		U	ConeVIII, IX and X; Jnion waters of CECAF 4.1.1(PLE/8/3411)	
Spain	66		Pr	recautionary TAC	
France	263				
Portugal	66				
Union	395	395			
TAC	395				
SpeciesPollack <i>Pollachius pollachius</i>			iı o w	ConeVI; Union and nternational waters f Vb; international vaters of XII and XIV(POL/56-14)	
Spain	6		Pr	recautionary TAC	

France	190	
Ireland	56	
United Kingdom	145	
Union	397	
TAC	397	
SpeciesPollackPollach	ius pollachius	ZoneVII(POL/07.)
Belgium	420ª	Precautionary TAC
Spain	25ª	Article 11 of this Regulation applies
France	9 667ª	
Ireland	1 030ª	
United Kingdom	2 353ª	
Union	13 495ª	
TAC	13 495	

a Special condition: of which up to 2 % may be fished in: VIIIa, VIIIb, VIIId and VIIIe (POL/*8ABDE).

SpeciesPollack	ZoneVIIIa, VIIIb, VIIId and VIIIe(POL/8ABDE.)	
Spain	252	Precautionary TAC
France 1 230		
Union	1 482	
TAC	1 482	
SpeciesPollack	Pollachius pollachius	ZoneVIIIc(POL/08C.)
Spain	208	Precautionary TAC
France	23	
Union	231	
TAC	231	
SpeciesPollack	ZoneIX and X; Union waters of CECAF 34.1.1(POL/9/3411)	
Spain	273ª	Precautionary TAC
Portugal	9ª	
Union	282ª	
TAC 282		
a Special condition	n: of which up to 5 % may be fished	on waters of VIIIc (POL/*08C.).
[^{F7} Species: Saithe <i>Pollachius virens</i>		Zone: IIIa and IV; Union waters of IIa,

a May only be taken in Union waters of IV and in IIIa (POK/*3A4-C). Catches taken within this quota are to be deducted from Norway's share of the TAC.]

		IIIb, IIIc and Subdivisions 22-32(POK/2A34.)
Belgium	27	
Denmark	3 189	
Germany	8 054	
France	18 953	
The Netherlands	81	
Sweden	438	
United Kingdom	6 175	
Union	36 917	
Norway	40 619 ^a	
TAC	77 536	Analytical TAC

a May only be taken in Union waters of IV and in IIIa (POK/*3A4-C). Catches taken within this quota are to be deducted from Norway's share of the TAC.]

[^{F7} Species: Saithe <i>Pollachius</i>		s virens	Zone:	VI; Union and international waters of Vb, XII and XIV(POK/56-14)	
Germany		367			
France		3 647			
Ireland		403			
United Kingdom	-	3 128			
Union		7 545			
Norway		500ª			
TAC		8 045		Analytical TAC	

a To be fished north of 56° 30' N (POK/*5614N).]

[^{F7} Species:	Saithe <i>Pollachius virens</i>	Zone:	Norwegian waters south of 62° N(POK/04-N.)
Sweden	880ª		
Union	880		
TAC	Not relevant		Analytical TAC Article 3 of Regulation (EC) No 847/96 shall not apply
a By-catches of co	bd, haddock, pollack and whiting are to be counte	d against the quota for t	

						Article 4 of Regulation (EC) No 847/96 shall not apply
a By-catches of cod	, haddock, pollack	and whi	ting are to be counted	against the	quota for these s	pecies.]
SpeciesSaithe <i>Po</i>	ollachius vire	ns			Union wa	, VIII, IX and X; aters of CECAF DK/7/3411)
Belgium		6			Precaution	
France		1 245		Article 11 applies	of this Regulation	
Ireland		1 491				
United Kingdom		434				
Union		3 176	j			
TAC		3 176	j		-	
SpeciesTurbot a rhombus	and brill <i>Psett</i>	a max	ima and Scopth	almus	and IV(T	on waters of IIa 'UR/2AC4-C) for BLL/2AC4-C) for
Belgium		340			Precaution	ary TAC
Denmark		727				
Germany		186				
France		88				
The Netherlands		2 579				
Sweden		5				
United Kingdom		717				
Union		4 642				
TAC		4 642	2			
[^{F10} Species:	Skates and	l rays	Rajiformes	Zon	e:	Union waters of IIa and IV(SRX/2AC4- C)
Belgium			233 ^{abc}			
Denmark			9 ^{abc}			1
Germany	_		11 ^{abc}			
			⊥ LJN/2AC4-C), thornba Raja montagui) (RJM/			2AC4-C), blonde ray (<i>Raja</i> eparately.
			orise more than 25 % b ssels over 15 metres' l			tained on board per
ray (Amblyraja ra	<i>diata</i>). When acciden shall be encoura	lentally o	atis) complex (Dipture caught, these species sl evelop and use technic	hall not be l	narmed. Specime	

France		36 ^{abc}				
Th	e Netherlands		198 ^{abc}			
United Kingdom		895 ^{abc}				
Un	ion		1 382 ^{ac}			
TA	C		1 382 ^e			Precautionary TAC
a	a Catches of cuckoo ray (<i>Leucoraja naevus</i>) (RJN/2AC4-C), thornback ray (<i>Raja clavata</i>) (RJC/2AC4-C), blonde ray (<i>Raja brachyura</i>) (RJH/2AC4-C) and spotted ray (<i>Raja montagui</i>) (RJM/2AC4-C) shall be reported separately.					
b	By-catch quota. These species shall no fishing trip. This condition applies only					ined on board per
c	c Shall not apply to common skate (<i>Dipturus batis</i>) complex (<i>Dipturus</i> cf. <i>flossada</i> and <i>Dipturus</i> cf. <i>intermedia</i>) and starry ray (<i>Amblyraja radiata</i>). When accidentally caught, these species shall not be harmed. Specimens shall be promptly released. Fishermen shall be encouraged to develop and use techniques and equipment to facilitate the rapid and safe release of the species.]					
Sp	eciesSkates and rays <i>Rajifor</i>	rmes			ZoneUnio IIIa(SRX/	n waters of 03A-C.)
De	nmark	37 ^{ab}		Precautionary TA		ry TAC
Sw	reden	10 ^{ab}				
Union 47 ^{ab}						
TAC 47 ^b						
a	Catches of cuckoo ray (<i>Leucoraja naevus</i>) (RJN/03A-C.), blonde ray (<i>Raja brachyura</i>) (RJH/03A-C.) and spotted ray (<i>Raja montagui</i>) (RJM/03A-C.) shall be reported separately.					
b	Shall not apply to common skate (<i>Dipturus batis</i>) complex (<i>Dipturus of, flossada</i> and <i>Dipturus of, intermedia</i>), thornback					

ray (*Raja clavata*) and starry ray (*Amblyraja radiata*). When accidentally caught, these species shall not be harmed. Specimens shall be promptly released. Fishermen shall be encouraged to develop and use techniques and equipment to facilitate the rapid and safe release of the species.

SpeciesSkates and rays	Rajiformes	ZoneUnion waters of VIa, VIb, VIIa-c and VIIe- k(SRX/67AKXD)
Belgium	725 ^{abc}	Precautionary TAC
Estonia	4 ^{abc}	Article 11 of this Regulation applies
France	3 255 ^{abc}	
Germany	10 ^{abc}	
Ireland	1 048 ^{abc}	
Lithuania	17 ^{abc}	
The Netherlands	3 ^{abc}	
Portugal	18 ^{abc}	
Spain	876 ^{abc}	
United Kingdom	2 076 ^{abc}	
Union	8 032 ^{abc}	

TA	С	8 032 ^b					
a	(Raja brachyura) (RJH/67AKXD), s	<i>aevus</i>) (RJN/67AKXD), thornback ray (<i>Raj</i> spotted ray (<i>Raja montagui</i>) (RJM/67AKX) <i>cularis</i>) (RJI/67AKXD) and shagreen ray (D), small-eyed ray (<i>Raja microocellata</i>)				
b	Shall not apply to undulate ray (<i>Raja undulata</i>), common skate (<i>Dipturus batis</i>) complex (<i>Dipturus cf. flossada</i> and <i>Dipturus cf. intermedia</i>), Norwegian skate (<i>Raja (Dipturus) nidarosiensis</i>) and white skate (<i>Raja alba</i>). When accidentally caught, these species shall not be harmed. Specimens shall be promptly released. Fishermen shall be encouraged to develop and use techniques and equipment to facilitate the rapid and safe release of the species.						
c	c Special condition: of which up to 5 % may be fished in Union waters of VIId (SRX/*07D.). Catches of cuckoo ray (<i>Leucoraja naevus</i>) (RJN/*07D.), thornback ray (<i>Raja clavata</i>) (RJC/*07D.), blonde ray (<i>Raja brachyura</i>) (RJH/*07D.), spotted ray (<i>Raja montagui</i>) (RJM/*07D.), small-eyed ray (<i>Raja microocellata</i>) (RJE/*07D.), sandy ray (<i>Raja circularis</i>) (RJI/*07D.) and shagreen ray (<i>Raja fullonica</i>) (RJF/*07D.) shall be reported separately.						
Sp	beciesSkates and rays <i>Rajif</i>	ormes	ZoneUnion waters of VIId(SRX/07D.)				
Be	lgium	72 ^{abc}	Precautionary TAC				
Fra	ince	602 ^{abc}	-				
Th	e Netherlands	4 ^{abc}	-				
Un	ited Kingdom	120 ^{abc}	-				
Union		798 ^{abc}	-				
TAC 798 ^b			-				
a		<i>aevus</i>) (RJN/07D.), thornback ray (<i>Raja cla</i> (<i>Raja montagui</i>) (RJM/07D.) and small-ey					
b	ray (Raja undulata) and starry ray (A	<i>ipturus batis</i>) complex (<i>Dipturus cf. flossad</i> <i>Imblyraja radiata</i>). When accidentally cause d. Fishermen shall be encouraged to develo f the species.	ght, these species shall not be harmed.				
c	Catches of Cuckoo ray (Leucoraja n	% may be fished in Union waters of VIa, V <i>aevus</i>) (RJN/*67AKD), thornback ray (<i>Raj</i> potted ray (<i>Raja montagui</i>) (RJM/*67AKD parately.	a clavata) (RJC/*67AKD), blonde ray				
Sp	beciesSkates and rays <i>Rajif</i>	ormes	ZoneUnion waters of VIII and IX(SRX/89-C.)				
Be	lgium	7 ^{ab}	Precautionary TAC				
Fra	ince	1 298 ^{ab}					
Po	rtugal	1 051 ^{ab}					
Sp	ain	1 057 ^{ab}					
United Kingdom		7 ^{ab}					
Un	ion	3 420 ^{ab}					
a	Catches of cuckoo ray (<i>Leucoraja naevus</i>) (RJN/89-C.), blonde ray (<i>Raja brachyura</i>) (RJH/89-C.) and thornback ray (<i>Raja clavata</i>) (RJC/89-C.) shall be reported separately.						
b	Shall not apply to undulate ray (<i>Raja undulata</i>),common skate (<i>Dipturus batis</i>) complex (<i>Dipturus cf. flossada</i> and <i>Dipturus cf. intermedia</i>) and white skate (<i>Raja alba</i>). When accidentally caught, these species shall not be harmed. Specimens shall be promptly released. Fishermen shall be encouraged to develop and use techniques and equipment to facilitate the rapid and safe release of the species.						

TAC	3 420 ^b	

a Catches of cuckoo ray (*Leucoraja naevus*) (RJN/89-C.), blonde ray (*Raja brachyura*) (RJH/89-C.) and thornback ray (*Raja clavata*) (RJC/89-C.) shall be reported separately.

b Shall not apply to undulate ray (*Raja undulata*),common skate (*Dipturus batis*) complex (*Dipturus cf. flossada* and *Dipturus cf. intermedia*) and white skate (*Raja alba*). When accidentally caught, these species shall not be harmed. Specimens shall be promptly released. Fishermen shall be encouraged to develop and use techniques and equipment to facilitate the rapid and safe release of the species.

[^{F7} Species:	Greenland halib hippoglossoides	out <i>Reinhardtius</i>	Zone:	Union waters of IIa and IV; Union and international waters of Vb and VI(GHL/2A- C46)
Denmark		11		
Germany	_	20		
Estonia		11		
Spain		11		
France		185		
Ireland		11		
Lithuania		11		
Poland		11		
United Kingdom		729		
Union		1 000		
Norway		1 000ª		
TAC	-	2 000		Analytical TAC
a To be taken in Unio	on waters of IIa and VI. In	VI this quantity may onl	y be fished with lon	g-lines (GHL/*2A6-C).]
[^{F11} Species:	MackerelScomb	er scombrus	Zone:	IIIa and

[^{F11} Species:	Mackerel <i>Scomb</i>	er scombrus	Zone:	IIIa and IV; Union waters of Iia, IIIb, IIIc and Subdivisions 22-32(MAC/2A34.)
Belgium		768 ^{bd}		
Denmark		26 530 ^{bd}		
Germany	-	800 ^{bd}		
France		2 417 ^{bd}		
The Netherlands		2 434 ^{bd}		
Sweden		7 101 ^{abd}		
United Kingdom		2 254 ^{bd}		

Un	ion	42 304 ^{abd}			
No	orway	256 936°			
TA	.C	Not relevant		Analytical TAC]	
a	 a Special condition: including the following tonnage to be taken in Norwegian waters south of 62° N (MAC/*04N-): 247 When fishing under this special condition, by-catches of cod, haddock, pollack and whiting and saithe are to be coun against the quotas for these species. 				
b	May also be taken in Norwegian waters of Iv	ra (MAC/*4AN.).			
c	To be deducted from Norway's share of the TAC (access quota). This amount includes the following Norwegian share in the North Sea TAC: 74 500 This quota may be fished in Iva only (MAC/*04A.), except for the following amount, in tonnes, which may be fished in IIIa (MAC/*03A.): 3 000				
d	May also be taken in Faroese waters as a Union access quota for quota holders in this TAC area and also for quota holders in TAC area VI, VII, VIIIa, VIIIb, VIIId and VIIIe; Union and international waters of Vb; international waters of Iia, XII and XIV, and up to the following maximum amount for the Union (MAC/*FRO): 46 850				

Special condition:

within the limits of the abovementioned quotas, no more than the quantities given below may be taken in the following zones:

	IIIa(MAC/ *03A.)	IIIa and Ivbc(MAC/ *3A4BC)	Ivb(MAC. *04B.)	/	Ivc(MAC/ *04C.)	VI, international waters of Iia, from 1 January to 31 March 2014 and in December 2014(MAC/ *2A6.)
Denmark	0	4 130	0		0	15 918
France	0	490	0		0	0
The Netherlands	0	490	0		0	0
Sweden	0	0	390		10	4 112
United Kingdom	0	490	0		0	0
Norway	3 000	0	0		0	0
[^{F11} Species:	Macker	elScomber scom	lorus	Zon	e.	VI, VII, VIIIa, VIIIb, VIIId and VIIIe; Union and international waters of Vb; international waters of Iia, XII and XIV(MAC/2CX14-)
Germany		31 490) ^d			
Spain		33 ^d				
Estonia		262 ^d				
France		20 996	^d			

Ireland	104 967 ^d	
Latvia	194 ^d	
Lithuania	194 ^d	
The Netherlands	45 922 ^d	
Poland	2 217 ^d	
United Kingdom	288 666 ^d	
Union	494 941 ^d	
Norway	22 179 ^{ab}	
Faroe Islands	46 850°	
TAC	Not relevant	Analytical TAC]

a May be fished in Iia, Via north of 56°30' N, Iva, VIId, VIIe, VIIf and VIIh (MAC/*AX7H).

b The following additional amount of access quota, in tonnes, may be fished by Norway North of 56° 30' N and counted against its catch limit (MAC/*N5630): 51 387

51 387

c This quota is an access quota and is to be deducted from the Faroe Islands Coastal State quota. It may be fished in Via north of 56° 30' N (MAC/*6AN56), but also from 1 October to 31 December in Iia, Iva north of 59° (EU zone) (MAC/*24N59).

d May also be taken in Faroese waters as an Union access quota for quota holders in this TAC area and also for quota holders in TAC area IIIa and IV; Union waters of Iia, IIIb, IIIc and Subdivisions 22-32, and up to the following maximum amount for the Union (MAC/*FRO): 46 850

Special condition:

within the limits of the abovementioned quotas, no more than the quantities given below may be taken in the following zones and periods:

	Union and Norwegian waters of Iva. During the periods from 1 January to 15 February 2014 and from 1 September to 31 December 2014(MAC/*4A-EN)	Norwegian waters of Iia(MAC/ *2AN-)
Germany	19 005	2 557
France	12 671	1 703
Ireland	63 351	8 524
The Netherlands	27 715	3 727
United Kingdom	174 223	23 445
Union	296 965	39 956

[^{F7} Species:	Mackerel <i>Scomb</i>	er scombrus	Zone:	VIIIc, IX and X; Union waters of CECAF 34.1.1(MAC/8C3411)
Spain		46 677ª		
France		310 ^a		
Portugal		9 648ª		
Union		56 635		
TAC		Not relevant		Analytical TAC]

a Special condition: quantities subject to exchanges with other Member States may be taken in VIIIa, VIIIb and VIIId (MAC/*8ABD.). However, the quantities provided by Spain, Portugal or France for exchange purposes and to be taken in VIIIa, VIIIb and VIIId shall not exceed 25 % of the quotas of the donor Member State.

Special condition:

Within the limits of the abovementioned quotas, no more than the quantities given below may be taken in the following zone:

				.)	
		3 920			
France					
		810			
[^{F7} Species: Mackerel <i>Scomber scomb</i>			Zone	:	Norwegian waters of IIa and IVa(MAC/2A4A- N)
	19 437ª				
	19 437ª				
	Not relevant				Analytical TAC
/*02A.) and IVa (MAC/*4A.) s	hall be repo	orted separ	ately.]	
SpeciesCommon soleSolea solea				waters of	Union Subdivisions L/3A/BCD)
297				Analytical	ТАС
	/*02A.) and IVa (Solea solea	19 437 ^a 19 437 ^a Not relev /*02A.) and IVa (MAC/*4A.) s Solea solea	3 920 26 810 EkerelScomber scombrus 19 437 ^a 19 437 ^a Not relevant /*02A.) and IVa (MAC/*4A.) shall be reported by the second se	3 920 26 810 EkerelScomber scombrus Zone 19 437 ^a 19 437 ^a 19 437 ^a Not relevant /*02A.) and IVa (MAC/*4A.) shall be reported separ Solea solea	26 810 EkerelScomber scombrus Zone: 19 437 ^a 19 437 ^a Not relevant /*02A.) and IVa (MAC/*4A.) shall be reported separately.] Solea solea ZoneIIIa; waters of 22-32(SOI)

Germany	17 ^a
The Netherlands	28 ^a
Sweden	11
Union	353
TAC	353

a Quota may be fished in Union waters of IIIa, Subdivisions 22-32 only.

[^{F7} Species:	Common sole	Solea solea	Zone:	Union waters of IIa and IV(SOL/24-C.)
Belgium		991		
Denmark	-	453		
Germany		793		
France	_	198		
The Netherlands	_	8 945		
United Kingdom		510		
Union		11 890		
Norway	-	10 ^a		
TAC		11 900		Analytical TAC
a May be fished only	y in Union waters of IV	(SOL/*04-C.).]		
SpeciesCommo	n sole <i>Solea solea</i>		interna of Vb; i waters	; Union and tional waters nternational of XII and DL/56-14)
Ireland	46		Precautio	onary TAC
United Kingdom	11			
Union	57			
TAC	57			
SpeciesCommon	n sole <i>Solea solea</i>		ZoneVI	Ia(SOL/07A.)
Belgium	23		Analytic	al TAC of Regulation (EC)
France	0		No 847/9	96 shall not apply
Ireland	41			of Regulation (EC) 96 shall not apply
The Netherlands	7		110 04775	o shan not apply
United Kingdom	24			
Union	95			
TAC	95			
SpeciesCommon	n sole <i>Solea solea</i>		ZoneVI VIIc(SC	Ib and DL/7BC.)
France	6			onary TAC
Ireland	36		Article I applies	1 of this Regulation
Union	42			
TAC	42			
SpeciesCommon				Id(SOL/07D.)
Belgium	13	03	Analytic	al TAC

France	2 605	
United Kingdom	930	-
Union	4 838	
TAC	4 838	
SpeciesCommon soleSolea	solea	ZoneVIIe(SOL/07E.)
Belgium	29 ^a	Analytical TAC
Belgium France	29 ^a 313 ^a	Analytical TAC
		Analytical TAC
France	313 ^a	Analytical TAC

a In addition to this quota, a Member State may grant to vessels flying its flag and participating in trials on fully documented fisheries an additional allocation within an overall limit of 5 % of the quota allocated to that Member State, pursuant to Chapter II of Title II of this Regulation.

SpeciesCommon soleSolea solea		ZoneVIIf and VIIg(SOL/7FG.)
Belgium	625	Analytical TAC
France	63	
Ireland	31	
United Kingdom	282	
Union	1 001	
TAC	1 001	
SpeciesCommon soleS	olea solea	ZoneVIIh, VIIj and VIIk(SOL/7HJK.)
Belgium	32	Analytical TAC
France	64	Article 11 of this Regulation applies
Ireland	171	
The Netherlands	51	
United Kingdom	64	
Union	382	
TAC	382	
SpeciesCommon soleS	olea solea	ZoneVIIIa and VIIIb(SOL/8AB.)
Belgium	47	Analytical TAC
Spain	9	
France	3 483	
The Netherlands	261	
Union	3 800	

TAC		3 800		
[^{F7} Species:	Sole <i>Solea</i>	spp.	Zone:	VIIIc, VIIId, VIIIe, IX and X; Union waters of CECAF 34.1.1(SOO/8CDE34)
Spain		403		
Portugal		669		
Union		1 072		
TAC		1 072		Precautionary TAC]
[^{F7} Species:		l associated by- prattus sprattus	Zone:	IIIa(SPR/03A.)
Denmark		22 300 ^a		
Germany		47ª		
Sweden		8 437ª		
Union		30 784		
TAC		33 280		Precautionary TAC

a At least 95 % of landings counted against this quota shall be of sprat. By-catches of dab, whiting and haddock to be counted against the remaining 5 % of the quota (OTH/*03A.).]

[^{F3} Species:	Sprat and associated by- catches <i>Sprattus sprattus</i>	Zone:	Union waters of IIa and IV(SPR/2AC4- C)
Belgium	1 546 ^b		
Denmark	122 383 ^b		
Germany	1 546 ^b		
France	1 546 ^b		
The Netherlands	1 546 ^b		
Sweden	1 330 ^{ab}		
United Kingdom	5 103 ^b		
Union	135 000		
Norway	9 000		
TAC	144 000		Analytical TAC

b At least 98 % of landings counted against this quota shall be of sprat. By-catches of dab and whiting to be counted against the remaining 2 % of the quota (OTH/*2AC4C).]

SpeciesSpratSprattus sprattus		ZoneVIId and VIIe(SPR/7DE.)
Belgium	26	Precautionary TAC
Denmark	1 674	
Germany	26	
France	361	
The Netherlands	361	
United Kingdom	2 702	
Union	5 150	
TAC	5 150	
SpeciesSpurdog/dogfishSqualus acanthias		ZoneUnion waters of IIIa(DGS/03A-C.)
Denmark	0	Analytical TAC
Sweden	0	Article 3 of Regulation (EC) No 847/96 shall not apply
Union	0	Article 4 of Regulation (EC)
TAC	0	No 847/96 shall not apply
SpeciesSpurdog/dogfi	sh <i>Squalus acanthias</i>	ZoneUnion waters of IIa and IV(DGS/2AC4-C)
Belgium	0 ^a	Analytical TAC
Denmark	0 ^a	Article 3 of Regulation (EC) No 847/96 shall not apply
Germany	0 ^a	Article 4 of Regulation (EC) No 847/96 shall not apply
France	0 ^a	
The Netherlands	0 ^a	
Sweden	0 ^a	
United Kingdom	0ª	
Union	0 ^a	
TAC	0 ^a	

a Catches taken with longlines of tope shark (*Galeorhinus galeus*), kitefin shark (*Dalatias licha*), bird beak dogfish (*Deania calcea*), leafscale gulper shark (*Centrophorus squamosus*), greater lanternshark (*Etmopterus princeps*), smooth lanternshark (*Etmopterus pusillus*), Portuguese dogfish (*Centroscymnus coelolepis*) and spurdog (*Squalus acanthias*) are included. When accidentally caught, these species shall not be harmed. Specimens shall be promptly released.

S	SpeciesSpurdog/dogfish <i>Squalus acanthias</i>		ZoneUnion and international waters of I, V, VI, VII, VIII, XII and XIV(DGS/15X14)
Be	elgium	0ª	Analytical TAC
a Catches taken with longlines of tope shark (<i>Galeorhinus galeus</i>), kitefin shark (<i>Dalatias licha</i>), bird beak dogfisl			(Dalatias licha), bird beak dogfish

a Catches taken with longlines of tope shark (*Galeorhinus galeus*), kitefin shark (*Dalatias licha*), bird beak dogfish (*Deania calcea*), leafscale gulper shark (*Centrophorus squamosus*), greater lanternshark (*Etmopterus princeps*), smooth lanternshark (*Etmopterus pusillus*), Portuguese dogfish (*Centroscymnus coelolepis*) and spurdog (*Squalus acanthias*) are included. When accidentally caught, these species shall not be harmed. Specimens shall be promptly released.

Germany	0ª	Article 3 of Regulation (EC) No 847/96 shall not apply
Spain	0 ^a	Article 4 of Regulation (EC)
France	0ª	No 847/96 shall not apply Article 11 of this Regulation
Ireland	0ª	applies.
The Netherlands	0ª	
Portugal	0 ^a	
United Kingdom	0 ^a	
Union	0 ^a	1
ТАС	0 ^a	

a Catches taken with longlines of tope shark (*Galeorhinus galeus*), kitefin shark (*Dalatias licha*), bird beak dogfish (*Deania calcea*), leafscale gulper shark (*Centrophorus squamosus*), greater lanternshark (*Etmopterus princeps*), smooth lanternshark (*Etmopterus pusillus*), Portuguese dogfish (*Centroscymnus coelolepis*) and spurdog (*Squalus acanthias*) are included. When accidentally caught, these species shall not be harmed. Specimens shall be promptly released.

[^{F7} Species:	Horse mackerel and associated by-catches <i>Trachurus</i> spp.	Zone:	Union waters of IVb, IVc and VIId(JAX/4BC7D)
Belgium	31°		
Denmark	13 397°		
Germany	1 183 ^{ac}		
Spain	249°		
France	1 111 ^{ac}		
Ireland	843°		
The Netherlands	8 065 ^{ac}		
Portugal	28°		
Sweden	75°		
United Kingdom	3 188 ^{ac}		
Union	28 170		
Norway	3 550 ^b		
ТАС	31 720		Precautionary TAC

a Special condition: up to 5 % of this quota fished in division VIId may be accounted for as fished under the quota concerning the zone: Union waters of IIa, IVa, VI, VIIa-c, VIIe-k, VIIIa, VIIIb, VIIId and VIIIe; Union and international waters of Vb; international waters of XII and XIV (JAX/*2A-14).

b May be fished in Union waters of IV but not in VIId (JAX/*04-C.).

c At least 95 % of landings counted against this quota shall be of horse mackerel. By-catches of boarfish, haddock, whiting and mackerel are to be counted against the remaining 5 % of the quota (OTH/*4BC7D).]

[_E ,	Species:		kerel and associated <i>Trachurus</i> spp.	Zone:	Union waters of IIa, IVa; VI, VIIa-c,VIIe- k, VIIIa, VIIIb, VIIId and VIIIe; Union and international waters of Vb; international waters of XII and XIV(JAX/2A-14)
De	nmark		11 432 ^{ac}		
Ge	rmany		8 920 ^{abc}		
Sp	ain		12 167°		
Fra	ince		4 591 ^{abc}		
Ire	land		29 708 ^{ac}		
Th	e Netherlands		35 790 ^{abc}		
Po	rtugal		1 172°		
Sw	reden		675 ^{ac}		
Un	ited Kingdom		10 757 ^{abc}		
Un	ion		115 212		
Fa	roe Islands		1 700 ^d		
TA	C		116 912		Analytical TAC
a			uota fished in Union waters of Il the zone of Union waters of IVb		ore 30 June 2014 may be accounted for Id (JAX/*4BC7D).
b	Special condition:	up to 5 % of this q	uota may be fished in VIId (JAX	K/*07D.).	
c			ainst this quota shall be of horse ast the remaining 5 % of the quot		y-catches of boarfish, haddock, whiting -14).
d	Limited to IVa, VIa	a (north of 560 30'	N only), VIIe, VIIf and VIIh.]	·	·
Sp	eciesHorse m	ackerel <i>Trach</i>	urus spp.		ZoneVIIIc(JAX/08C.)
Sp	ain		16 582 ^{ac}	I	Analytical TAC
Fra	ince		287ª		
Po	rtugal		1 639 ^{ac}		
Un	ion		18 508		
a	a Of which, notwithstanding Article 19 of Regulation (EC) No between 12 and 15 cm. For the purposes of the control of the of the landings shall be 1,20.				
b			of 30 March 1998 for the conserve les of marine organisms (OJ L 12		
c	• •	n: up to 5 % of this quota may be fished in IX (JAX/*09.).			

 \mathbf{c} Special condition: up to 5 % of this quota may be fished in IX (JAX/*09.).

TAC	18 508	

a Of which, notwithstanding Article 19 of Regulation (EC) No 850/98, no more than 5 % may consist of horse mackerel between 12 and 15 cm. For the purposes of the control of that quantity, the conversion factor to be applied to the weight of the landings shall be 1,20.

c Special condition: up to 5 % of this quota may be fished in IX (JAX/*09.).

SpeciesHorse mackerelTrachurus spp.		ZoneIX(JAX/09.)
Spain	9 055 ^{ab}	Analytical TAC
Portugal	25 945 ^{ab}	
Union	35 000	
TAC	35 000	

a Of which, notwithstanding Article 19 of Regulation (EC) No 850/98, no more than 5 % may consist of horse mackerel between 12 and 15 cm. For the purposes of the control of that quantity, the conversion factor to be applied to the weight of the landings shall be 1,20.

b Special condition: up to 5 % of this quota may be fished in VIIIc (JAX/*08C).

SpeciesHorse mackerel <i>Trachurus</i> spp.		ZoneX; Union waters of CECAF ^a (JAX/X34PRT)
Portugal	To be established ^{be}	Precautionary TAC
Union	To be established ^d	
TAC	To be established ^d	

a Waters adjacent to the Azores.

b Of which, notwithstanding Article 19 of Regulation (EC) No 850/98, no more than 5 % may consist of horse mackerel between 12 and 14 cm. For the purposes of the control of that quantity, the conversion factor to be applied to the weight of the landings shall be 1,20.

c Article 6 of this Regulation applies.

d Fixed at the same quantity as determined in accordance with footnote 3.

SpeciesHorse mackerel <i>Trachurus</i> spp.		ZoneUnion waters of CECAF ^a (JAX/341PRT)		
Portugal	To be established ^{be}	Precautionary TAC		
Union	To be established ^d			
TAC	To be established ^d			

a Waters adjacent to Madeira.
 b Of which, notwithstanding Article 19 of Regulation (EC) No 850/98, no more than 5 % may consist of horse mackerel between 12 and 14 cm. For the purposes of the control of that quantity, the conversion factor to be applied to the weight of the landings shall be 1,20.

c Article 6 of this Regulation applies.

d Fixed at the same quantity as determined in accordance with footnote 3.

SpeciesHorse mackerelTrachurus spp.

ZoneUnion waters of CECAF^a(JAX/341SPN)

a Waters adjacent to the Canary Islands.

b Article 6 of this Regulation applies.

c Fixed at the same quantity as determined in accordance with footnote 2.

b Council Regulation (EC) No 850/98 of 30 March 1998 for the conservation of fishery resources through technical measures for the protection of juveniles of marine organisms (OJ L 125, 27.4.1998, p. 1).

Spain	To be	To be established ^b		Precautionary TAC
Union	To be	To be established ^e		
TAC	To be	To be established ^e		
a Waters adjacent to	the Canary Islands.			
b Article 6 of this Re				
c Fixed at the same of	quantity as determined in a	accordance with footnote 2	2.	
[^{F7} Species:	• •	out and associated by- isopterus esmarki		: IIIa; Union waters of IIa and IV(NOP/2A3A4
Denmark		106 152ª		
Germany		20 ^{ab}		
The Netherlands	_	78 ^{ab}		
Union		106 250ª		
Norway		15 000		
Faroe Islands	-	7 000°		
TAC		Not relevant		Analytical TAC Article 3 of Regulation (EC) No 847/96 shall not apply Article 4 of Regulation (EC) No 847/96 shall not apply
	ndings counted against thi e remaining 5 % of the que		y pout. By	-catches of haddock and whiting to be
- •		S zones IIa, IIIa and IV or	-	
 c A sorting grid shal against this quota.] 		mum of 15 % of unavoida	ible by-cat	ches (NOP/*2A3A4), to be counted
[^{F7} Species:	Norway pout an catches <i>Trisopter</i>	nd associated by- rus esmarki	Zone	Norwegian waters of IV(NOP/04- N.)
Denmark		0		
United Kingdom		0		
Union		0		
TAC		Not relevant		Analytical TAC Article 3 of Regulation (EC) No 847/96 shall not apply

				Article 4 of Regulation (EC) No 847/96 shall not apply]
[^{F7} Species:	Industrial fish	1	Zone:	Norwegian waters of IV(I/ F/04-N.)
Sweden		800 ^{ab}		
Union		800		
TAC		Not relevant		Precautionary TAC
a By-catches of cod,	haddock, pollack, whiting	and saithe to be counter	ed against the quotas f	for these species.
-	of which no more than 40) tonnes of horse macke	- · · -	1
[^{F7} Species:	Other species		Zone:	Union waters of Vb, VI and VII(OTH/5B67- C)
Union		Not relevant		
Norway		140ª		
TAC		Not relevant		Precautionary TAC
a Taken with long-lin				· · · · · · · · · · · · · · · · · · ·
[^{F7} Species:	Other species		Zone:	Norwegian waters of IV(OTH/04- N.)
Belgium	/	40		
Denmark		3 625		
Germany		409		
France		168		
The Netherlands		290		
Sweden		Not relevant ^a		
United Kingdom		2 719		
Union		7 250 ^b		
ТАС		Not relevant		Precautionary TAC
a Quota allocated by	Norway to Sweden of "ot	her species" at a tradition	onal level.	
b Including fisheries	not specifically mentioned	d. Exceptions may be in	troduced after consul	tations, as appropriate.]

[^{F7} Species:	Other species		Zone:	Union waters of IIa, IV and VIa north of 56° 30' N(OTH/2A46AN)
Union		Not relevant		
Norway		4 000 ^{ab}		
Faroe Islands		150°		
TAC		Not relevant		Precautionary TAC
a Limited to IIa a	nd IV (OTH/*2A4-C).		I	
b Including fisher	ies not specifically mention	ed. Exceptions may be ir	ntroduced after consul	ltations, as appropriate.
c To be fished in 1	V and VIa north of 56° 30'	N (OTH/*46AN) 1		

c To be fished in IV and VIa north of 56° 30' N (OTH/*46AN).]

U.K.

ANNEX IB

NORTH EAST ATLANTIC AND GREENLAND ICES SUBAREAS I, II, V, XII AND XIV AND GREENLAND WATERS OF NAFO 1

SpeciesSnow crab <i>Chionoecetes</i> spp.				nland waters of PCR/N1GRN.)
Ireland	25ª		Analytical TAC	
Spain	175ª	175 ^a 200 ^a		Regulation (EC) shall not apply
Union	200ª			Regulation (EC)
TAC	Not relevant		No 847/96 shall not a	
a Fishing is prohibited b	etween 1 January and 31 March in Greenland	d waters of N	AFO Subarea 1	North of 64° 15' N.
[^{F7} Species: I	Herring <i>Clupea harengus</i>	Zone	2:	Union, Norwegian and international waters of I and II(HER/1/2-)
	es to the Commission the quantities fished in rea, Union waters, Faroese waters, Norwegia e around Svalbard.			
b Catches taken against t fished in Union waters	this quota are to be deducted from Norway' so north of 62° N.	hare of the T	AC (access quota	a). This quota may be
Special condition:				
Within the limits of the abov	vementioned quotas, no more than the quantit	ties given be	low may be taken	in the following zone:

Norwegian waters north of 62° N and the fishery zone around Jan Mayen(HER/*2AJMN)
 24 519

Belgium	9 ^a	
Denmark	9 333ª	
Germany	1 635ª	
Spain	31 ^a	
France	403ª	
Ireland	2 417ª	
The Netherlands	3 341ª	
Poland	472ª	
Portugal	31 ^a	
Finland	145ª	
Sweden	3 459ª	
United Kingdom	5 968ª	
Union	27 244ª	
Norway	24 519 ^b	
TAC	418 487	Analytical TAC]

a When reporting catches to the Commission the quantities fished in each of the following areas shall also be reported: NEAFC Regulatory Area, Union waters, Faroese waters, Norwegian waters, the fishery zone around Jan Mayen, the fishery protection zone around Svalbard.

b Catches taken against this quota are to be deducted from Norway' share of the TAC (access quota). This quota may be fished in Union waters north of 62° N.

Special condition:

Within the limits of the abovementioned quotas, no more than the quantities given below may be taken in the following zone:

			Norwegian waters north of 62° N and the fishery zo around Jan Mayen(HER/*2AJMN)		
			24 519		
[^{F7} Species:	Cod <i>Gadus morhua</i>		Zone:	Norwegian waters of I and II(COD/1N2AB.)	
Germany		2 480			
Greece		307			
Spain		2 766			
Ireland		307			
France		2 276			
Portugal		2 766			
United Kingdom		9 622			
Union		20 524			

TAC		Not relevant		Analytical TAC Article 3 of Regulation (EC) No 847/96 shall not apply Article 4 of Regulation (EC) No 847/96 shall not apply]
[^{F7} Species:	Cod <i>Gadus morhua</i>		Zone:	Greenland waters of NAFO 1 and Greenland waters of XIV(COD/ N1GL14)
Germany		1 800ª		
United Kingdom		400ª		
Union		2 200ª		
TAC		Not relevant		Analytical TAC Article 3 of Regulation (EC) No 847/96 shall not apply Article 4 of Regulation (EC) No 847/96 shall not apply]

a

Except for by-catches, the following conditions shall apply to these quotas:
they may not be fished between 1 April and 31 May 2014;
they may only be fished in Greenland waters of NAFO 1F and ICES XIV in at least 2 of the following 4 areas:

Reporting code	Geographical limits
COD/GRL1	The part of the Greenlandic fisheries territory that is to the north of $63^{\circ} 45'$ N and to the east of $35^{\circ} 15'$ W.
COD/GRL2The part of the Greenlandic fisheries territor between 62° 30' N and 63° 45' N to the east W, and the part of the Greenlandic fisheries that is to the north of 63° 45' N and between and 35° 15' W.	
COD/GRL3	The part of the Greenlandic fisheries territory that is to the south of 59° 00' N and to the east of 42° 00' W, and the part of the Greenlandic fisheries territory that is between 59° 00' N and 62° 30' N to the east of 44° 00' W.
COD/GRL4	The part of the Greenlandic fisheries territory that is between 60° 45′ N and 59° 00′ N to the west of 44° 00′ W, and the part of the Greenlandic fisheries territory that is to the south of 59° 00′ N and to the west of 42° 00′ W.

[^{F7} Species:	Cod <i>Gadus mo</i>	rhua	Zone:	I and IIb(COD/1/2B.)
Germany		7 667°		
Spain		14 260°		
France		3 718°		
Poland		3 035°		
Portugal		2 806°		
United Kingdom		5 172°		
Other Member S	tates	250 ^{ac}		
Union		36 908 ^b		
TAC		Not relevant		Analytical TAC Article 3 of Regulation (EC) No 847/96 shall not apply Article 4 of Regulation (EC) No 847/96 shall not apply

a Except Germany, Spain, France, Poland, Portugal and the United Kingdom.

b The allocation of the share of the cod stock available to the Union in the zone Spitzbergen and Bear Island and the associated by-catches of haddock are entirely without prejudice to the rights and obligations deriving from the 1920 Treaty of Paris.

c By-catches of haddock may represent up to 14 % per haul. The by-catch quantities of haddock are in addition to the quota for cod.]

[^{F7} Species:	Cod and haddoo and <i>Melanogran</i>	ekGadus morhua nmus aeglefinus	Zone:	Faroese waters of Vb(COD/05B- F.) for cod; (HAD/05B-F.) for haddock
Germany		19		
France		114		
United Kingdom		817		
Union		950		
TAC		Not relevant		Analytical TAC Article 3 of Regulation (EC) No 847/96 shall not apply Article 4 of Regulation (EC) No 847/96 shall not apply]

[^{F7} Species:	Atlantic halibut hippoglossus	Hippoglossus	Zone:	Greenland waters of V and XIV(HAL/514GRN)
Portugal		125		
Union		125		
Norway	_	75 ^a		
TAC		Not relevant		Analytical TAC Article 3 of Regulation (EC) No 847/96 shall not apply Article 4 of Regulation (EC) No 847/96 shall not apply
a To be fished with	long-lines (HAL/*514GN)	.]		
[^{F7} Species:	Atlantic halibut hippoglossus	Hippoglossus	Zone:	Greenland waters of NAFO 1(HAL/ N1GRN.)
Union		125		, , , , , , , , , , , , , , , , , , , ,
Norway		75ª		
TAC		Not relevant		Analytical TAC Article 3 of Regulation (EC) No 847/96 shall not apply Article 4 of Regulation (EC) No 847/96 shall not apply
a To be fished with	long-lines (HAL/*N1GRN	[).]		
[^{F7} Species:	Grenadiers <i>Mac</i>	<i>rourus</i> spp.	Zone:	Greenland waters of V and XIV(GRV/514GRN)
Union		40 ^a		
(<i>Macrourus berg</i> , separately.		not be targeted. They sh	all only be taken as by	y-catch and shall be reported
b The following an NAFO 1 (GRV/5 60		1 to Norway and can be	fished in either this T.	AC zone or Greenland waters of
Special condition:				
	Coryphaenoides rupestris) (not be targeted. They shall of			

TAC		Not relevant ^b			Analytical TAC Article 3 of Regulation (EC) No 847/96 shall not apply Article 4 of Regulation (EC) No 847/96 shall not apply
	roundnose grenadier (<i>Cor</i> y x) (RHG/514GRN) shall n				
b The following amo NAFO 1 (GRV/514 60	unt, in tonnes, is allocated 4N1G).	to Norway and can be fish	hed in eit	ther this TAC zon	e or Greenland waters of
Special condition:					
	<i>ryphaenoides rupestris)</i> (I t be targeted. They shall o				
[^{F7} Species:	Grenadiers <i>Mact</i>	<i>ourus</i> spp.	Zone	:	Greenland waters of NAFO 1(GRV/ N1GRN.)
Union		40 ^a			
TAC		Not relevant ^b			Analytical TAC Article 3 of Regulation (EC) No 847/96 shall not apply Article 4 of Regulation (EC) No 847/96 shall not apply
	roundnose grenadier (<i>Cor</i> y x) (RHG/N1GRN.) shall n				
b The following amo V and XIV (GRV/5 60	unt, in tonnes, is allocated 514N1G).	to Norway and can be fish	hed in eit	ther this TAC zon	e or Greenland waters of
Special condition:					
	<i>ryphaenoides rupestris</i>) (I t be targeted. They shall o				
SpeciesCapelin <i>M</i>	Aallotus villosus			ZoneIIb(C	CAP/02B.)
Union	0			Analytical 7	TAC
TAC [^{F11} Species:	0 Capelin <i>Mallotus</i>	villosus	Zone	:	Greenland waters
	y, Sweden and the United 1 n quota. However, Membe ota at all.]				only once they have

		of V and XIV(CAP/514GRN)
Denmark	29 452	
Germany	1 282	
Sweden	2 114	
United Kingdom	277	
All Member States	1 525ª	
Union	34 650 (²)	
TAC	Not relevant	Analytical TAC Article 3 of Regulation (EC) No 847/96 shall not apply Article 4 of Regulation (EC) No 847/96 shall not apply

a Denmark, Germany, Sweden and the United Kingdom may access the 'All Member States' quota only once they have exhausted their own quota. However, Member States with more than 10 % of the Union quota shall not access the 'All Member States' quota at all.]

[^{F7} Species:	Haddock <i>Meland</i> aeglefinus	ogrammus	Zone:	Norwegian waters of I and II(HAD/1N2AB.)
Germany		257		
France		154		
United Kingdom		789		
Union	-	1 200		
TAC		Not relevant		Analytical TAC Article 3 of Regulation (EC) No 847/96 shall not apply Article 4 of Regulation (EC) No 847/96 shall not apply]
[^{F7} Species:	Blue whiting <i>Mic</i> poutassou	cromesistius	Zone:	Faroese waters(WHB/2A4AXF
Denmark	,	880		
Germany		60		
France	-	96		

The Netherlands		84		
United Kingdom		880		
Union		2 000		
TAC		1 200 000ª		Analytical TAC Article 3 of Regulation (EC) No 847/96 shall not apply Article 4 of Regulation (EC) No 847/96 shall not apply
	nce with consultations am			
[^{F7} Species:	Ling and blue li and <i>molva dypte</i>	rygia	Zone:	Faroese waters of Vb(LIN/05B- F.) for ling;(BLI/05B- F.) for blue ling
Germany		439		
France		975		
United Kingdom		86		
Union		1 500ª		
TAC		Not relevant		Analytical TAC Article 3 of Regulation (EC) No 847/96 shall not apply Article 4 of Regulation (EC) No 847/96 shall not apply
a By-catches of roun (OTH/*05B-F): 500]	dnose grenadier and black	scabbardfish may be co	unted against this que	ota, up to the following limit
[^{F7} Species:	Northern prawn borealis	nPandalus	Zone:	Greenland waters of V and XIV(PRA/514GRN
Denmark		1 325		
France		1 325		
Union		2 650		
Norway		2 550		
Faroe Islands		1 300		

TAC		Not relevant			Analytical TAC Article 3 of Regulation (EC) No 847/96 shall not apply Article 4 of Regulation (EC) No 847/96 shall not apply]
SpeciesNorthern	ı prawn <i>Pandal</i> ı	us borealis	·	ZoneGreenland waters of NAFO 1(PRA/N1GRN.)	
Denmark	1	700		Analytical	TAC
France	1	700			f Regulation (EC) shall not apply
Union	3	400		Article 4 of	f Regulation (EC)
TAC	N	ot relevant		- No 847/96	shall not apply
[^{F7} Species:	Saithe <i>Pollach</i>	hius virens	Zon	e:	Norwegian waters of I and II(POK/1N2AB.)
Germany		2 040			
France		328			
United Kingdom		182			
Union		2 550			
TAC		Not relevant			Analytical TAC Article 3 of Regulation (EC) No 847/96 shall not apply Article 4 of Regulation (EC) No 847/96 shall not apply]
SpeciesSaithePo	llachius virens		I		wegian waters of OK/1N2AB.)
Germany	0ª			Analytical	
France	0ª				f Regulation (EC) shall not apply
United Kingdom	0ª			Article 4 of	f Regulation (EC) shall not apply
Union	0ª				shan not apply
ТАС	N	ot relevant		1	
a Provisional quota in	n accordance with Ar	ticle 1(3).			
SpeciesSaithePo	llachius virens				rnational waters I(POK/1/2INT)
Union	0			Analytical	TAC

TAC		Not rel	evant			
[^{F7} Species:	Saithe <i>Poll</i>	achius v	virens	Zon	e:	Faroese waters of Vb(POK/05B- F.)
Belgium		e	50			
Germany		3	372			
France		1	812			
The Netherlands		e	50			
United Kingdom		6	596			
Union		3	3 000			
TAC		1	Not relevant			Analytical TAC Article 3 of Regulation (EC) No 847/96 shall not apply Article 4 of Regulation (EC) No 847/96 shall not apply]
[^{F7} Species:	Greenland hippogloss		t <i>Reinhardtius</i>	Zon	e:	Norwegian waters of I and II(GHL/1N2AB.
Germany		2	25ª			
United Kingdom		2	25ª			
Union		4	50ª			
TAC		1	Not relevant			Analytical TAC Article 3 of Regulation (EC) No 847/96 shall not apply Article 4 of Regulation (EC) No 847/96 shall not apply
a Exclusively for by-	catches. No direc	ted fisherie	es are permitted under	this quota	.]	,
SpeciesGreenlar	nd halibut <i>Re</i>	rinhardt	ius hippoglosso	ides		ernational waters II(GHL/1/2INT)
Union		0			Precaution	
TAC		Not rel	evant			
[^{F7} Species:	Greenland	l halibu	tReinhardtius	Zon	e.	Greenland

				NAFO 1(GHL/ N1GRN.)
Germany	_	1 925		
Union		1 925 ^a		
Norway		575		
ТАС		Not relevant		Analytical TAC Article 3 of Regulation (EC) No 847/96 shall not apply Article 4 of Regulation (EC) No 847/96 shall not apply
a To be fished south	-			~
[^{F11} Species:	Greenland halit hippoglossoides	out <i>Reinhardtius</i>	Zone	e: Greenland waters of V and XIV(GHL/514GRN)
Germany		3 591		
United Kingdom		189		
Union	_	3 780 ^a		
Norway		575		
Faroe Islands		110		
TAC		Not relevant		Analytical TAC Article 3 of Regulation (EC) No 847/96 shall not apply Article 4 of Regulation (EC) No 847/96 shall not apply
	more than 6 vessels at the			_
SpeciesRedfish ((shallow pelagic).S	ebastes spp.		ZoneUnion and international waters of V; international waters of XII and XIV(RED/51214S)
Estonia	0			Analytical TAC
Germany	0			Article 3 of Regulation (EC) No 847/96 shall not apply
Spain	0			Article 4 of Regulation (EC)
France	0			No 847/96 shall not apply

Ireland	0	
Latvia	0	
The Netherlands	0	
Poland	0	
Portugal	0	
United Kingdom	0	
Union	0	
TAC	0	
SpeciesRedfish (deep)	pelagic)Sebastes spp.	ZoneUnion and international waters of V; international waters of XII and XIV(RED/51214D)
Estonia	93 ^{ab}	Analytical TAC
Germany	1 883 ^{ab}	Article 3 of Regulation (EC) No 847/96 shall not apply
Spain	331 ^{ab}	Article 4 of Regulation (EC) No 847/96 shall not apply
France	176 ^{ab}	
Ireland	1 ^{ab}	
Latvia	34 ^{ab}	
The Netherlands	1 ^{ab}	
Poland	170 ^{ab}	
Portugal	396 ^{ab}	
United Kingdom	5 ^{ab}	
Union	3 090 ^{ab}	
a May only be taken within the	ne area bounded by the lines joining the f	following coordinates:
Point	Latitude	Longitude

Point	Latitude	Longitude
1	64°45′N	28°30′W
2	62°50′N	25°45′W
3	61°55′N	26°45′W
4	61°00′N	26°30′W
5	59°00′N	30°00′W
6	59°00′N	34°00′W
7	61°30′N	34°00′W
8	62°50′N	36°00′W
9	64°45′N	28°30′W

b May not be fished from 1 January to 9 May 2014.

TAC 20 000 ^{ab}

a May only be taken within the area bounded by the lines joining the following coordinates:

Point	Latitude	Longitude	
1	64°45′N	28°30′W	
2	62°50′N	25°45′W	
3	61°55′N	26°45′W	
4	61°00′N	26°30′W	
5	59°00′N	30°00′W	
6	59°00′N	34°00′W	
7	61°30′N	34°00′W	
8	62°50′N	36°00′W	
9	64°45′N	28°30′W	

b May not be fished from 1 January to 9 May 2014.

[^{F7} Species:	Redfish <i>Sebastes</i>	spp.	Zone:	Norwegian waters of I and II(RED/1N2AB.)
Germany		766 ^a		
Spain		95ª		
France	_	84ª		
Portugal	-	405ª		
United Kingdom	-	150ª		
Union		1 500 ^a		
TAC		Not relevant		Analytical TAC Article 3 of Regulation (EC) No 847/96 shall not apply Article 4 of Regulation (EC) No 847/96 shall not apply
	-catches. No directed fishe			
[^{F11} Species:	Redfish <i>Sebastes</i>	spp.	Zone:	International waters of I and II(RED/1/2INT)
TAC is fully utilise The Commission s	ed by NEAFC Contracting hall inform Member State s that the TAC has been fu	Parties. s of the date on which the	he Secretariat of NEA	fishery will be closed when the FC has notified NEAFC all prohibit directed fishery for

b Vessels shall limit their by-catches of redfish in other fisheries to a maximum of 1 % of the total catch retained on board.]

Union	Not relevant ^{ab}	
TAC	19 500	Analytical TAC Article 3 of Regulation (EC) No 847/96 shall not apply Article 4 of Regulation (EC) No 847/96 shall not apply

a The fishery may only take place within the period from 1 July to 31 December 2014. The fishery will be closed when the TAC is fully utilised by NEAFC Contracting Parties.

The Commission shall inform Member States of the date on which the Secretariat of NEAFC has notified NEAFC Contracting Parties that the TAC has been fully utilised. From that date Member States shall prohibit directed fishery for redfish by vessels flying their flag.

b Vessels shall limit their by-catches of redfish in other fisheries to a maximum of 1 % of the total catch retained on board.]

[^{F7} Species:	Redfish (pelagic) <i>Sebastes</i> spp.		Zone:	Greenland waters of NAFO 1F and Greenland waters of V and XIV(RED/ N1G14P)
Germany		1 926 ^{abc}		
France		10 ^{abc}		
United Kingdom	_	14 ^{abc}		
Union	_	1 950 ^{abc}		
Norway		800		

a May only be fished as deep pelagic redfish by pelagic trawl from 10 May to 31 December 2014.

b May only be fished in Greenland waters within the Redfish Conservation Area bounded by the lines joining the following coordinates:

Point	Latitude	Longitude
1	64° 45′ N	28° 30′ W
2	62° 50′ N	25° 45′ W
3	61° 55′ N	26° 45′ W
4	61° 00' N	26° 30′ W
5	59° 00' N	30° 00' W
6	59° 00' N	34° 00' W
7	61° 30′ N	34° 00' W
8	62° 50′ N	36° 00' W
9	64° 45′ N	28° 30′ W

c Special condition: this quota may also be fished in international waters of the Redfish Conservation Area mentioned above (RED/*5-14P).

d May only be fished in Greenland waters of V and XIV (RED/*514GN).]

Faroe Islands	250 ^d	
TAC	Not relevant	Analytical TAC Article 3 of Regulation (EC) No 847/96 shall not apply Article 4 of Regulation (EC) No 847/96 shall not apply

a May only be fished as deep pelagic redfish by pelagic trawl from 10 May to 31 December 2014.

b May only be fished in Greenland waters within the Redfish Conservation Area bounded by the lines joining the following coordinates:

Point	Latitude	Longitude	
1	64° 45′ N	28° 30′ W	
2	62° 50′ N	25° 45′ W	
3	61° 55′ N	26° 45′ W	
4	61° 00′ N	26° 30′ W	
5	59° 00′ N	30° 00′ W	
6	59° 00′ N	34° 00′ W	
7	61° 30′ N	34° 00′ W	
8	62° 50′ N	36° 00' W	
9	64° 45′ N	28° 30′ W	

c Special condition: this quota may also be fished in international waters of the Redfish Conservation Area mentioned above (RED/*5-14P).

d May only be fished in Greenland waters of V and XIV (RED/*514GN).]

of NAFO 1F and	SpeciesRedfish (demersal)Sebastes spp.	ZoneGreenland waters of NAFO 1F and
----------------	--	--

a May only be fished by trawl, and only North and West of the line defined by the following coordinates:

Point	Latitude	Longitude
1	59°15′N	54°26′W
2	59°15′N	44°00′W
3	59°30′N	42°45′W
4	60°00′N	42°00′W
5	62°00′N	40°30′W
6	62°00′N	40°00′W
7	62°40′N	40°15′W
8	63°09′N	39°40′W
9	63°30′N	37°15′W
10	64°20′N	35°00′W
11	65°15′N	32°30′W
12	65°15′N	29°50′W

		Greenland waters of V and XIV(RED/N1G14D)
Germany	1 976 ^a	Analytical TAC
France	10 ^a	Article 3 of Regulation (EC) No 847/96 shall not apply
United Kingdom	14ª	Article 4 of Regulation (EC) No 847/96 shall not apply
Union	2 000ª	
TAC	Not relevant	

May only be fished by trawl, and only North and West of the line defined by the following coordinates: a

Point	Latitude	Longitude
1	59°15′N	54°26′W
2	59°15′N	44°00′W
3	59°30′N	42°45′W
4	60°00′N	42°00′W
5	62°00′N	40°30′W
6	62°00′N	40°00′W
7	62°40′N	40°15′W
8	63°09′N	39°40′W
9	63°30′N	37°15′W
10	64°20′N	35°00′W
11	65°15′N	32°30′W
12	65°15′N	29°50′W
SpeciesRedfishSebast	es spp.	ZoneIcelandic waters of Va(RED/05A-IS)
Belgium	0 ^{ab}	Analytical TAC
Germany	0 ^{ab}	Article 3 of Regulation (EC) No 847/96 shall not apply
France	O ^{ab}	Article 4 of Regulation (EC) No 847/96 shall not apply
United Kingdom	0 ^{ab}	
Union	0 ^{ab}	

Including unavoidable by-catches (cod not allowed). a

TAC

b May only be fished between July and December 2014.

[^{F7} Species:	Redfish <i>Sebastes</i> spp.		Zone:	Faroese waters of Vb(RED/05B- F.)
Belgium		9		
Germany		1 196		
France		81		

Not relevant

United Kingdom		14		
Union		1 300		
TAC		Not relevant		Analytical TAC Article 3 of Regulation (EC) No 847/96 shall not apply Article 4 of Regulation (EC) No 847/96 shall not apply]
[^{F7} Species:	Other species		Zone:	Norwegian waters of I and II(OTH/1N2AB
Germany		117 ^a		
France		47ª		
United Kingdom		186ª		
Union		350 ^a		
TAC		Not relevant		Analytical TAC Article 3 of Regulation (EC) No 847/96 shall not apply Article 4 of Regulation (EC) No 847/96 shall not apply
a Exclusively for by	-catches. No directed fish	eries are permitted unde		
[^{F7} Species:	Other species ^a		Zone:	Faroese waters of Vb(OTH/05B- F.)
Germany		322		
France		289		
United Kingdom		189		
Union	_	800		
TAC		Not relevant		Analytical TAC Article 3 of Regulation (EC) No 847/96 shall not apply Article 4 of

				No 847/96 shall not apply
a Excluding fish spec	cies of no commercial val	lue.]	1	
[^{F7} Species:	Flatfish		Zone:	Faroese waters of Vb(FLX/05B- F.)
Germany		54		
France	-	42		
United Kingdom		204		
Union		300		
TAC		Not relevant		Analytical TAC Article 3 of Regulation (EC) No 847/96 shall not apply Article 4 of Regulation (EC) No 847/96 shall not apply]

U.K.

ANNEX IC

NORTH NAFO CONVENTION AREA U.K. WEST ATLANTIC

All TACs and associated conditions are adopted in the framework of NAFO.

SpeciesCodGadus morhua		ZoneNAFO 2J3KL(COD/ N2J3KL)
Union	0 ^a	Analytical TAC
TAC	0ª	Article 3 of Regulation (EC) No 847/96 shall not apply Article 4 of Regulation (EC) No 847/96 shall not apply
a No directed fisheries are permitted u specified in Article 4(2) of Regulati		all only be taken as by-catch within the limits
		down conservation and enforcement measures es Organisation (OJ L 318, 5.12.2007, p. 1).
SpeciesCodGadus morhua		ZoneNAFO 3NO(COD/ N3NO.)
Union	0 ^a	Analytical TAC
a No directed fisheries are permitted a maximum of 1 000 kg or 4 %, which		all only be taken as by-catch within the limits of a

TAC	Article 3 of Regulation (EC) No 847/96 shall not apply. Article 4 of Regulation (EC) No 847/96 shall not apply
	No 847/96 shall not apply.

a No directed fisheries are permitted under this quota. This species shall only be taken as by-catch within the limits of a maximum of 1 000 kg or 4 %, whichever is greater.

SpeciesCodGadus morhua		ZoneNAFO 3M(COD/ N3M.)
Estonia	161	Analytical TAC
Germany	676	Article 3 of Regulation (EC) No 847/96 shall not apply.
Latvia	161	Article 4 of Regulation (EC)
Lithuania	161	No 847/96 shall not apply.
Poland	552	
Spain	2 077	
France	290	
Portugal	2 850	
United Kingdom	1 353	
Union	8 281	
TAC	14 521	

SpeciesWitch flounderGlyptocephalus cynoglossus		ZoneNAFO 2J3KL(WIT/ N2J3KL)
Union	0 ^a	Analytical TAC
ТАС	0 ^a	 Article 3 of Regulation (EC) No 847/96 shall not apply. Article 4 of Regulation (EC) No 847/96 shall not apply.

a No directed fisheries are permitted under this quota. This species shall only be taken as by-catch within the limits specified in Article 4(2) of Regulation (EC) No 1386/2007.

SpeciesWitch flounderGlyptocephalus cynoglossus		ZoneNAFO 3NO(WIT/ N3NO.)
Union TAC	0 ^a 0 ^a	Analytical TAC Article 3 of Regulation (EC) No 847/96 shall not apply Article 4 of Regulation (EC) No 847/96 shall not apply

a No directed fisheries are permitted under this quota. This species shall only be taken as by-catch within the limits specified in Article 4(2) of Regulation (EC) No 1386/2007.

SpeciesAmerican plaice*Hippoglossoides platessoides*

ZoneNAFO 3M(PLA/ N3M.)

a No directed fisheries are permitted under this quota. This species shall only be taken as by-catch within the limits specified in Article 4(2) of Regulation (EC) No 1386/2007.

Union	0 ^a	Analytical TAC
ТАС		Article 3 of Regulation (EC) No 847/96 shall not apply Article 4 of Regulation (EC) No 847/96 shall not apply

a No directed fisheries are permitted under this quota. This species shall only be taken as by-catch within the limits specified in Article 4(2) of Regulation (EC) No 1386/2007.

SpeciesAmerican plaice <i>Hippoglossoides platessoides</i>		ZoneNAFO 3LNO(PLA/ N3LNO.)
Union TAC	0 ^a 0 ^a	Analytical TAC — Article 3 of Regulation (EC) No 847/96 shall not apply Article 4 of Regulation (EC) No 847/96 shall not apply

a No directed fisheries are permitted under this quota. This species shall only be taken as by-catch within the limits specified in Article 4(2) of Regulation (EC) No 1386/2007.

SpeciesShortfin squidIllex illecebrosus		ZoneNAFO sub-zones 3 and 4(SQI/N34.)
Estonia	128ª	Analytical TAC
Latvia	128ª	Article 3 of Regulation (EC) No 847/96 shall not apply
Lithuania	128ª	Article 4 of Regulation (EC) No 847/96 shall not apply
Poland	227ª	
Union	Not relevant ^{ab}	
TAC	34 000	
a To be fished between	1 July and 31 December 2014	

a To be fished between 1 July and 31 December 2014.

b No specified Union's share. The following tonnage is available to Canada and the Member States of the Union except Estonia, Latvia, Lithuania and Poland: 611

SpeciesYellowtail flounderLimanda ferruginea		ZoneNAFO 3LNO(YEL/ N3LNO.)
Union TAC	0ª 17 000	Analytical TAC Article 3 of Regulation (EC) No 847/96 shall not apply Article 4 of Regulation (EC) No 847/96 shall not apply

a No directed fisheries are permitted under this quota. This species shall only be taken as by-catch within the limits specified in Article 4(2) of Regulation (EC) No 1386/2007.

SpeciesCapelin <i>Mallotus villosus</i>		ZoneNAFO 3NO(CAP/ N3NO.)	
Union		0 ^a	Analytical TAC
a	No directed fisheries are permitted under this quota. This species shall only be taken as by-catch within the limits specified in Article 4(2) of Regulation (EC) No 1386/2007.		

TAC0aArticle 3 of Regulation (EC)
No 847/96 shall not apply
Article 4 of Regulation (EC)
No 847/96 shall not apply

a No directed fisheries are permitted under this quota. This species shall only be taken as by-catch within the limits specified in Article 4(2) of Regulation (EC) No 1386/2007.

SpeciesNorthern prawnPandalus borealis		ZoneNAFO 3L ^a (PRA/ N3L.)
Estonia	48	Analytical TAC
Latvia	48	Article 3 of Regulation (EC) No 847/96 shall not apply
Lithuania	48	Article 4 of Regulation (EC)
Poland	48	No 847/96 shall not apply
Spain	38	
Portugal	10	
Union	240	
TAC	4 300	

a Not including the box bounded by the following coordinates:

Point No	Latitude N	Longitude W
1	47° 20′ 0	46° 40′ 0
2	47° 20′ 0	46° 30′ 0
3	46° 00′ 0	46° 30′ 0
4	46° 00′ 0	46° 40′ 0

SpeciesNorthern prawnPandalus borealis		ZoneNAFO 3M ^a (PRA/ *N3M.)
TAC	Not relevant ^{bc}	Analytical TAC

a Vessels may also fish this stock in Division 3L in the box bounded by the following coordinates:

Point No	Latitude N	Longitude W
1	47° 20′ 0	46° 40′ 0
2	47° 20′ 0	46° 30′ 0
3	46° 00′ 0	46° 30′ 0
4	46° 00′ 0	46° 40′ 0

Moreover, fishing for shrimp is prohibited from 1 June to 31 December 2014 in the area bounded by the following coordinates:

Point No	Latitude N	Longitude W
1	47° 55′ 0	45° 00′ 0
2	47° 30′ 0	44° 15′ 0
3	46° 55′ 0	44° 15′ 0
4	46° 35′ 0	44° 30′ 0

5	46° 35′ 0	45° 40′ 0
6	47° 30′ 0	45° 40′ 0
7	47° 55′ 0	45° 00′ 0

b Not relevant. Fishery managed by limitations in fishing effort. The Member States concerned shall issue fishing authorisations for their fishing vessels engaging in this fishery and shall notify those authorisations to the Commission prior to the commencement of the vessel's activity, in accordance with Regulation (EC) No 1224/2009.

Member State	Maximum number of vessels	Maximum number of fishing days
Denmark	0	0
Estonia	0	0
Spain	0	0
Latvia	0	0
Lithuania	0	0
Poland	0	0
Portugal	0	0

c No directed fisheries are permitted. This species shall only be taken as by-catch within the limits specified in Article 4(2) of Regulation (EC) No 1386/2007.

SpeciesGreenland halibutReinhardtius hippoglossoides		ZoneNAFO 3LMNO(GHL/N3LMNO)
Estonia	310	Analytical TAC
Germany	317	Article 3 of Regulation (EC) No 847/96 shall not apply
Latvia	43	Article 4 of Regulation (EC) No 847/96 shall not apply
Lithuania	22	
Spain	4 243	
Portugal	1 774	_
Union	6 709	
TAC	11 442	

SpeciesSkate <i>Rajidae</i>		ZoneNAFO 3LNO(SKA/ N3LNO.)
Estonia	283	Analytical TAC
Lithuania	62	Article 3 of Regulation (EC) No 847/96 shall not apply
Spain	3 403	Article 4 of Regulation (EC)
Portugal	660	No 847/96 shall not apply
Union	4 408	
TAC	7 000	

SpeciesRedfish <i>Sebastes</i> spp.		ZoneNAFO 3LN(RED/ N3LN.)
Estonia	346	Analytical TAC

Germany	238	Article 3 of Regulation (EC) No 847/96 shall not apply
Latvia	346	Article 4 of Regulation (EC)
Lithuania	346	No 847/96 shall not apply
Union	1 276	
TAC	7 000	

SpeciesRedfishSebastes spp.		ZoneNAFO 3M(RED/ N3M.)
Estonia	1 571 ^a	Analytical TAC
Germany	513ª	Article 3 of Regulation (EC) No 847/96 shall not apply
Latvia	1 571 ^a	Article 4 of Regulation (EC) No 847/96 shall not apply
Lithuania	1 571ª	ito o this shan not appry
Spain	233ª	
Portugal	2 354ª	
Union	7 813ª	
TAC	6 500ª	

a This quota is subject to compliance with the TAC as shown, which is established for this stock for all NAFO Contracting Parties. Within that TAC, no more than the following mid-term limit may be fished before 1 July 2014: 3 250 Upon exhaustion of the TAC or the mid-term limit, the directed fishery for this stock shall be stopped irrespective of the level of catches.

SpeciesRedfish <i>Sebastes</i> spp.		ZoneNAFO 3O(RED/ N3O.)
Spain	1 771	Analytical TAC
Portugal	5 229	Article 3 of Regulation (EC) No 847/96 shall not apply
Union	7 000	Article 4 of Regulation (EC)
TAC	20 000	No 847/96 shall not apply

tes spp.	ZoneNAFO Subarea 2, Divisions 1F and 3K(RED/ N1F3K.)
0 ^a	Analytical TAC
0 ^a	Article 3 of Regulation (EC) No 847/96 shall not apply
0 ^a	Article 4 of Regulation (EC) No 847/96 shall not apply
0ª	
	0 ^a 0 ^a 0 ^a

a No directed fisheries are permitted under this quota. This species shall only be taken as by-catch within the limits specified in Article 4(2) of Regulation (EC) No 1386/2007.

SpeciesWhite hakeUrophycis tenuis		ZoneNAFO 3NO(HKW/ N3NO.)
Spain	255	Analytical TAC
Portugal	333	Article 3 of Regulation (EC) No 847/96 shall not apply
Union	588ª	Article 4 of Regulation (EC)
ТАС	1 000	No 847/96 shall not apply

a Where, in accordance with footnote 27 of Annex IA of the NAFO Conservation and Enforcement Measures, a positive vote by the Contracting Parties confirms the TAC to be 2 000 tonnes, the corresponding Union and Member State quotas for 2014 shall be deemed to be as below:

Spain	509
Portugal	667
Union	1 176

U.K.

ANNEX ID

HIGHLY MIGRATORY FISH - ALL AREAS

TACs in these areas are adopted in the framework of international fisheries organisations on tuna fisheries, such as ICCAT.

SpeciesBluefin tuna <i>Thunnus thynnus</i>		ZoneAtlantic Ocean, east of 45° W, and Mediterranean(BFT/ AE45WM)
Cyprus	69,44 ^{dg}	Analytical TAC
Greece	129,07 ^g	Article 3 of Regulation (EC) No 847/96 shall not apply
Spain	2 504,45 ^{bdg}	Article 4 of Regulation (EC) No 847/96 shall not apply
France	2 471,23 ^{bcdg}	
Croatia	390,59 ^{fg}	
Italy	1 950,42 ^{deg}	
Malta	160,02 ^{dg}	
Portugal	235,5 ^g	
Other Member States	27,93 ^{ag}	
Union	7 938,65 ^{bcdeg}	
TAC	13 400	

a Except Cyprus, Greece, Spain, France, Croatia, Italy, Malta and Portugal, and exclusively as by-catch.

Special condition: within this TAC, the following catch limits and allocation between Member States shall apply to catches of bluefin tuna between 8 kg/75 cm and 30 kg/115 cm by the vessels referred to in point 1 of Annex IV (BFT/ *8301):

Spain	382,93
France	172,77
Union	555,71

c Special condition: within this TAC, the following catch limits and allocation between Member States shall apply to catches of bluefin tuna weighing no less than 6,4 kg or measuring no less than 70 cm by the vessels referred to in point 1 of Annex IV (BFT/*641):

France	100,0
Union	100,0

d Special condition: within this TAC, the following catch limits and allocations between Member States shall apply to catches of bluefin tuna between and 8 kg/75 cm and 30 kg/115 cm by the vessels referred to in point 2 of Annex IV (BFT/ *8302):

Spain	50,09
France	49,42
Italy	39,01
Cyprus	3,2
Malta	4,71
Union	146,43

e Special condition: within this TAC, the following catch limits and allocations between Member States shall apply to catches of bluefin tuna between and 8 kg/75 cm and 30 kg/115 cm by the vessels referred to in point 3 of Annex IV (BFT/ *643):

Italy	39,01
Union	39,01

f Special Condition: within this TAC, the following catch limits and allocations between Member States shall apply to catches of bluefin tuna between 8 kg/75 cm and 30 kg/115 cm by the vessels referred to in point 3 of Annex IV for farming purposes (BFT/*8303F):

Croatia	351,53
Union	351,53

g By derogation from Article 7(2) of Regulation (EC) 302/2009, purse seine fishing for bluefin tuna shall be authorised in the Eastern Atlantic and Mediterranean from 26 May to 24 June 2014 included.

SpeciesSwordfishXiphias gladius		ZoneAtlantic Ocean, North of 5° N(SWO/ AN05N)	
Spain	6 886,05 ^b	Analytical TAC	
Portugal	1 325,88 ^b	Article 3 of Regulation (EC) No 847/96 shall not apply	
Other Member States	135,58 ^{ab}	Article 4 of Regulation (EC) No 847/96 shall not apply	
Union	8 347,51		
TAC	13 700		
a Except Spain and Portugal, an	d exclusively as by-catch.		

b Special condition: up to 2,39 % of this amount may be fished in the Atlantic Ocean, South of 5° N (SWO/*AS05N).

SpeciesSwordfishXiphias gladius		ZoneAtlantic Ocean, South of 5° N(SWO/ AS05N)
Spain	4 699,18ª	Analytical TAC
Portugal	442,52ª	Article 3 of Regulation (EC) No 847/96 shall not apply
Union	5 141,7	Article 4 of Regulation (EC) No 847/96 shall not apply
TAC	15 000	

a Special condition: up to 3,86 % of this amount may be fished in the Atlantic Ocean, North of 5° N (SWO/*AN05N).

SpeciesNorthern albacore <i>Thunnus alalunga</i>		ZoneAtlantic Ocean, north of 5° N(ALB/ AN05N)
Ireland	2 698,68°	Analytical TAC
Spain	13 756,51°	Article 3 of Regulation (EC) No 847/96 shall not apply
France	6 972,79°	Article 4 of Regulation (EC) No 847/96 shall not apply
United Kingdom	334,08°	
Portugal	2 772,87°	
Union	26 534,93 [*]	
TAC	28 000	

a The number of Union vessels fishing for northern albacore as a target species, in accordance with Article 12 of Regulation (EC) No 520/2007, shall be as follows: 1 253

b Council Regulation (EC) No 520/2007 of 7 May 2007 laying down technical measures for the conservation of certain stocks of highly migratory species (OJ L 123, 12.5.2007, p. 3).

c The distribution between the Member States of the maximum number of fishing vessels flying the flag of a Member State authorised to fish for northern albacore as a target species in accordance with Article 12 of Regulation (EC) No 520/2007:

Member State	Maximum number of vessels
Ireland	50,0
Spain	730,0
France	151,0
United Kingdom	12,0
Portugal	310,0

SpeciesSouthern albacore <i>Thunnus alalunga</i>		ZoneAtlantic Ocean, south of 5° N(ALB/AS05N)
Spain	724,69	Analytical TAC
France	238,16	Article 3 of Regulation (EC) No 847/96 shall not apply
Portugal	507,15	Article 4 of Regulation (EC)
Union	1 470,0	No 847/96 shall not apply
TAC	24 000	

SpeciesBigeye tuna Thunnus obesus		ZoneAtlantic Ocean(BET/ ATLANT)
Spain	16 741,74	Analytical TAC
France	7 927,83	Article 3 of Regulation (EC) No 847/96 shall not apply
Portugal	4 797,54	Article 4 of Regulation (EC)
Union	29 467,1	No 847/96 shall not apply
TAC	85 000	

SpeciesBlue marlin <i>Makaira nigricans</i>		ZoneAtlantic Ocean(BUM/ATLANT)
Spain	27,2	Analytical TAC
France	397,6	Article 3 of Regulation (EC) No 847/96 shall not apply
Portugal	55,2	Article 4 of Regulation (EC)
Union	480,0	No 847/96 shall not apply
ТАС	1 985	

SpeciesWhite marlin <i>Tetrapturus albidus</i>		ZoneAtlantic Ocean(WHM/ATLANT)
Spain	30,5	Analytical TAC
Portugal	19,5	Article 3 of Regulation (EC) No 847/96 shall not apply
Union	50,0	Article 4 of Regulation (EC)
TAC	355	No 847/96 shall not apply

U.K.

ANNEX IE

ANTARCCOMMUNICATION AREA U.K.

These TACs, adopted by CCAMLR, are not allocated to the members of CCAMLR and hence the Union's share is undetermined. Catches are monitored by the Secretariat of CCAMLR, which will communicate when fishing shall cease due to TAC exhaustion.

Unless specified otherwise, these TACs are applicable for the period from 1 December 2013 to 30 November 2014.

SpeciesMackerel icefishChampsocephalus gunnari		ZoneFAO 48.3 Antarctic(ANI/F483.)
TAC	4 635	Analytical TAC Article 3 of Regulation (EC) No 847/96 shall not apply. Article 4 of Regulation (EC) No 847/96 shall not apply.

SpeciesMackerel icefishChampsocephalus gunnari		ZoneFAO 58.5.2 Antarctic ^a (ANI/F5852.)
TAC	1 267	Analytical TAC Article 3 of Regulation (EC) No 847/96 shall not apply. Article 4 of Regulation (EC) No 847/96 shall not apply.
lies within the area encl	FAC, the area open to the fishery is specified as the osed by a line: the where the meridian of longitude 72° 15' E intersection.	

Agreement Boundary then south along the meridian to its intersection with the parallel of latitude 53° 25' S,

— then east along that parallel to its intersection with the meridian of longitude 74° E,

 then northeasterly along the geodesic to the intersection of the parallel of latitude 52° 40' S and the meridian of longitude 76° E,

- then north along the meridian to its intersection with the parallel of latitude 52° S,

 then northwesterly along the geodesic to the intersection of the parallel of latitude 51° S with the meridian of longitude 74° 30' E, and

- then southwesterly along the geodesic to the point of commencement.

SpeciesBlackfin icefishChaenocephalus aceratus		ZoneFAO 48.3 Antarctic(SSI/F483.)
TAC	2 200ª	Analytical TAC Article 3 of Regulation (EC) No 847/96 shall not apply. Article 4 of Regulation (EC) No 847/96 shall not apply.

a Exclusively for by-catches. No directed fisheries are permitted under this TAC.

SpeciesUnicorn icefishChannichthys rhinoceratus		ZoneFAO 58.5.2 Antarctic(LIC/F5852.)
TAC	150ª	Analytical TAC Article 3 of Regulation (EC) No 847/96 shall not apply. Article 4 of Regulation (EC) No 847/96 shall not apply.
a Exclusively for by-	catches. No directed fisheries are permitted under this	TAC

SpeciesPatagonian toothfishDissostichus eleginoides		ZoneFAO 48.3 Antarctic(TOP/F483.)
TAC	2 400 ^a	Analytical TAC Article 3 of Regulation (EC) No 847/96 shall not apply. Article 4 of Regulation (EC) No 847/96 shall not apply.

a This TAC is applicable for longline fishery for the period from 16 April to 31 August 2014 and for pot fishery for the period from 1 December 2013 to 30 November 2014.

Special conditions:

Within the limits of the abovementioned quota, no more than the quantities given below may be taken in the Subareas specified:

Management Area A: 48° W to 43° 30' W – 52° 30' S to 56° S (TOP/*F483A)	0
Management Area B: 43° 30′ W to 40° W – 52° 30′ S to 56° S (TOP/*F483B)	720
Management Area C: 40° W to 33° 30′ W – 52° 30′ S to 56° S (TOP/*F483C)	1 680

SpeciesPatagonian toothfishDissostichus eleginoides		ZoneFAO 48.4 Antarctic North(TOP/F484N.)
TAC	45ª	Analytical TAC Article 3 of Regulation (EC) No 847/96 shall not apply. Article 4 of Regulation (EC) No 847/96 shall not apply.

a This TAC is applicable within the area bounded by latitudes 55° 30′ S and 57° 20′ S and by longitudes 25° 30′ W and 29° 30′ W.

SpeciesAntarctic toothfishDissostichus mawsoni		ZoneFAO 48.4 Antarctic South(TOA/F484S.)
TAC	24ª	Analytical TAC Article 3 of Regulation (EC) No 847/96 shall not apply. Article 4 of Regulation (EC) No 847/96 shall not apply.

a This TAC is applicable within the area bounded by latitudes 57° 20′ S and 60° 00′ S and by longitudes 24° 30′ W and 29° 00′ W.

SpeciesPatagonian toothfishDissostichus eleginoides		ZoneFAO 58.5.2 Antarctic(TOP/F5852.)
TAC	2 730ª	Antarctic(TOP/F5852.)Analytical TACArticle 3 of Regulation (ECNo 847/96 shall not apply.Article 4 of Regulation (ECNo 847/96 shall not apply.

a This TAC is applicable for west of 79° 20' E only. Fishing east of this meridian within this zone is prohibited.

SpeciesKrill <i>Euphausia superba</i>		ZoneFAO 48(KRI/F48.)
TAC	5 610 000	Analytical TAC Article 3 of Regulation (EC) No 847/96 shall not apply. Article 4 of Regulation (EC) No 847/96 shall not apply.

Special conditions:

Within the limit of a total combined catch of 620 000 tonnes, no more than the quantities given below may be taken in the subareas specified:

Division 48.1 (KRI/*F481.)	155 000
Division 48.2 (KRI/*F482.)	279 000
Division 48.3 (KRI/*F483.)	279 000
Division 48.4 (KRI/*F484.)	93 000

SpeciesKrillEuphausia superba		ZoneFAO 58.4.1 Antarctic(KRI/F5841.)
TAC	440 000	Analytical TAC Article 3 of Regulation (EC) No 847/96 shall not apply. Article 4 of Regulation (EC) No 847/96 shall not apply.

Special conditions:

Within the limits of the abovementioned quota, no more than the quantities given below may be taken in the subareas specified:

Division 58.4.1 west of 115° E (KRI/*F-41W)	277 000
Division 58.4.1 east of 115° E (KRI/*F-41E)	163 000

SpeciesKrillEuphausia superba		ZoneFAO 58.4.2 Antarctic(KRI/F5842.)
TAC	2 645 000	Analytical TAC Article 3 of Regulation (EC) No 847/96 shall not apply. Article 4 of Regulation (EC) No 847/96 shall not apply.

Special conditions:

Within the limits of the abovementioned quota, no more than the quantities given below may be taken in the subareas specified:

Division 58.4.2 west of 55° E (KRI/*F-42W)	260 000
Division 58.4.2 east of 55° E (KRI/*F-42E)	192 000

SpeciesHumped rockcodGobionotothen gibberifrons		ZoneFAO 48.3 Antarctic(NOG/F483.)
TAC	1 470 ^a	Analytical TAC
a Exclusively for by-catches. No directed fisheries are permitted under this TAC.		

Article 3 of Regulation (EC)
Article 3 of Regulation (EC) No 847/96 shall not apply.
Article 4 of Regulation (EC) No 847/96 shall not apply.
No 847/96 shall not apply.

a Exclusively for by-catches. No directed fisheries are permitted under this TAC.

SpeciesGrey rockcodLepidonotothen squamifrons		ZoneFAO 48.3 Antarctic(NOS/F483.)
TAC	300ª	Antarctic(NOS/F483.) Analytical TAC Article 3 of Regulation (EC No 847/96 shall not apply. Article 4 of Regulation (EC No 847/96 shall not apply.

a Exclusively for by-catches. No directed fisheries are permitted under this TAC.

SpeciesGrey rockcodLepidonotothen squamifrons		ZoneFAO 58.5.2 Antarctic(NOS/F5852.)
TAC	80 ^a	Analytical TAC Article 3 of Regulation (EC) No 847/96 shall not apply. Article 4 of Regulation (EC) No 847/96 shall not apply.

a Exclusively for by-catches. No directed fisheries are permitted under this TAC.

SpeciesGrenadiersMacrourus spp.		ZoneFAO 58.5.2 Antarctic(GRV/F5852.)
TAC	360ª	Analytical TAC Article 3 of Regulation (EC) No 847/96 shall not apply. Article 4 of Regulation (EC) No 847/96 shall not apply.

a Exclusively for by-catches. No directed fisheries are permitted under this TAC.

SpeciesGrenadiersMacrourus spp.		ZoneFAO 48.3 Antarctic(GRV/F483.)
TAC	120ª	Analytical TAC Article 3 of Regulation (EC) No 847/96 shall not apply. Article 4 of Regulation (EC) No 847/96 shall not apply.

a Exclusively for by-catches. No directed fisheries are permitted under this TAC.

SpeciesMarbled rockcodNotothenia rossii		ZoneFAO 48.3 Antarctic(NOR/F483.)	
TAC	300 ^a	Analytical TAC Article 3 of Regulation (EC) No 847/96 shall not apply.	
a Exclusively for by-catches. No d	irected fisheries are permitted unde	r this TAC.	

		Article 4 of Regulation (EC) No 847/96 shall not apply.
a Exclusively for by-catches. No di	rected fisheries are permitted under this	TAC.
SpeciesCrabsParalomis sp	р.	ZoneFAO 48.3 Antarctic(PAI/F483.)
TAC	0	Analytical TAC Article 3 of Regulation (EC) No 847/96 shall not apply. Article 4 of Regulation (EC) No 847/96 shall not apply.
SpeciesSouth Georgia icef georgianus	ish <i>Pseudochaenichthys</i>	ZoneFAO 48.3 Antarctic(SGI/F483.)
ТАС	300 ^a	Analytical TAC Article 3 of Regulation (EC) No 847/96 shall not apply. Article 4 of Regulation (EC) No 847/96 shall not apply.

a Exclusively for by-catches. No directed fisheries are permitted under this TAC.

SpeciesSkates and rays <i>Rajiformes</i>		ZoneFAO 58.5.2 Antarctic(SRX/F5852.)
TAC	120ª	Analytical TAC Article 3 of Regulation (EC) No 847/96 shall not apply. Article 4 of Regulation (EC) No 847/96 shall not apply.

a Exclusively for by-catches. No directed fisheries are permitted under this TAC.

SpeciesSkates and	l rays <i>Rajiformes</i>	ZoneFAO 48.3 Antarctic(SRX/F483.)
TAC	120ª	Analytical TAC Article 3 of Regulation (EC) No 847/96 shall not apply. Article 4 of Regulation (EC) No 847/96 shall not apply.

a Exclusively for by-catches. No directed fisheries are permitted under this TAC.

SpeciesOther species		ZoneFAO 58.5.2 Antarctic(OTH/F5852.)	
TAC	50 ^a	Analytical TAC Article 3 of Regulation (EC) No 847/96 shall not apply. Article 4 of Regulation (EC) No 847/96 shall not apply.	

a Exclusively for by-catches. No directed fisheries are permitted under this TAC.

U.K.

ANNEX IF

SOUTH-EAST ATLANTIC OCEAN SEAFO CONVENTION AREA

These TACs are not allocated to the members of SEAFO and hence the Union's share is undetermined. Catches are monitored by the Secretariat of SEAFO, who will communicate when fishing shall cease due to TAC exhaustion.

SpeciesAlfonsinos <i>Beryx</i> spp.		ZoneSEAFO(ALF/ SEAFO)	
TAC200SpeciesDeep-sea red crabChaceon spp.		Precautionary TAC	
		ZoneSEAFO Sub-Division B1 [*] (GER/F47NAM)	
TAC 200		Precautionary TAC	
a For the purpose of	this TAC, the area open to the fishery is defined	d as having:	

- its western boundary on the longitude 0° E,
- its northern boundary on the latitude 20° S,
- its southern boundary on the latitude 28° S, and
- the eastern boundary outer limits of the Namibian EEZ.

SpeciesDeep-sea	red crab <i>Chaceon</i> spp.	ZoneSEAFO, excluding Sub-Division B1(GER/ F47X)	
TAC 200		Precautionary TAC	
SpeciesPatagonia	nn toothfish <i>Dissostichus eleginoides</i>	ZoneSEAFO Sub-Area D(TOP/F47D)	

TAC 276 Precautionary TAC

SpeciesOrange roughyHoplostethus atlanticus **ZoneSEAFO Sub-Division** B1^a(ORY/F47NAM) TAC 0 Precautionary TAC

For the purpose of this Annex, the area open to the fishery is defined as having: a

its western boundary on the longitude 0° E,

- its northern boundary on the latitude 20° S,
- its southern boundary on the latitude 28° S, and
- the eastern boundary outer limits of the Namibian EEZ. _

SpeciesOrange roughy <i>Hoplostethus atlanticus</i>		ZoneSEAFO, excluding Sub-Division B1(ORY/ F47X)
TAC	50	Precautionary TAC

U.K.

ANNEX IG

SOUTHERN BLUEFIN TUNA - ALL AREAS

SpeciesSouthern bluefin tunaThunnus maccoyii		ZoneAll areas(SBF/ F41-81)	
Union	10 ^a	Analytical TAC Article 3 of Regulation (EC)	
ТАС	12 449 Articl No 84 Articl No 84		

a Exclusively for by-catches. No directed fisheries are permitted under this quota.

U.K.

ANNEX IH

WCPFC CONVENTION AREA

SpeciesSwordfish <i>Xiphias gl</i>	adius	ZoneWCPFC Convention Area south of 20° S(SWO/ F7120S)		
Union	3 170,36	Precautionary TAC		
TAC	Not relevant			

U.K.

[^{F7}ANNEX IJ

SPRFMO CONVENTION AREA

Species:	Jack mackerel7 <i>murphyi</i>	Trachurus Zone: 6 552,08		SPRFMO Convention Area(CJM/ SPRFMO)
Germany		6 552,08		
The Netherlands	_	7 101,78		
Lithuania	_	4 559,1		
Poland	-	7 839,05		
Union	_	26 052		
TAC		Not relevant		Analytical TAC Article 3 of Regulation (EC) No 847/96 shall not apply Article 4 of Regulation (EC) No 847/96 shall not apply]

U.K.

ANNEX IIA

FISHING EFFORT FOR VESSELS IN THE CONTEXT OF THE MANAGEMENT OF CERTAIN COD, PLAICE AND SOLE STOCKS IN ICES DIVISIONS IIIA, VIA, VIIA, VIID, ICES SUBAREA IV AND UNION WATERS OF ICES DIVISIONS IIA AND VB

1. Scope U.K.

- 1.1. This Annex shall apply to Union vessels carrying on board or deploying any of the gears referred to in point 1 of Annex I to Regulation (EC) No 1342/2008 and present in any of the geographical areas specified in point 2 of this Annex.
- 1.2. This Annex shall not apply to vessels of less than 10 metres' length overall. Those vessels shall not be required to carry fishing authorisations issued in accordance with Article 7 of Regulation (EC) No 1224/2009. Member States concerned shall assess the fishing effort of those vessels by effort groups to which they belong, using appropriate sampling methods. During 2014, the Commission shall seek scientific advice for evaluating the effort deployment of those vessels, with a view to their future inclusion into the effort regime.

2. **Regulated gears and geographical areas** U.K.

For the purposes of this Annex, the gear groupings referred to in point 1 of Annex I to Regulation (EC) No 1342/2008 ("regulated gear") and the groupings of geographical areas referred to in point 2 of that Annex shall apply.

3. Authorisations U.K.

If a Member State deems so appropriate in order to reinforce the sustainable implementation of this effort regime, it may introduce a prohibition to fish with a regulated gear in any of the geographical areas to which this Annex applies by any of vessels flying its flag which has no record of such fishing activity, unless it ensures that equivalent capacity, measured in kilowatts, is prevented from fishing in that area.

4. Maximum allowable fishing effort U.K.

- 4.1. The maximum allowable effort referred to in Article 12(1) of Regulation (EC) No 1342/2008 and in Article 9(2) of Regulation (EC) No 676/2007 for the 2014 management period, i.e. from 1 February 2014 to 31 January 2015, for each of the effort groups of each Member State is set out in Appendix 1 to this Annex.
- 4.2. The maximum levels of annual fishing effort set in accordance with Regulation (EC) No 1954/2003⁽³⁴⁾ shall not affect the maximum allowable fishing effort set in this Annex.

5. **Management** U.K.

- 5.1. Member States shall manage the maximum allowable effort in accordance with the conditions laid down in Article 9 of Regulation (EC) No 676/2007, Article 4 and Articles 13 to 17 of Regulation (EC) No 1342/2008 and Articles 26 to 35 of Regulation (EC) No 1224/2009.
- 5.2. A Member State may establish management periods for allocating all or parts of the maximum allowable effort to individual vessels or groups of vessels. In such case, the number of days or hours for which a vessel may be present within the area during a

management period shall be fixed at the discretion of the Member State concerned. During any such management periods, the Member State concerned may reallocate effort between individual vessels or groups of vessels.

5.3. If a Member State authorises vessels flying its flag to be present within an area by hours, it shall continue measuring the consumption of days in accordance with the conditions referred to in point 5.1. Upon request by the Commission, the Member State concerned shall demonstrate its precautionary measures taken to avoid an excessive consumption of effort within the area due to a vessel terminating presences in the area before the end of a 24-hour period.

6. **Fishing effort report** U.K.

Article 28 of Regulation (EC) No 1224/2009 shall apply to vessels falling under the scope of this Annex. The geographical area referred to in that Article shall be understood, for the purpose of cod management, as each of the geographical areas referred to in point 2 of this Annex.

7. **Communication of relevant data** U.K.

Member States shall transmit to the Commission the data on fishing effort deployed by their fishing vessels in accordance with Articles 33 and 34 of Regulation (EC) No 1224/2009. These data shall be transmitted via the Fisheries Data Exchange System or any future data collection system implemented by the Commission.

U.K.

(a)Kattegat:			
Regulated gear	DK	DE	SE
TR1	197 929	4 212	16 610
TR2	830 041	5 240	327 506
TR3	441 872	0	490
BT1	0	0	0
BT2	0	0	0
GN	115 456	26 534	13 102
GT	22 645	0	22 060
LL	1 100	0	25 339

MAXIMUM ALLOWABLE FISHING EFFORT IN KILOWATT DAYS

Appendix 1 to Annex IIA

(b)Skagerrak, that part of ICES division IIIa not covered by the Skagerrak and the Kattegat; ICES subarea IV and Union waters of ICES division IIa; ICES division VIId:

Regulat	te B E	DK	DE	ES	FR	IE	NL	SE	UK
gear									
TR1	895	3 385 928	954 390	1 409	1 505 354	157	257 266	172 064	[^{F11} 6 185 460]

(b)Skagerrak, that part of ICES division IIIa not covered by the Skagerrak and the Kattegat;
ICES subarea IV and Union waters of ICES division IIa; ICES division VIId:

		1	1	1		1	1	1	
TR2	193	2 841	357	0	6 496	10 976	748	604	[^{F11} 5
	676	906	193		811		027	071	037
									332]
TR3	0	2 545	257	0	101	0	36 617	1 024	[^{F11} 8
		009			316				482]
DT1	1.407	1 1 5 7	20.071	0	0	0	000	0	
BT1	1 427	1 157	29 271	0	0	0	999	0	[^{F11} 1
	574	265					808		739
									759]
BT2	5 401	79 212	1 375	0	1 202	0	28 307	0	[^{F11} 6
	395		400		818		876		116
									437]
GN	163	2 307	224	0	342	0	438	74 925	-
UN	531	977	484	0	579	0	664	14 923	[^{F11} 546
	331	9//	404		579		004		303]
GT	0	224	467	0	4 338	0	0	48 968	[^{F11} 14
		124			315				004]
LL	0	56 312	0	245	125	0	0	110	
LL	U	50 512	U	243	123	U	U	468	[^{F11} 134
					141			400	880]

(c)ICES division VIIa:

Regulated	BE	FR	IE	NL	UK
gear					
TR1	0	48 193	33 539	0	339 592
TR2	10 166	744	475 649	0	1 086 399
TR3	0	0	1 422	0	0
BT1	0	0	0	0	0
BT2	843 782	0	514 584	200 000	111 693
GN	0	471	18 255	0	5 970
GT	0	0	0	0	158
LL	0	0	0	0	70 614

(d)ICES division VIa and Union waters of ICES division Vb:

Regulated gear	BE	DE	ES	FR	IE	UK
TR1	0	9 320	249 152	1 057 828	428 820	[^{F11} 1 033 273]
TR2	0	0	0	34 926	14 371	[^{F11} 2 203 071]
TR3	0	0	0	0	273	[^{F11} 16 027]
BT1	0	0	0	0	0	[^{F11} 117 544]

(d)ICES div	(d)ICES division VIa and Union waters of ICES division Vb:									
BT2	0	0	0	0	3 801	[^{F11} 4 626]				
GN	0	35 442	13 836	302 917	5 697	[^{F11} 213 454]				
GT	0	0	0	0	1 953	[^{F11} 145]				
LL	0	0	1 402 142	184 354	4 250	[^{F11} 630 040]				

U.K.

ANNEX IIB

FISHING EFFORT FOR VESSELS IN THE CONTEXT OF THE RECOVERY OF CERTAIN SOUTHERN HAKE AND NORWAY LOBSTER STOCKS IN ICES DIVISIONS VIIIC AND IXA EXCLUDING THE GULF OF CÁDIZ

CHAPTER I U.K.

General provisions

1. Scope U.K.

This Annex shall apply to Union vessels of 10 metres' length overall or more carrying on board or deploying trawls, Danish seines or similar gears of mesh size equal to or larger than 32 mm and gill-nets of mesh size equal to or larger than 60 mm or bottom longlines in accordance with Regulation (EC) No 2166/2005, and present in ICES divisions VIIIc and IXa excluding the Gulf of Cádiz.

2. **Definitions U.K.**

For the purposes of this Annex:

- (a) 'gear grouping' means the grouping consisting of the following two gear categories:
 - (i) trawls, Danish seines or similar gears of mesh size equal to or larger than 32 mm and
 - (ii) gill-nets of mesh size equal to or larger than 60 mm and bottom longlines;
- (b) 'regulated gear' means any of the two gear categories belonging to the gear grouping;
- (c) 'area' means ICES divisions VIIIc and IXa excluding the Gulf of Cádiz;
- (d) '2014 management period' means the period from 1 February 2014 to 31 January 2015;
- (e) 'special conditions' means the special conditions set out in point 6.1.

3. **Limitation in activity** U.K.

Without prejudice to Article 29 of Regulation (EC) No 1224/2009, each Member State shall ensure that, when carrying on board any regulated gear, Union vessels flying its flag shall be present within the area for no more than the number of days specified in Chapter III of this Annex.

CHAPTER II U.K.

Authorisations

4. **Authorised vessels U.K.**

- 4.1. A Member State shall not authorise fishing with a regulated gear in the area by any of vessels flying its flag which have no record of such fishing activity in the years 2002 to 2013 in the area, excluding the record of fishing activities as a result of transfer of days between fishing vessels, unless it ensures that equivalent capacity, measured in kilowatts, is prevented from fishing in the area.
- 4.2. A vessel flying the flag of a Member State having no quotas in the area shall not be authorised to fish in the area with a regulated gear, unless the vessel is allocated a quota after a transfer as permitted in accordance with Article 20(5) of Regulation (EC) No 2371/2002 and is allocated days at sea in accordance with point 11 or 12 of this Annex.

CHAPTER III U.K.

Number of days present within the area allocated to union vessels

5. Maximum number of days U.K.

- 5.1. During the 2014 management period, the maximum number of days at sea for which a Member State may authorise a vessel flying its flag to be present within the area having carried on board any regulated gear is shown in Table I.
- 5.2. If a vessel is able to demonstrate that its hake catches represent less than 4 % of the total live weight of fish caught in a given fishing trip, the flag Member State of the vessel shall be allowed not to count the days at sea associated with that fishing trip against the applicable maximum number of days at sea as set out in Table I.

6. **Special conditions for the allocation of days** U.K.

- 6.1. For the purposes of fixing the maximum number of days at sea an Union vessel may be authorised by its flag Member State to be present within the area, the following special conditions shall apply in accordance with Table I: U.K.
- (a) the total landings of hake in the year 2011 or 2012 made by the vessel concerned shall represent less than 5 tonnes according to the landings in live weight; and
- (b) the total landings of Norway lobster in the year 2011 or 2012 made by the vessel concerned shall represent less than 2,5 tonnes according to the landings in live weight.
- 6.2. If a vessel benefits from an unlimited number of days as a result of its compliance with the special conditions, the vessel's landings in the 2014 management period shall not exceed 5 tonnes of the total landings in live weight of hake and 2,5 tonnes of the total landings in live weight of Norway lobster.
- 6.3. When either of the special conditions is not met by a vessel, that vessel shall, with immediate effect, no longer be entitled to the allocation of days corresponding to the given special condition.
- 6.4. The application of the special conditions referred to in point 6.1. may be transferred from one vessel to one or more other vessels which replace that vessel in the fleet, provided that the replacing vessel uses similar gear and does not have in any year of its

operation a record of landings of hake and Norway lobster higher than the quantities specified in point 6.1. U.K.

Table I

Maximum number of days a vessel may be present within the area by fishing gear per year

Special condition	Regulated gear	Maximum number of days				
	Bottom trawls,	ES	127			
	Danish seines and similar trawls of	FR	121			
	mesh size ≥ 32 mm, gill-nets of mesh size ≥ 60 mm and bottom longlines	PT	126			
6.1.(a) and 6.1.(b)	Bottom trawls, Danish seines and similar trawls of mesh size ≥ 32 mm, gill-nets of mesh size ≥ 60 mm and bottom longlines	Unlimited	1			

7. **Kilowatt day system** U.K.

- 7.1. A Member State may manage its fishing effort allocations in accordance with a kilowatt days system. Through that system it may authorise any vessel concerned by any regulated gear and special conditions as set out in Table I to be present within the area for a maximum number of days which is different from that set out in that Table, provided that the overall amount of kilowatt days corresponding to the regulated gear and to the special conditions is respected.
- 7.2. This overall amount of kilowatt days shall be the sum of all individual fishing efforts allocated to the vessels flying the flag of that Member State and qualified for the regulated gear and, where applicable, the special conditions. Such individual fishing efforts shall be calculated in kilowatt days by multiplying the engine power of each vessel by the number of days at sea it would benefit from, according to Table I, if point 7.1. were not applied. For as long as the number of days is unlimited according to Table I, the relevant number of days the vessel would benefit from is 360.
- 7.3. A Member State wishing to benefit from the system referred to in point 7.1. shall submit a request to the Commission, with reports in electronic format containing, for the regulated gear and special conditions as laid down in Table I, the details of the calculation based on: U.K.
- (a) list of vessels authorised to fish by indicating their Union fishing fleet register number (CFR) and their engine power;
- (b) track record of 2011 and 2012 for such vessels reflecting the catch composition defined in the special condition referred to in point 6.1.(a) or (b), if these vessels are qualified for such special conditions;

- (c) the number of days at sea for which each vessel would have initially been authorised to fish according to Table I and the number of days at sea which each vessel would benefit from in application of point 7.1.
- 7.4. On the basis of that request, the Commission shall assess whether the conditions referred to in point 7 are complied with and, where applicable, may authorise that Member State to benefit from the system referred to in point 7.1.

8. Allocation of additional days for permanent cessation of fishing activities U.K.

- 8.1. An additional number of days at sea on which a vessel may be authorised by its flag Member State to be present within the area when carrying on board any regulated gear may be allocated to a Member State by the Commission on the basis of permanent cessations of fishing activities that have taken place between 1 February 2013 and 31 January 2014 either in accordance with Article 23 of Regulation (EC) No 1198/2006⁽³⁵⁾ or Regulation (EC) No 744/2008⁽³⁶⁾. Permanent cessations resulting from any other circumstances may be considered by the Commission on a case-by-case basis, following a written and duly motivated request from the Member State concerned. Such written request shall identify the vessels concerned and confirm, for each of them, that they shall never return to fishing activities.
- 8.2. The effort expended in 2003 measured in kilowatt days of the withdrawn vessels using the regulated gear shall be divided by the effort expended by all vessels using that gear during 2003. The additional number of days at sea shall be then calculated by multiplying the ratio so obtained by the number of days that would have been allocated according to Table I. Any part of a day resulting from that calculation shall be rounded to the nearest whole day.
- 8.3. Points 8.1. and 8.2. shall not apply where a vessel has been replaced in accordance with point 3 or 6.4., or when the withdrawal has already been used in previous years to obtain additional days at sea.
- 8.4. A Member State wishing to benefit from the allocations referred to in point 8.1. shall submit a request to the Commission, by 15 June 2014, with reports in electronic format containing, for the gear grouping and special conditions as laid down in Table I, the details of the calculation based on: U.K.
- (a) lists of withdrawn vessels with their Union fishing fleet register number (CFR) and their engine power;
- (b) the fishing activity deployed by such vessels in 2003 calculated in days at sea according to the grouping of fishing gears and, if necessary, special conditions.
- 8.5. On the basis of such a request by a Member State the Commission may, by means of implementing acts, allocate that Member State a number of days additional to that referred to in point 5.1. for that Member State. Those implementing acts shall be adopted in accordance with the examination procedure referred to in Article 42(2).
- 8.6. During the 2014 management period, a Member State may re-allocate those additional days at sea to all or part of the vessels remaining in fleet and qualified for the regulated gears. Additional days stemming from a withdrawn vessel that benefited from a special condition referred to in point 6.1.(a) or (b) may not be allocated to a vessel remaining active that does not benefit from a special condition.
- 8.7. When the Commission allocates additional days at sea due to a permanent cessation of fishing activities during the 2014 management period, the maximum number of

days per Member State and gear shown in Table I shall be adjusted accordingly for the 2014 management period.

9. Allocation of additional days for enhanced scientific observer coverage U.K.

- 9.1. Three additional days on which a vessel may be present within the area when carrying on board any regulated gear may be allocated to a Member State by the Commission on the basis of an enhanced programme of scientific observer coverage in partnership between scientists and the fishing industry. Such a programme shall focus in particular on levels of discarding and on catch composition and shall go beyond the requirements on data collection, as laid down in Regulation (EC) No 199/2008⁽³⁷⁾ and its implementing rules for national programmes.
- 9.2. Scientific observers shall be independent from the owner, the master of the vessel and any crew member.
- 9.3. A Member State wishing to benefit from the allocations referred to in point 9.1. shall submit a description of its enhanced scientific observer coverage programme to the Commission for approval.
- 9.4. On the basis of that description, and after consultation with STECF, the Commission may, by means of implementing acts, allocate the Member State concerned a number of days additional to that referred to in point 5.1. for that Member State and for the vessels, the area and gear concerned by the enhanced programme of scientific observers. Those implementing acts shall be adopted in accordance with the examination procedure referred to in Article 42(2).
- 9.5. If an enhanced scientific observer coverage programme submitted by a Member State has been approved by the Commission in the past and the Member State concerned wishes to continue its application without changes, it shall inform the Commission of the continuation of that programme four weeks before the beginning of the period for which the programme applies.

CHAPTER IV U.K.

Management

10. **General obligation** U.K.

Member States shall manage the maximum allowable effort in accordance with the conditions laid down in Article 8 of Regulation (EC) No 2166/2005 and Articles 26 to 35 of Regulation (EC) No 1224/2009.

11. Management periods U.K.

- 11.1. A Member State may divide the days present within the area set out in Table I into management periods of durations of one or more calendar months.
- 11.2. The number of days or hours for which a vessel may be present within the area during a management period shall be fixed by the Member State concerned.
- 11.3. Where a Member State authorises vessels flying its flag to be present within the area by hours, the Member State shall continue measuring the consumption of days as specified in point 10. Upon request by the Commission, the Member State shall demonstrate its precautionary measures taken to avoid an excessive consumption of

days within the area due to a vessel terminating presences in the area before the end of a 24-hour period.



Exchanges of fishing effort allocations

12. Transfer of days between fishing vessels flying the flag of a member state U.K.

- 12.1. A Member State may permit any fishing vessel flying its flag to transfer days present within the area for which it has been authorised to another vessel flying its flag within the area, provided that the product of the days received by a vessel multiplied by its engine power in kilowatts (kilowatt days) is equal to or less than the product of the days transferred by the donor vessel and the engine power in kilowatts of that vessel. The engine power in kilowatts of the vessels shall be that recorded for each vessel in the Union fishing fleet register.
- 12.2. The total number of days present within the area transferred in accordance with point 12.1., multiplied by the engine power in kilowatts of the donor vessel, shall not be higher than the donor vessel's average annual days track record in the area as verified by the fishing logbook in the years 2011 and 2012 multiplied by the engine power in kilowatts of that vessel.
- 12.3. The transfer of days as described in point 12.1. shall be permitted between vessels operating with any regulated gear and during the same management period.
- 12.4. The transfer of days is only permitted for vessels benefiting from an allocation of fishing days without special conditions.
- 12.5. On request from the Commission, Member States shall provide information on the transfers that have taken place. The format of spreadsheets for the collection and transmission of information referred to in this point may be established by the Commission, by means of implementing acts. Those implementing acts shall be adopted in accordance with the examination procedure referred to in Article 42(2).

13. Transfer of days between fishing vessels flying the flag of different member states U.K.

Member States may permit the transfer of days present within the area for the same management period and within the area between any fishing vessels flying their flags provided that points 4.1. and 4.2. and 12 apply *mutatis mutandis*. Where Member States decide to authorise such a transfer, they shall notify the Commission, before the transfer takes place, of the details of the transfer, including the number of days to be transferred, the fishing effort and, where applicable, the fishing quotas relating thereto.

CHAPTER VI U.K.

Reporting obligations

14. **Fishing effort report** U.K.

Article 28 of Regulation (EC) No 1224/2009 shall apply to vessels falling under the scope of this Annex. The geographical area referred to in that Article shall be understood as the area specified in point 2 of this Annex.

15. **Collection of relevant data** U.K.

Member States, on the basis of information used for the management of fishing days present within the area as set out in this Annex, shall collect on a quarterly basis the information about total fishing effort deployed within the area for towed gears and static gears, effort deployed by vessels using different types of gear in the area, and the engine power of those vessels in kilowatt days.

16. **Communication of relevant data** U.K.

Upon request from the Commission, Member States shall make available to the Commission a spreadsheet with data specified in point 15 in the format specified in Tables II and III by sending it to the appropriate electronic mailbox address, which shall be communicated to the Member States by the Commission. Member States shall, upon the Commission's request, send to the Commission detailed information on effort allocated and consumed covering all or parts of the 2013 and 2014 management periods, using the data format specified in Tables IV and V.

TABLE II

Reporting format kW-day information by year

Member State	Gear	Year	Cumulative effort declaration
(1)	(2)	(3)	(4)

TABLE III

Name of field **Definition and** Maximum number Alignment^aL(eft)/ of characters/digits R(ight) comments 3 Member State (1)Member (Alpha-3 ISO code) State in which the vessel is registered 2 One of the following (2)Gear gear types: TR =trawls, Danish seines and similar gear \geq 32 mm GN = gillnets ≥ 60 mm LL =bottom longlines Either 2006 or 2007 4 (3) Year or 2008 or 2009 or 2010 or 2011 or 2012 or 2013 or 2014 Information relevant for transmission of data by fixed-length formatting,

Data format kW-day information by year

(4) Cumulative effort declaration	7	R	Cumulative amount of fishing effort expressed in kilowatt days deployed from 1 January until 31 December of the relevant year
---	---	---	---

a Information relevant for transmission of data by fixed-length formatting.

TABLE IV

Reporting format for vessel-related information

Ment State			r kf n ma	0			ed	Special condition applying to notified gear(s)		Days eligible using notified gear(s)			Days spent with notified gear(s)			Transfer of days				
				No 1	No 2	No 3		gea No 1		No 3	•••	No 1	No 2	No 3	•••	No 1	No 2	No 3		
(1)	(2)	(3)	(4)	(5)	(5)	(5)	(5)	(6)	(6)	(6)	(6)	(7)	(7)	(7)	(7)	(8)	(8)	(8)	(8)	(9)

TABLE V

Data format for vessel-related information

Name of field		Maximum number of characters/digits	Alignment ^a L(eft)/ R(ight)	Definition and comments		
(1)	Member State	3		Member State (Alpha-3 ISO code) in which vessel is registered		
(2)	CFR	12		Union fishing fleet register number (CFR) Unique identification number of a fishing vessel Member State (Alpha-3 ISO code) followed by an identifying series (9 characters). Where a series has fewer than 9 characters, additional zeros shall be inserted on the left hand side		

a Information relevant for transmission of data by fixed-length formatting.

b Commission Regulation (EEC) No 1381/87 of 20 May 1987 establishing detailed rules concerning the marking and documentation of fishing vessels (OJ L 132, 21.5.1987, p. 9).

		1.4	T	TT I D I
(3)	External marking	14	L	Under Regulation (EEC) No 1381/87 ^b
(4)	Length of management period	2	L	Length of the management period measured in months
(5)	Gears notified	2	L	One of the following gear types: TR =trawls, Danish seines and similar gear ≥ 32 mm GN =gillnets ≥ 60 mm LL =bottom longlines
(6)	Special condition applying to notified gear(s)	2	L	Indication of which, if any, of the special condition referred to in point 6.1.(a) or (b) of Annex IIB that apply
(7)	Days eligible using notified gear(s)	3	L	Number of days for which the vessel is eligible under Annex IIB for the choice of gears and length of management period notified
(8)	Days spent with notified gear(s)	3	L	Number of days the vessel actually spent present within the area and using a gear corresponding to gear notified during the notified management period
(9) a Infor	Transfers of days	4 ransmission of data by fixed-leng	L	For days transferred indicate '– number of days transferred' and for days received indicate '+ number of days transferred'

a Information relevant for transmission of data by fixed-length formatting.

b Commission Regulation (EEC) No 1381/87 of 20 May 1987 establishing detailed rules concerning the marking and documentation of fishing vessels (OJ L 132, 21.5.1987, p. 9).

ANNEX IIC

FISHING EFFORT FOR VESSELS IN THE CONTEXT OF THE MANAGEMENT OF WESTERN CHANNEL SOLE STOCKS IN ICES DIVISION VIIe

CHAPTER I U.K.

General provisions

1. Scope U.K.

- 1.1. This Annex shall apply to Union vessels of 10 metres length overall or more carrying on board or deploying beam trawls of mesh size equal to or greater than 80 mm and static nets including gill-nets, trammel-nets and tangle-nets with mesh size equal to or less than 220 mm in accordance with Regulation (EC) No 509/2007, and present in ICES division VIIe. For the purposes of this Annex, a reference to the 2014 management period means the period from 1 February 2014 to 31 January 2015.
- 1.2. Vessels fishing with static nets with mesh size equal to or larger than 120 mm and with track records of less than 300 kg live weight of sole per year during the three previous years, according to their fishing records, shall be exempt from the application of this Annex subject to the following conditions: U.K.
- (a) such vessels catch less than 300 kg live weight of sole during the 2014 management period;
- (b) such vessels do not tranship any fish at sea to another vessel;
- (c) by 31 July 2014 and 31 January 2015 each Member State concerned make a report to the Commission on these vessels' catch records for sole in the three previous years as well as on catches of sole in 2014.

Where any of these conditions is not met, the vessels concerned shall, with immediate effect, cease to be exempt from the application of this Annex.

2. **Definitions** U.K.

For the purposes of this Annex the following definitions shall apply:

- (a) 'gear grouping' means the grouping consisting of the following two gear categories:
 - (i) beam trawls of mesh size equal to or greater than 80 mm and
 - (ii) static nets, including gill-nets, trammel nets and tangle-nets, with mesh size equal to or less than 220 mm;
- (b) 'regulated gear' means any of the two gear categories belonging to the gear grouping;
- (c) 'area' means ICES division VIIe;
- (d) '2014 management period' means the period from 1 February 2014 to 31 January 2015.

3. Limitation in activity U.K.

Without prejudice to Article 29 of Regulation (EC) No 1224/2009, each Member State shall ensure that, when carrying on board any regulated gear, Union vessels flying its flag and

registered in the Union shall be present within the area for no more than the number of days set out in Chapter III of this Annex.



Authorisations

4. **Authorised vessels U.K.**

- 4.1 A Member State shall not authorise fishing with a regulated gear in the area by any of vessels flying its flag which have no record of such fishing activity in the years 2002 to 2013 in that area unless it ensures that equivalent capacity, measured in kilowatts, is prevented from fishing in the area.
- 4.2 However, a vessel with a track record of using a regulated gear may be authorised to use a different fishing gear, provided that the number of days allocated to this latter gear is greater than or equal to the number of days allocated to the regulated gear.
- 4.3 A vessel flying the flag of a Member State having no quotas in the area shall not be authorised to fish in the area with a regulated gear, unless the vessel is allocated a quota after a transfer as permitted in accordance with Article 20(5) of Regulation (EC) No 2371/2002 and is allocated days at sea in accordance with point 10 or 11 of this Annex.

CHAPTER III U.K.

Number of days present within the area allocated to union vessels

5. **Maximum number of days** U.K.

During the 2014 management period, the maximum number of days at sea for which a Member State may authorise a vessel flying its flag to be present within the area having carried on board any regulated gear is shown in Table I.

TABLE I

Maximum number of days a vessel may be present within the area by category of regulated gear per year

Regulated gear	Maximum number of days	
Beam trawls of mesh size \geq	BE	164
80 mm	FR	175
	UK	207
Static nets with mesh size \leq	BE	164
220 mm	FR	178
	UK	164

6. **Kilowatt day system** U.K.

6.1. During the 2014 management period, a Member State may manage its fishing effort allocations in accordance with a kilowatt days system. Through that system it may

authorise any vessel concerned by any regulated gear as set out in Table I to be present within the area for a maximum number of days which is different from that set out in that Table, provided that the overall amount of kilowatt days corresponding to the regulated gear is respected.

- 6.2. This overall amount of kilowatt days shall be the sum of all individual fishing efforts allocated to the vessels flying the flag of that Member State and qualified for the regulated gear. Such individual fishing efforts shall be calculated in kilowatt days by multiplying the engine power of each vessel by the number of days at sea it would benefit from, according to Table I, if point 6.1. were not applied.
- 6.3. A Member State wishing to benefit from the system referred to in point 6.1. shall submit a request to the Commission, with reports in electronic format containing, for the regulated gear as laid down in Table I, the details of the calculation based on: U.K.
- (a) list of vessels authorised to fish by indicating their Union fishing fleet register number (CFR) and their engine power;
- (b) the number of days at sea for which each vessel would have initially been authorised to fish according to Table I and the number of days at sea which each vessel would benefit from in application of point 6.1.
- 6.4. On the basis of that request, the Commission shall assess whether the conditions referred to in point 6 are complied with and, where applicable, may authorise that Member State to benefit from the system referred to in point 6.1.

7. Allocation of additional days for permanent cessation of fishing activities U.K.

- [^{F7}7.1. An additional number of days at sea on which a vessel may be authorised by its flag Member State to be present within the area when carrying on board any regulated gear may be allocated to a Member State by the Commission on the basis of permanent cessations of fishing activities that have taken place between 1 February 2013 and 31 January 2014 either in accordance with Article 23 of Regulation (EC) No 1198/2006 or Regulation (EC) No 744/2008. Permanent cessations resulting from any other circumstances may be considered by the Commission on a case-by-case basis, following a written and duly motivated request from the Member State concerned. Such written request shall identify the vessels concerned and confirm, for each of them, that they shall never return to fishing activities.]
- 7.2. The effort expended in 2003 measured in kilowatt days of the withdrawn vessels using a given gear grouping shall be divided by the effort expended by all vessels using that gear grouping during 2003. The additional number of days at sea shall be then calculated by multiplying the ratio so obtained by the number of days that would have been allocated according to Table I. Any part of a day resulting from that calculation shall be rounded to the nearest whole day.
- 7.3. Points 7.1.and 7.2. shall not apply where a vessel has been replaced in accordance with point 4.2., or when the withdrawal has already been used in previous years to obtain additional days at sea.
- 7.4. A Member State wishing to benefit from the allocations referred to in point 7.1. shall submit a request to the Commission, by 15 June 2014, with reports in electronic format containing for the gear grouping as laid down in Table I, the details of the calculation based on: U.K.

- (a) lists of withdrawn vessels with their Union fishing fleet register number (CFR) and their engine power;
- (b) the fishing activity deployed by such vessels in 2003 calculated in days at sea according to the grouping of fishing gears.
- 7.5. On the basis of such a request by a Member State the Commission may, by means of implementing acts, allocate that Member State a number of days additional to that referred to in point 5 for that Member State. Those implementing acts shall be adopted in accordance with the examination procedure referred to in Article 42(2).
- 7.6. During the 2014 management period, a Member State may re-allocate those additional days at sea to all or part of the vessels remaining in fleet and qualified for the regulated gears.
- 7.7. Any additional number of days resulting from a permanent cessation of fishing activities allocated by the Commission for the 2013 management period shall be included in the maximum number of days per Member State shown in Table I and shall be allocated to the gear groupings in Table I. These additional days shall be subject to the adjustment in days at sea ceilings resulting from this Regulation for the 2014 management period.
- 7.8. By way of derogation from points 7.1 to 7.5, the Commission may exceptionally grant a Member State an allocation of additional days during the 2014 management period on the basis of permanent cessations of fishing activities that have taken place from 1 February 2004 to 31 January 2013, provided that they have not been already included in any request for additional days during that period.
- 8. Allocation of additional days for enhanced scientific observer coverage U.K.
- 8.1. Three additional days on which a vessel may be present within the area when carrying on board any regulated gear may be allocated between 1 February 2014 and 31 January 2015 to a Member State by the Commission on the basis of an enhanced programme of scientific observer coverage in partnership between scientists and the fishing industry. Such a programme shall focus in particular on levels of discarding and on catch composition and go beyond the requirements on data collection, as laid down in Regulation (EC) No 199/2008 and its implementing rules for national programmes.
- 8.2. Scientific observers shall be independent from the owner, the master of the fishing vessel and any crew member.
- 8.3. A Member State wishing to benefit from the allocations referred to in point 8.1. shall submit a description of its enhanced scientific observer coverage programme to the Commission for approval.
- 8.4. On the basis of that description, and after consultation with STECF, the Commission may, by means of implementing acts, allocate the Member State concerned a number of days additional to that referred to in point 5 for that Member State and for the vessels, the area and gear concerned by the enhanced programme of scientific observers. Those implementing acts shall be adopted in accordance with the examination procedure referred to in Article 42(2).
- 8.5. If an enhanced scientific observer coverage programme submitted by a Member State has been approved by the Commission in the past and the Member State concerned wishes to continue its application without changes, it shall inform the Commission of

the continuation of that programme four weeks before the beginning of the period for which the programme applies.



Management

9. **General obligation** U.K.

Member States shall manage the maximum allowable effort in accordance with Articles 26 to 35 of Regulation (EC) No 1224/2009.

10. **Management periods** U.K.

- 10.1. A Member State may divide the days present within the area set out in Table I into management periods of durations of one or more calendar months.
- 10.2. The number of days or hours for which a vessel may be present within the area during a management period shall be fixed by the Member State concerned.
- 10.3. Where a Member State authorises vessels flying its flag to be present within the area by hours, the Member State shall continue measuring the consumption of days as specified in point 9. Upon request by the Commission, the Member State shall demonstrate its precautionary measures taken to avoid an excessive consumption of days within the area due to a vessel terminating presences in the area before the end of a 24-hours period.

CHAPTER V U.K.

Exchanges of fishing effort allocations

11. Transfer of days between fishing vessels flying the flag of a Member State U.K.

- 11.1. A Member State may permit any fishing vessel flying its flag to transfer days present within the area for which it has been authorised to another vessel flying its flag within the area, provided that the product of the days received by a vessel multiplied by its engine power in kilowatts (kilowatt days) is equal to or less than the product of the days transferred by the donor vessel and the engine power in kilowatts of that vessel. The engine power in kilowatts of the vessels shall be that recorded for each vessel in the Union fishing fleet register.
- 11.2. The total number of days present within the area transferred in accordance with point 11.1., multiplied by the engine power in kilowatts of the donor vessel, shall not be higher than the donor vessel's average annual days track record in the area as verified by the fishing logbook in the years 2001, 2002, 2003, 2004 and 2005 multiplied by the engine power in kilowatts of that vessel.
- 11.3. The transfer of days as described in point 11.1. shall be permitted between vessels operating with any regulated gear and during the same management period.
- 11.4. On request from the Commission, Member States shall provide information on the transfers that have taken place. Formats of spreadsheet for the collection and transmission of information referred to in this point may be established by the

Commission, by means of implementing acts. Those implementing acts shall be adopted in accordance with the examination procedure referred to in Article 42(2).

12. Transfer of days between fishing vessels flying the flag of different Member States U.K.

Member States may permit transfer of days present within the area for the same management period and within the area between any fishing vessels flying their flags provided that points 4.2., 4.4., 5, 6 and 10 apply *mutatis mutandis*. Where Member States decide to authorise such a transfer, they shall notify the Commission before the transfer takes place, the details of the transfer, including the number of days to be transferred, the fishing effort and, where applicable, the fishing quotas relating thereto.

CHAPTER VI U.K.

Reporting obligations

13. **Fishing effort report** U.K.

Article 28 of Regulation (EC) No 1224/2009 shall apply to vessels falling under the scope of this Annex. The geographical area referred to in that Article shall be understood as the area specified in point 2 of this Annex.

14. **Collection of relevant data** U.K.

Member States, on the basis of information used for the management of fishing days present within the area as set out in this Annex, shall collect on a quarterly basis the information about total fishing effort deployed within the area for towed gears and static gears, effort deployed by vessels using different types of gear in the area, and the engine power of those vessels in kilowatt days.

15. **Communication of relevant data** U.K.

Upon request from the Commission, Member States shall make available to the Commission a spreadsheet with data specified in point 14 in the format specified in Tables II and III by sending it to the appropriate electronic mailbox address, which shall be communicated to the Member States by the Commission. Member States shall, upon the Commission's request, send to the Commission detailed information on effort allocated and consumed covering all or parts of the 2013 and 2014 management periods, using the data format specified in Tables IV and V.

TABLE II

Reporting format kW-day information by year

Member State	Gear	Year	Cumulative effort declaration
(1)	(2)	(3)	(4)

TABLE III

Data format kW-day information by year

Na	ame of field	Maximum number of characters/digits	Alignment ^a L(eft)/ R(ight)	Definition and comments			
a Information relevant for transmission of data by fixed-length formatting.							

(1)	Member State	3		Member State (Alpha-3 ISO code) in which the vessel is registered
(2)	Gear	2		One of the following gear types:
				BT =beam trawls ≥ 80 mm GN =gillnet < 220 mm TN =trammel net or entangling net < 220 mm
(3)	Year	4		Either 2006 or 2007 or 2008 or 2009 or 2010 or 2011 or 2012 or 2013 or 2014
(4)	Cumulative effort declaration	7	R	Cumulative amount of fishing effort expressed in kilowatt days deployed from 1 January until 31 December of the relevant year
a Info	ormation relevant for	transmission of data by fixed-len	gth formatting.	

TABLE IV

Reporting format for vessel-related information

Member Exten State marki		'k óń g	0		ified		Days eligible using notified gear(s)Days spent wi notified gear(s)			Transfer of days						
			per	io N o 1	No 2	No 3	•••	No 1	No 2	No 3	•••	No 1	No 2	No 3	•••	
(1)	(2)	(3)	(4)	(5)	(5)	(5)	(5)	(6)	(6)	(6)	(6)	(7)	(7)	(7)	(7)	(8)

TABLE V

Data format for vessel-related information

Name of field		Maximum number of characters/digits	Alignment ^a L(eft)/ R(ight)	Definition and comments		
(1)	Member State	3		Member State (Alpha-3 ISO code) in which vessel is registered		
a Inf	formation relevant fo	or transmission of data by fixed-len	gth formatting.			

(2)	CFR	12		Union fishing fleet register number (CFR) Unique identification number of a fishing vessel Member State (Alpha-3 ISO code) followed by an identifying series (9 characters). Where a series has fewer than 9 characters, additional zeros shall be inserted on the left hand side
(3)	External marking	14	L	Under Regulation (EEC) No 1381/87
(4)	Length of management period	2	L	Length of the management period measured in months
(5)	Gears notified	2	L	One of the following gear types: BT =beam trawls ≥ 80 mm GN =gillnet < 220 mm TN =trammel net or entangling net < 220 mm
(6)	Special condition applying to notified gear(s)	3	L	Number of days for which the vessel is eligible under Annex IIC for the choice of gears and length of management period notified
(7)	Days spent with notified gear(s)	3	L	Number of days the vessel actually spent present within the area and using a gear corresponding to gear notified during the notified management period

142 Council Regulation (EU) No 43/2014 of 20 January 2014 fixing for Document Generated: 2								
	Changes to legislation: There are outstanding changes not yet made to Council Regulation (EU) No 43/2014. Any changes that have already been made to the legislation appear in the content and are referenced with annotations. (See end of Document for details) View outstanding changes							
		· · · ·	· · · ·					
		1	1					
(8)	Transfers of days	4	L	For days transferred indicate '– number of days transferred'				

and for days received indicate '+ number of

				days transferred'				
a	a Information relevant for transmission of data by fixed-length formatting.							
U	Ј.К.							

ANNEX IID

Management areas for sandeel in ICES divisions IIa, IIIa and ICES subarea IV

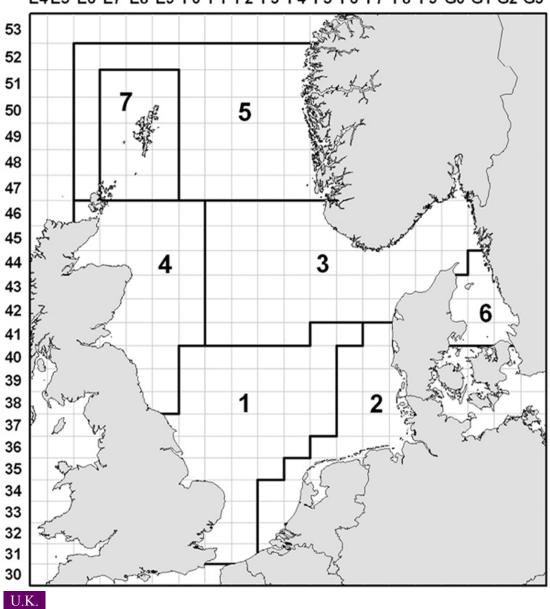
For the purposes of the management of the fishing opportunities of sandeel in ICES divisions IIa, IIIa and ICES subarea IV fixed in Annex IA, the management areas within which specific catch limits apply are defined as shown below and in the Appendix to this Annex:

Sandeel management area	ICES statistical rectangles
1	31-34 E9-F2; 35 E9- F3; 36 E9-F4; 37 E9- F5; 38-40 F0-F5; 41 F5-F6
2	31-34 F3-F4; 35 F4-F6; 36 F5-F8; 37-40 F6- F8; 41 F7-F8
3	41 F1-F4; 42-43 F1-F9; 44 F1-G0; 45-46 F1- G1; 47 G0
4	38-40 E7-E9; 41-46 E6-F0
5	47-51 E6 + F0-F5; 52 E6-F5
6	41-43 G0-G3; 44 G1
7	47-51 E7-E9

U.K.

Appendix 1 to Annex IID

SANDEEL MANAGEMENT AREAS



E4 E5 E6 E7 E8 E9 F0 F1 F2 F3 F4 F5 F6 F7 F8 F9 G0 G1 G2 G3

[^{F7}ANNEX III

Maximum number of fishing authorisations for Union vessels fishing in third-country waters

Area of fishing	Fishery	Number of fishing authorisations	Allocation of fishing authorisations amongst Member States	Maximum number of vessels present at any time
Norwegian waters and fishery zone around Jan Mayen	Herring, north of 62° 00' N	77	DK: 25 DE: 5 FR: 1 IE: 8 NL: 9 PL: 1 SV: 10 UK: 18	57
	Demersal species, north of 62° 00' N	80	DE: 16 IE: 1 ES: 20 FR: 18 PT: 9 UK: 14 Unallocated: 2	50
	Mackerel	Not relevant	Not relevant	70 ^a
	Industrial species, south of 62° 00' N	480	DK: 450 UK: 30	150
Faroese waters	All trawl fisheries with vessels of not more than 180 feet in the zone between 12 and 21 miles from the Faroese baselines	26	BE: 0 DE: 4 FR: 4 UK: 18	13
	Directed fisheries for cod and haddock with a minimum mesh of 135 mm, restricted to the area south of 62° 28' N and east of 6° 30' W	8 ^b	Not relevant	4

a Without prejudice to additional licences granted to Sweden by Norway in accordance with established practice.

b Following the Agreed Record of 1999, the figures for the directed fishing for cod and haddock are included in the figures for 'All trawl fisheries with vessels of not more than 180 feet in the zone between 12 and 21 miles from the Faroese baselines'.

c These figures refer to the maximum number of vessels present at any time.

d These figures are included in the figures for 'Trawl fisheries outside 21 miles from the Faroese baselines'.]

Trawl fisheries outside 21 miles from the Faroese baseline. In the periods from 1 March to 31 May and from 1 October to 31 December, these vessels may operate in the area between 61° 20' N and 62° 00' N and between 12 and 21 miles from the baselines	70	BE: 0 DE: 10 FR: 40 UK: 20	26
Trawl fisheries for blue ling with a minimum mesh of 100 mm in the area south of 61° 30' N and west of 9° 00' W and in the area between 7° 00' W and 9° 00' W south of 60° 30' N and in the area south-west of a line between 60° 30' N, 7° 00' W and 60° 00' N, 6° 00' W	70	DE: 8 ^e FR: 12 ^e UK: 0 ^e	20 ^d
Directed trawl fisheries for saithe with a minimum mesh size of 120 mm and with the possibility to use round- straps around the codend	70	Not relevant	22 ^b

a Without prejudice to additional licences granted to Sweden by Norway in accordance with established practice.

b Following the Agreed Record of 1999, the figures for the directed fishing for cod and haddock are included in the figures for 'All trawl fisheries with vessels of not more than 180 feet in the zone between 12 and 21 miles from the Faroese baselines'.

c These figures refer to the maximum number of vessels present at any time.

d These figures are included in the figures for 'Trawl fisheries outside 21 miles from the Faroese baselines'.]

	2	1	
Fisheries for blue whiting. The total number of fishing authorisations may be increased by four vessels to form pairs, should the Faroese authorities introduce special rules of access to an area called 'main fishing area of blue whiting'	34	DE: 3 DK: 19 FR: 2 NL: 5 UK: 5	20
Line fisheries	10	UK: 10	6
Mackerel	12	DK: 12	12
Herring, north of 61° N	21	DK: 7 DE: 1 IE: 2 FR: 0 NL: 3 SV: 3 UK: 5	21

a Without prejudice to additional licences granted to Sweden by Norway in accordance with established practice.

b Following the Agreed Record of 1999, the figures for the directed fishing for cod and haddock are included in the figures for 'All trawl fisheries with vessels of not more than 180 feet in the zone between 12 and 21 miles from the Faroese baselines'.

c These figures refer to the maximum number of vessels present at any time.

d These figures are included in the figures for 'Trawl fisheries outside 21 miles from the Faroese baselines'.]

U.K.

ANNEX IV

ICCAT CONVENTION AREA⁽³⁸⁾

1. Maximum number of Union bait boats and trolling boats authorised to fish actively for bluefin tuna between 8 kg/75 cm and 30 kg/115 cm in the Eastern Atlantic U.K.

Spain	60
France	8
Union	68

2. Maximum number of Union coastal artisanal fishing vessels authorised to fish actively for bluefin tuna between 8 kg/75 cm and 30 kg/115 cm in the Mediterranean U.K.

Spain	119
France	87
Italy	30
Cyprus	7
Malta	28
Union	316

3. Maximum number of Union vessels authorised to fish actively for bluefin tuna between 8 kg/75 cm and 30 kg/115 cm in the Adriatic Sea for farming purposes U.K.

Croatia	9
Italy	12
Union	21

4. Maximum number and total capacity in gross tonnage of fishing vessels of each Member State that may be authorised to fish for, retain on board, tranship, transport, or land bluefin tuna in the eastern Atlantic and Mediterranean U.K.

Table A

Number of fishing vessels ^a							
	Cyprus	Greece ^b	Croatia	Italy	France	Spain	Malta ^c
Purse Seiners	1	1	9	12	17	6	1
Longliners	4 ^d	0	0	30	8	31	22
Baitboat	0	0	0	0	8	60	0
Handline	0	0	12	0	29	2	0
Trawler	0	0	0	0	57	0	0
Other artisanal ^e	0	16	0	0	87	32	0
	pers in this Table complied with.		may be further i	ncreased, prov	vided that the inter	national obliga	tions of the

b One medium size purse seiner may be replaced by no more than 10 longline vessels.

c One medium size purse seiner may be replaced by no more than 10 longline vessels.

d Polyvalent vessels, using multi-gear equipment.

e Polyvalent vessels, using multi-gear equipment (longline, handline, trolling line).

Table B

Total capacity in gross tonnage							
	Cyprus	Croatia	Greece	Italy	France	Spain	Malta

Table B							
Purse	To be	To be	To be	To be	To be	To be	To be
Seiners	established	established	established	established	established	established	established
Longliners		To be established					
Baitboats	To be	To be	To be	To be	To be	To be	To be
	established	established	established	established	established	established	established
Handlines	To be	To be	To be	To be	To be	To be	To be
	established	established	established	established	established	established	established
Trawlers	To be	To be	To be	To be	To be	To be	To be
	established	established	established	established	established	established	established
Other	To be	To be	To be	To be	To be	To be	To be
artisanal	established	established	established	established	established	established	established

5. Maximum number of traps engaged in the eastern Atlantic and Mediterranean bluefin tuna fishery authorised by each Member State U.K.

	Number of traps
Spain	5
Italy	6
Portugal	1ª

a This number may be further increased, provided that the international obligations of the Union are complied with.

6. Maximum bluefin tuna farming capacity and fattening capacity for each Member State and maximum input of wild caught bluefin tuna that each Member State may allocate to its farms in the eastern Atlantic and Mediterranean U.K.

Maximum tuna farming capacity and fattening capacity				
	Number of farms	Capacity (in tonnes)		
Spain	14	11 852		
Italy	15	13 000		
Greece	2	2 100		
Cyprus	3	3 000		
Croatia	7	7 880		
Malta	8	12 300		

Table B	
Maximum input of wild caught bluefin tun	a (in tonnes)
Spain	5 855

Table B		
Italy	3 764	
Greece	785	
Cyprus	2 195	
Croatia	2 947	
Malta	8 768	

U.K.

ANNEX V

CCAMLR CONVENTION AREA

PART A U.K.

PROHIBITION OF DIRECTED FISHING IN CCAMLR CONVENTION AREA

Zone	Period of prohibition
Convention Area	From 1 January to 31 December 2014
FAO 48.1. Antarctic, in the Peninsula Area FAO 48.2. Antarctic, around the South Orkneys FAO 48.3. Antarctic, around South Georgia	From 1 January to 31 December 2014
FAO 48.1. Antarctic ^a FAO 48.2. Antarctic ^a	From 1 January to 31 December 2014
FAO 48.3.	From 1 January to 31 December 2014
FAO 48.5. Antarctic	From 1 December 2013 to 30 November 2014
FAO 88.3. Antarctic ^a FAO 58.5.1. Antarctic ^{ab} FAO 58.5.2. Antarctic east of 79° 20' E and outside the	From 1 January to 31 December 2014
	Convention AreaFAO 48.1. Antarctic, in the Peninsula AreaFAO 48.2. Antarctic, around the South Orkneys FAO 48.3. Antarctic, around South GeorgiaFAO 48.1. Antarctica FAO 48.2. AntarcticaFAO 48.2. AntarcticaFAO 48.3.FAO 48.3.FAO 48.5. AntarcticaFAO 58.5.1. Antarctica FAO 58.5.2. Antarctic east

b Excluding waters subject to national jurisdiction (EEZs).

	FAO 58.4.4. Antarctic ^{ab} FAO 58.6. Antarctic ^a FAO 58.7. Antarctic ^a	
Lepidonotothen squamifrons	FAO 58.4.4 ^{ab}	From 1 January to 31 December 2014
All species except Champsocephalus gunnari and Dissostichus eleginoides	FAO 58.5.2. Antarctic	From 1 December 2013 to 30 November 2014
Dissostichus mawsoni	FAO 48.4. Antarctic ^a within the area bounded by latitudes 55° 30' S and 57° 20' S and by longitudes 25° 30' W and 29° 30' W	From 1 January to 31 December 2014
a Except for scientific research purpor	Ses.	·

b Excluding waters subject to national jurisdiction (EEZs).

PART B U.K.

TACs AND BY-CATCH LIMITS FOR EXPLORATORY FISHERIES IN THE CCAMLR CONVENTION AREA IN 2013/14

Subarea/ Division	Region Season	Season	son SSRU	Dissostick spp.	<i>u</i> By-catch tonnes) ^a	catch limit	(in
				catch limit(in tonnes)	Skates and rays	Macrouri spp.	<i>ts</i> Other species
58.4.1.	Whole Division	1 December 2013 to 30 November 2014	SSRUs A, B and F: 0 SSRU C: 257 ^b SSRU D: 42 ^b SSRU E: 315 SSRU G: 68 ^b SSRU H: 42 ^b	Total 724	All Division: 50	All Division: 116	All Division: 20
58.4.2.	Whole Division	1 December 2013	SSRUs A, B, C and D: 0	Total 35	All Division: 50	All Division: 20	All Division: 20

a Rules for catch limits for by-catch species per SSRU, applicable within total by-catch limits per Subarea:

- skates and rays: 5 % of the catch limit for *Dissostichus* spp. or 50 tonnes, whichever is greater;

 Macrourus spp.: 16 % of the catch limit for Dissostichus spp. or 20 tonnes, whichever is greater, except in Statistical Division 58.4.3a and Statistical Subarea 88.1;

— other species combined: 20 tonnes per SSRU.

b Includes a catch limit of 42 tonnes to permit Spain to undertake a depletion experiment in 2013/2014.

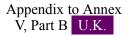
		to 30 November 2014	SSRU E: 35				
58.4.3a.	Whole Division	1 May to 31 August 2014		Total 32	All Division: 50	All Division: 20	All Division: 20
88.1.	Whole Subarea	1 December 2013 to 31 August 2014	SSRUs A, D, E, F and M: 0 SSRUs B, C and G: 397 SSRUs H, I and K: 2 247 SSRUs J and L: 357	Total 3 044	152 SSRUs A, D, E, F and M: 0 SSRUs B, C and G: 50 SSRUs H, I and K: 112 SSRUs J and L: 50	and M: 0 SSRUs B, C and G: 40	and M: 0 SSRUs B, C and G: 60
88.2.	South of 65° S	1 December 2013 to 31 August 2014	SSRUs A, B and I: 0 SSRUs C, D, E, F and G: 124 SSRU H: 266	Total 390		62 SSRUs A, B and I: 0 SSRUs C, D, E, F and G: 20 SSRU H: 42	B and I: 0 SSRUs

a Rules for catch limits for by-catch species per SSRU, applicable within total by-catch limits per Subarea:

skates and rays: 5 % of the catch limit for Dissostichus spp. or 50 tonnes, whichever is greater; —

Macrourus spp.: 16 % of the catch limit for Dissostichus spp. or 20 tonnes, whichever is greater, except in Statistical Division 58.4.3a and Statistical Subarea 88.1; other species combined: 20 tonnes per SSRU.

b Includes a catch limit of 42 tonnes to permit Spain to undertake a depletion experiment in 2013/2014.



LIST OF SMALL-SCALE RESEARCH UNITS (SSRUS)

Region	SSRU	Boundary line
48.6	A	From 50° S 20° W, due east to 1°30' E, due south to 60° S, due west to 20° W, due north to 50° S.
	В	From 60° S 20° W, due east to 10° W, due south to coast, westward along coast to 20° W, due north to 60° S.

	C	From 60° S 10° W, due east to 0° longitude, due south to coast, westward along coast to 10° W, due north to 60° S.
	D	From 60° S 0° longitude, due east to 10° E, due south to coast, westward along coast to 0° longitude, due north to 60° S.
	E	From 60° S 10° E, due east to 20° E, due south to coast, westward along coast to 10° E, due north to 60° S.
	F	From 60° S 20° E, due east to 30° E, due south to coast, westward along coast to 20° E, due north to 60° S.
	G	From 50° S 1° 30' E, due east to 30° E, due south to 60° S, due west to 1° 30' E, due north to 50° S.
58.4.1	A	From 55° S 86° E, due east to 150° E, due south to 60° S, due west to 86° E, due north to 55° S.
	В	From 60° S 86° E, due east to 90° E, due south to coast, westward along coast to 80° E, due north to 64° S, due east to 86° E, due north to 60° S.
	C	From 60° S 90° E, due east to 100° E, due south to coast, westward along coast to 90° E, due north to 60° S.
	D	From 60° S 100° E, due east to 110° E, due south to coast, westward along coast to 100° E, due north to 60° S.
	E	From 60° S 110° E, due east to 120° E, due south to coast, westward along coast to 110° E, due north to 60° S.
	F	From 60° S 120° E, due east to 130° E, due south to coast, westward along coast to 120° E, due north to 60° S.

	G	From 60° S 130° E, due east to 140° E, due south to coast, westward along coast to 130° E, due north to 60° S.
	Н	From 60° S 140° E, due east to 150° E, due south to coast, westward along coast to 140° E, due north to 60° S.
58.4.2	A	From 62° S 30° E, due east to 40° E, due south to coast, westward along coast to 30° E, due north to 62° S.
	В	From 62° S 40° E, due east to 50° E, due south to coast, westward along coast to 40° E, due north to 62° S.
	С	From 62° S 50° E, due east to 60° E, due south to coast, westward along coast to 50° E, due north to 62° S.
	D	From 62° S 60° E, due east to 70° E, due south to coast, westward along coast to 60° E, due north to 62° S.
	E	From 62° S 70° E, due east to 73° 10' E, due south to 64° S, due east to 80° E, due south to coast, westward along coast to 70° E, due north to 62° S.
58.4.3a	A	Whole division, from 56° S 60° E, due east to 73°10′ E, due south to 62° S, due west to 60° E, due north to 56° S.
58.4.3b	A	From 56° S 73° 10′ E, due east to 79° E, south to 59° S, due west to 73°10′ E, due north to 56° S.
	В	From 60° S 73° 10′ E, due east to 86° E, south to 64° S, due west to 73°10′ E, due north to 60° S.
	С	From 59° S 73° 10′ E, due east to 79° E, south to 60° S, due west to 73°10′ E, due north to 59° S.

	D	From 59° S 79° E, due east to 86° E, south to 60° S, due west to 79° E, due north to 59° S.
	E	From 56° S 79° E, due east to 80° E, due north to 55° S, due east to 86° E, south to 59° S, due west to 79° E, due north to 56°S.
58.4.4	A	From 51° S 40° E, due east to 42° E, due south to 54° S, due west to 40° E, due north to 51° S.
	В	From 51° S 42° E, due east to 46° E, due south to 54° S, due west to 42° E, due north to 51° S.
	С	From 51° S 46° E, due east to 50° E, due south to 54° S, due west to 46° E, due north to 51° S.
	D	Whole division excluding SSRUs A, B, C, and with outer boundary from 50° S 30° E, due east to 60° E, due south to 62° S, due west to 30° E, due north to 50° S.
58.6	A	From 45° S 40° E, due east to 44° E, due south to 48° S, due west to 40° E, due north to 45° S.
	В	From 45° S 44° E, due east to 48° E, due south to 48° S, due west to 44° E, due north to 45° S.
	С	From 45° S 48° E, due east to 51° E, due south to 48° S, due west to 48° E, due north to 45° S.
	D	From 45° S 51° E, due east to 54° E, due south to 48° S, due west to 51° E, due north to 45° S.
58.7	A	From 45° S 37° E, due east to 40° E, due south to 48° S, due west to 37° E, due north to 45° S.

88.1	A	From 60° S 150° E, due east to 170° E, due south to 65° S, due west to 150° E, due north to 60° S.
	В	From 60° S 170° E, due east to 179° E, due south to 66°40' S, due west to 170° E, due north to 60° S.
	C	From 60° S 179° E, due east to 170° W, due south to 70° S, due west to 178° W, due north to 66°40' S, due west to 179° E, due north to 60° S.
	D	From 65° S 150° E, due east to 160° E, due south to coast, westward along coast to 150° E, due north to 65° S.
	E	From 65° S 160° E, due east to 170° E, due south to 68° 30' S, due west to 160° E, due north to 65° S.
	F	From 68° 30' S 160° E, due east to 170° E, due south to coast, westward along coast to 160° E, due north to 68° 30' S.
	G	From 66° 40' S 170° E, due east to 178° W, due south to 70° S, due west to 178° 50' E, due south to 70° 50' S, due west to 170° E, due north to 66°40' S.
	Н	From 70° 50' S 170° E, due east to 178° 50' E, due south to 73° S, due west to coast, northward along coast to 170° E, due north to 70° 50' S.
	Ι	From 70° S 178° 50' E, due east to 170° W, due south to 73° S, due west to 178° 50' E, due north to 70° S.
	J	From 73° S at coast near 170° E, due east to 178° 50' E, due south to 80° S, due west to 170° E, northward along coast to 73° S.

	K	From 73° S 178° 50' E, due east to 170° W, due south to 76° S, due west to 178° 50' E, due north to 73° S.
	L	From 76° S 178° 50' E, due east to 170° W, due south to 80° S, due west to 178° 50' E, due north to 76° S.
	М	From 73° S at coast near 169° 30' E, due east to 170° E, due south to 80° S, due west to coast, northward along coast to 73° S.
88.2	А	From 60° S 170° W, due east to 160° W, due south to coast, westward along coast to 170° W, due north to 60° S.
	В	From 60° S 160° W, due east to 150° W, due south to coast, westward along coast to 160° W, due north to 60° S.
	С	From 70° 50' S 150° W, due east to 140° W, due south to coast, westward along coast to 150° W, due north to 70° 50' S.
	D	From 70° 50' S 140° W, due east to 130° W, due south to coast, westward along coast to 140° W, due north to 70° 50' S.
	E	From 70° 50' S 130° W, due east to 120° W, due south to coast, westward along coast to 130° W, due north to 70° 50' S.
	F	From 70° 50' S 120° W, due east to 110° W, due south to coast, westward along coast to 120° W, due north to 70° 50' S.
	G	From 70°50' S 110° W, due east to 105° W, due south to coast, westward along coast to 110° W, due north to 70° 50' S.

	Н	From 65° S 150° W, due east to 105° W, due south to 70° 50' S, due west to 150° W, due north to 65° S.
	I	From 60° S 150° W, due east to 105° W, due south to 65° S, due west to 150°W, due north to 60° S.
88.3	A	From 60° S 105° W, due east to 95° W, due south to coast, westward along coast to 105° W, due north to 60° S.
	В	From 60° S 95° W, due east to 85° W, due south to coast, westward along coast to 95° W, due north to 60° S.
	С	From 60° S 85° W, due east to 75° W, due south to coast, westward along coast to 85° W, due north to 60° S.
	D	From 60° S 75° W, due east to 70° W, due south to coast, westward along coast to 75° W, due north to 60° S.

PART C ANNEX 21-03/ANOTIFICATION OF INTENT TO PARTICIPATE IN A FISHERY FOR EUPHAUSIA SUPERBAGeneral information

Member: _

Fishing season: _

Name of vessel: _

Expected level of catch (tonne): ______ Intended fishing subareas and divisions

This conservation measure applies to notifications of intentions to fish for krill in Subareas 48.1, 48.2, 48.3 and 48.4 and Divisions 58.4.1 and 58.4.2. Intentions to fish for krill in other subareas and divisions must be notified under Conservation Measure 21-02.

Subarea/Division	Tick the appropriate boxes
48.1	#
48.2	#
48.3	#
48.4	#
58.4.1	#

58.4.2	#
Fishing technique:	Tick the appropriate boxes
r isning teeninque.	
	# Conventional trawl
	# Continuous fishing system
	# Pumping to clear codend
	# Other method: Please specify

Product types and methods for direct estimation of green weight of krill caught

Product type	Method for direct estimation of green weight of krill caught, where relevant (refer to Annex 21-03/B) ^a
Whole frozen	
Boiled	
Meal	
Oil	
Other product, please specify	
a If the method is not listed in Annex 21-03/B, then p	lease describe in detail.

Net configuration

Net	Net 1	Net 2	Other net(s)
measurem	ents		
Net opening (mouth)			
Maximum vertical opening (m)			
Maximum horizontal opening (m)			
Net circumferen	nce		
a Expected	in operational conditions.		
b Size of ou	ter mesh, and inner mesh where	a liner is used.	
c Inside me	asurement of stretched mesh bas	ed on the procedure in Conservation	on Measure 22-01.

at mouth ^a (m)						
Mouth area (m ²)						
Panel average mesh size ^c (mm)	Outer ^b	Inner ^b	Outer ^b	Inner ^b	Outer ^b	Inner ^b
1st panel						
2nd panel						
3rd panel						
Final panel (Codend)						
a Expected	in operational c	onditions.				

b Size of outer mesh, and inner mesh where a liner is used.

c Inside measurement of stretched mesh based on the procedure in Conservation Measure 22-01.

Net diagram(s): _

For each net used, or any change in net configuration, refer to the relevant net diagram in the CCAMLR fishing gear library if available (www.ccamlr.org/node/74407), or submit a detailed diagram and description to the forthcoming meeting of WG-EMM. Net diagrams must include:

- 1. Length and width of each trawl panel (in sufficient detail to allow calculation of the angle of each panel with respect to water flow.)
- 2. Mesh size (inside measurement of stretched mesh based on the procedure in Conservation Measure 22-01), shape (e.g. diamond shape) and material (e.g. polypropylene).
- 3. *Mesh construction (e.g. knotted, fused).*
- 4. Details of streamers used inside the trawl (design, location on panels, indicate 'nil' if streamers are not in use); streamers prevent krill fouling the mesh or escaping.

Marine mammal exclusion device

Device diagram(s): _

For each type of device used, or any change in device configuration, refer to the relevant diagram in the CCAMLR fishing gear library if available (www.ccamlr.org/ node/74407), or submit a detailed diagram and description to the forthcoming meeting of WG-EMM.

Collection of acoustic data

Provide information on the echosounders and sonars used by the vessel.

Type (e.g. echosounder, sonar)		
Manufacturer		
Model		
Transducer frequencies (kHz)		

Collection of acoustic data (detailed description): _

Outline steps which will be taken to collect acoustic data to provide information on the distribution and abundance of Euphausia superba and other pelagic species such as myctophilds and salps (SC-CAMLR-XXX, paragraph 2.10).

ANNEX GUIDELINES FOR ESTIMATING THE GREEN WEIGHT OF KRILL 21-03/B CAUGHT U.K.

Method	Equation	Parameter			
	(kg)	Description	Туре	Estimation method	Unit
Holding tank volume	<i>W*L*H*ρ</i> *1 000	W ≓tank width	Constant	Measure at the start of fishing	m
		L ≓tank length	Constant	Measure at the start of fishing	m
		ρ =density of the sample	Variable	Volume- to-mass conversion	kg/ litre
		H =depth of krill in tank	Haul-specific	Direct observation	m
Flow meter <i>V</i> * <i>F</i> krill* ρ	V =volume of krill and water combined	Haul ^a -specific	Direct observation	litre	
	Fk =ill action of krill in the sample	Haul ^a -specific	Flow meter volume correction		
		ρ =density of krill in the sample	Variable	Volume- to-mass conversion	kg/ litre

b Individual haul when using a conventional trawl, or a two-hour period when using the continuous fishing system.

Flow scale	M*(1–F)	M⊐mass of krill and water combined	Haul ^b -specific	Direct observation	kg
		F =fraction of water in the sample	Variable	Flow scale mass correction	
		Mtrayass of empty tray	Constant	Direct observation prior to fishing	kg
Plate tray	(M–Mtray)*N	M=mean mass of krill and tray combined	Variable	Direct observation, prior to freezing with water drained	kg
		N =number of trays	Haul-specific	Direct observation	
Meal conversion	Mmeal*MCF	M mea ks of meal produced	Haul-specific	Direct observation	kg
		Melfreal conversion factor	Variable	Meal to whole krill conversion	
Codend volume	<i>W</i> * <i>H</i> * <i>L</i> *ρ*π/4 000	*₩=codend width	Constant	Measure at the start of fishing	m
		H =codend height	Constant	Measure at the start of fishing	m
		ρ =density of the sample	Variable	Volume- to-mass conversion	kg/ litre
		L =codend length	Haul-specific	Direct observation	m
Other	Please specify				

a Individual haul when using a conventional trawl, or integrated over a six-hour period when using the continuous fishing system.

b Individual haul when using a conventional trawl, or a two-hour period when using the continuous fishing system.

Observation steps and frequency Holding tank volume

At the start of fishing	Measure the width and length of the holding tank (if the tank is not rectangular in shape, then additional measurements may be required; precision ± 0.05 m)				
Every month ⁽³⁹⁾	Estimate the volume-to-mass conversion derived from the drained mass of krill in a known volume (e.g. 10 litres) taken from the holding tank				
Every haul	Measure the depth of krill in the tank (if krill are held in the tank between hauls, then measure the difference in depth; precision $\pm 0,1$ m)				
Flow meter	Estimate the green weight of krill caught (using equation)				
Prior to fishing	Ensure that the flow meter is measuring whole krill (i.e. prior to processing)				
Every month ⁽³⁹⁾	Estimate the volume-to-mass conversion (ρ) derived from the drained mass of krill in a known volume (e.g. 10 litres) taken from the flow meter				
Every haul ⁽⁴⁰⁾	Obtain a sample from the flow meter and:				
	measure the volume (e.g. 10 litres) of krill and water combined estimate the flow meter volume correction derived from the drained volume of krill				
_, ,	Estimate the green weight of krill caught (using equation)				
Flow scale					
Prior to fishing	Ensure that the flow scale is measuring whole krill (i.e. prior to processing)				
Every haul ⁽⁴⁰⁾	Obtain a sample from the flow scale and:				
	measure the mass of krill and water combined				
	estimate the flow scale mass correction derived from the drained mass of krill				
Plate tray	Estimate the green weight of krill caught (using equation)				
Prior to fishing	Measure the mass of the tray (if trays vary in design, then measure the				
Thor to fishing	mass of each type; precision ± 0.1 kg)				
Every haul	Measure the mass of krill and tray combined (precision ± 0.1 kg)				
	Count the number of trays used (if trays vary in design, then count the number of trays of each type)				
Meal conversion	Estimate the green weight of krill caught (using equation)				
	Estimate the most to schole built commission by proceeding 1,000 to 5				
Every month ⁽³⁹⁾	Estimate the meal to whole krill conversion by processing 1 000 to 5 000 kg (drained mass) of whole krill				
Every haul	Measure the mass of meal produced				
Codend volume	Estimate the green weight of krill caught (using equation)				
At the start of fishing	Measure the width and height of the codend (precision $\pm 0,1$ m)				
Every month ⁽³⁹⁾	Estimate the volume-to-mass conversion derived from the drained mass of krill in a known volume (e.g. 10 litres) taken from the codend				
Every haul	Measure the length of codend containing krill (precision $\pm 0,1$ m)				
U.K.	Estimate the green weight of krill caught (using equation)				

ANNEX VI

IOTC CONVENTION AREA

1. Maximum number of Union vessels authorised to fish for tropical tunas in the IOTC Convention Area U.K.

Member State	Maximum number of vessels	Capacity (gross tonnage)
Spain	22	61 364
France	22	33 604
Portugal	5	1 627
Union	49	96 595

2. Maximum number of Union vessels authorised to fish for swordfish and albacore in the IOTC Convention Area U.K.

Member State	Maximum number of vessels	Capacity (gross tonnage)
Spain	27	11 590
France	41	5 382
Portugal	15	6 925
United Kingdom	4	1 400
Union	87	25 297

- 3. The vessels referred to in point 1 shall also be authorised to fish for swordfish and albacore in the IOTC Convention Area.
- 4. The vessels referred to in point 2 shall also be authorised to fish for tropical tunas in the IOTC Convention Area.U.K.

ANNEX VII

WCPFC CONVENTION AREA

Maximum number of Union vessels authorised to fish for swordfish in areas south of 20° S of the WCPFC Convention Area

Spain	14
Union	14

U.K.

[^{F11}ANNEX VIII

Flag State	Fishery	Number of fishing authorisations	Maximum number of vessels present at any time
Norway	Herring, north of 62° 00' N	20	20
Faroe Islands	Mackerel, VIa (north of 56° 30' N), IIa, IVa (north of 59° N) Horse mackerel, IV, VIa (north of 56° 30' N), VIIe, VIIf, VIIh	14	14
	Herring, north of 62° 00' N	21	21
	Herring, IIIa	4	4
	Industrial fishing for Norway pout, IV, VIa (north of 56° 30' N) (including unavoidable by- catches of blue whiting)	15	15
	Ling and tusk	20	10
	Blue whiting, II, VIa (north of 56° 30' N), VIb, VII (west of 12° 00' W)	20	20
	Blue ling	16	16
Venezuela ^a	Snappers (French Guiana waters)	45	45

QUANTITATIVE LIMITATIONS OF FISHING AUTHORISATIONS FOR THIRD-COUNTRY VESSELS FISHING IN UNION WATERS

a To issue those fishing authorisations, proof must be produced that a valid contract exists between the ship owner applying for the fishing authorisation and a processing undertaking situated in the Department of French Guiana, and that it includes an obligation to land at least 75 % of all snapper catches from the vessel concerned in that department so that they may be processed in that undertaking's plant. Such a contract must be endorsed by the French authorities, which shall ensure that it is consistent both with the actual capacity of the contracting processing undertaking and with the objectives for the development of the Guianese economy. A copy of the duly endorsed contract shall be appended to the application for fishing authorisation. Where such an endorsement is refused, the French authorities shall give notification of that refusal and state their reasons for it to the party concerned and to the Commission.]

- (1) Regulation (EU) No 1380/2013 of the European Parliament and of the Council of 11 December 2013 on the Common Fisheries Policy, amending Council Regulations (EC) No 1954/2003 and (EC) No 1224/2009 and repealing Council Regulations (EC) No 2371/2002 and (EC) No 639/2004 and Council Decision 2004/585/EC (OJ L 354, 28.12.2013, p. 22).
- (2) Council Regulation (EC) No 2166/2005 of 20 December 2005 establishing measures for the recovery of the Southern hake and Norway lobster stocks in the Cantabrian Sea and Western Iberian peninsula and amending Regulation (EC) No 850/98 for the conservation of fishery resources through technical measures for the protection of juveniles of marine organisms (OJ L 345, 28.12.2005, p. 5).
- (3) Council Regulation (EC) No 509/2007 of 7 May 2007 establishing a multi-annual plan for the sustainable exploitation of the stock of sole in the Western Channel (OJ L 122, 11.5.2007, p. 7).
- (4) Council Regulation (EC) No 676/2007 of 11 June 2007 establishing a multiannual plan for fisheries exploiting stocks of plaice and sole in the North Sea (OJ L 157, 19.6.2007, p. 1).
- (5) Council Regulation (EC) No 1300/2008 of 18 December 2008 establishing a multi-annual plan for the stock of herring distributed to the west of Scotland and the fisheries exploiting that stock (OJ L 344, 20.12.2008, p. 6).
- (6) Council Regulation (EC) No 1342/2008 of 18 December 2008 establishing a long-term plan for cod stocks and the fisheries exploiting those stocks and repealing Regulation (EC) No 423/2004 (OJ L 348, 24.12.2008, p. 20).
- (7) Council Regulation (EC) No 302/2009 of 6 April 2009 concerning a multiannual recovery plan for bluefin tuna in the eastern Atlantic and Mediterranean, amending Regulation (EC) No 43/2009 and repealing Regulation (EC) No 1559/2007 (OJ L 96, 15.4.2009, p. 1).
- (8) Council Regulation (EC) No 811/2004 of 21 April 2004 establishing measures for the recovery of the northern hake stock (OJ L 150, 30.4.2004, p. 1).
- (9) Council Regulation (EC) No 388/2006 of 23 February 2006 establishing a multiannual plan for the sustainable exploitation of the stock of sole in the Bay of Biscay (OJ L 65, 7.3.2006, p. 1).
- (10) Council Regulation (EC) No 847/96 of 6 May 1996 introducing additional conditions for year-toyear management of TACs and quotas (OJ L 115, 9.5.1996, p. 3).
- (11) Council Regulation (EC) No 754/2009 of 27 July 2009 excluding certain groups of vessels from the fishing effort regime laid down in Chapter III of Regulation (EC) No 1342/2008 (OJ L 214, 19.8.2009, p. 16).
- (12) Council Regulation (EC) No 1224/2009 of 20 November 2009 establishing a Community control system for ensuring compliance with the rules of the common fisheries policy, amending Regulations (EC) No 847/96, (EC) No 2371/2002, (EC) No 811/2004, (EC) No 768/2005, (EC) No 2115/2005, (EC) No 2166/2005, (EC) No 388/2006, (EC) No 509/2007, (EC) No 676/2007, (EC) No 1098/2007, (EC) No 1300/2008, (EC) No 1342/2008 and repealing Regulations (EEC) No 2847/93, (EC) No 1627/94 and (EC) No 1966/2006 (OJ L 343, 22.12.2009, p. 1).
- (13) Directive 95/46/EC of the European Parliament and of the Council of 24 October 1995 on the protection of individuals with regard to the processing of personal data and on the free movement of such data (OJ L 281, 23.11.1995, p. 31).
- (14) Agreement on fisheries between the European Economic Community and the Kingdom of Norway (OJ L 226, 29.8.1980, p. 48)
- (15) Agreement on fisheries between the European Economic Community, of the one part, and the Government of Denmark and the Home Government of the Faeroe Islands, of the other part (OJ L 226, 29.8.1980, p. 12).
- (16) Agreement on fisheries and the marine environment between the European Economic Community and the Republic of Iceland (OJ L 161, 2.7.1993, p. 2).
- (17) Fisheries Partnership Agreement between the European Community on the one hand, and the Government of Denmark and the Home Rule Government of Greenland, on the other hand (OJ L 172, 30.6.2007, p. 4) and Protocol setting out the fishing opportunities and financial contribution provided for in that Agreement (OJ L 293, 23.10.2012, p. 5).
- (**18**) OJ L 6, 10.1.2012, p. 9.

- (19) Regulation (EU) No 182/2011 of the European Parliament and of the Council of 16 February 2011 laying down the rules and general principles concerning mechanisms for control by Member States of the Commission's exercise of implementing powers (OJ L 55, 28.2.2011, p. 13).
- (20) Commission Regulation (EC) No 517/2008 of 10 June 2008 laying down detailed rules for the implementation of Council Regulation (EC) No 850/98 as regards the determination of the mesh size and assessing the thickness of twine of fishing nets (OJ L 151, 11.6.2008, p. 5).
- (21) Regulation (EC) No 218/2009 of the European Parliament and of the Council of 11 March 2009 on the submission of nominal catch statistics by Member States fishing in the north-east Atlantic (OJ L 87, 31.3.2009, p. 70).
- (22) Regulation (EC) No 216/2009 of the European Parliament and of the Council of 11 March 2009 on the submission of nominal catch statistics by Member States fishing in certain areas other than those of the North Atlantic (OJ L 87, 31.3.2009, p. 1).
- (23) Regulation (EC) No 217/2009 of the European Parliament and of the Council of 11 March 2009 on the submission of catch and activity statistics by Member States fishing in the north-west Atlantic (OJ L 87, 31.3.2009, p. 42).
- (24) Concluded by Council Decision 2002/738/EC (OJ L 234, 31.8.2002, p. 39).
- (25) The Union acceded by Council Decision 86/238/EEC (OJ L 162, 18.6.1986, p. 33).
- (26) Council Regulation (EC) No 601/2004 of 22 March 2004 laying down certain control measures applicable to fishing activities in the area covered by the Convention on the conservation of Antarctic marine living resources and repealing Regulations (EEC) No 3943/90, (EC) No 66/98 and (EC) No 1721/1999 (OJ L 97, 1.4.2004, p. 16).
- (27) Concluded by Council Decision 2006/539/EC (OJ L 224, 16.8.2006, p. 22).
- (28) The Union acceded by Council Decision 95/399/EC (OJ L 236, 5.10.1995, p. 24).
- (29) Concluded by Council Decision 2008/780/EC (OJ L 268, 9.10.2008, p. 27).
- (**30**) The Union acceded by Council Decision 2005/75/EC (OJ L 32, 4.2.2005, p. 1).
- (31) Council Regulation (EC) No 1006/2008 of 29 September 2009 concerning authorisations for fishing activities of Community fishing vessels outside Community waters and the access of third-country vessels to Community waters, amending Regulations (EEC) No 2847/93 and (EC) No 1627/94 and repealing Regulation (EC) No 3317/94 (OJ L 286, 29.10.2008, p. 33).
- (32) Council Regulation (EC) No 2347/2002 of 16 December 2002 establishing specific access requirements and associated conditions applicable to fishing for deep-sea stocks (OJ L 351, 28.12.2002, p. 6).
- (33) Council Regulation (EC) No 850/98 of 30 March 1998 for the conservation of fishery resources through technical measures for the protection of juveniles of marine organisms (OJ L 125, 27.4.1998, p. 1).
- (34) Council Regulation (EC) No 1954/2003 of 4 November 2003 on the management of the fishing effort relating to certain Community fishing areas and resources (OJ L 289, 7.11.2003, p. 1).
- (35) Council Regulation (EC) No 1198/2006 of 27 July 2006 on the European Fisheries Fund (OJ L 223, 15.8.2006, p. 1).
- (36) Council Regulation (EC) No 744/2008 of 24 July 2008 instituting a temporary specific action aiming to promote the restructuring of the European Community fishing fleets affected by the economic crisis (OJ L 202, 31.7.2008, p. 1).
- (37) Council Regulation (EC) No 199/2008 of 25 February 2008 concerning the establishment of a Community framework for the collection, management and use of data in the fisheries sector and support for scientific advice regarding the Common Fisheries Policy (OJ L 60, 5.3.2008, p. 1).
- (38) The numbers shown in sections 1, 2 and 3 may decrease in order to comply with international obligations of the Union.
- (39) Measured at least monthly (more frequently if feasible); a new monthly period will commence when the vessel moves to a new subarea or division.
- (40) Individual haul when using a conventional trawl, or integrated over a six-hour period when using the continuous fishing system.

Changes to legislation:

There are outstanding changes not yet made to Council Regulation (EU) No 43/2014. Any changes that have already been made to the legislation appear in the content and are referenced with annotations.

View outstanding changes

_

Changes and effects yet to be applied to :

Regulation revoked by 2023 c. 28 Sch. 1 Pt. 2