Document Generated: 2024-01-19

**Status:** This is the original version (as it was originally made). This item of legislation is currently only available in its original format.

SCHEDULE 1

Article 2

Article 2(2)

Boundary of the Port of Shoreham Longitude 00°12.00'W 50°48.522'N 00°12.000'W **Tubberville and Penny's Wharf** Outer Lay-by & Pump House Kingston Railway Terminal Cemex Hall's Aggregates 3 Harbour Office 6 Fishergate 5 Brighton Longitude 00°16.00'W 50°48.642'N 00°16.000'W

PART 1

Document Generated: 2024-01-19

**Status:** This is the original version (as it was originally made). This item of legislation is currently only available in its original format.

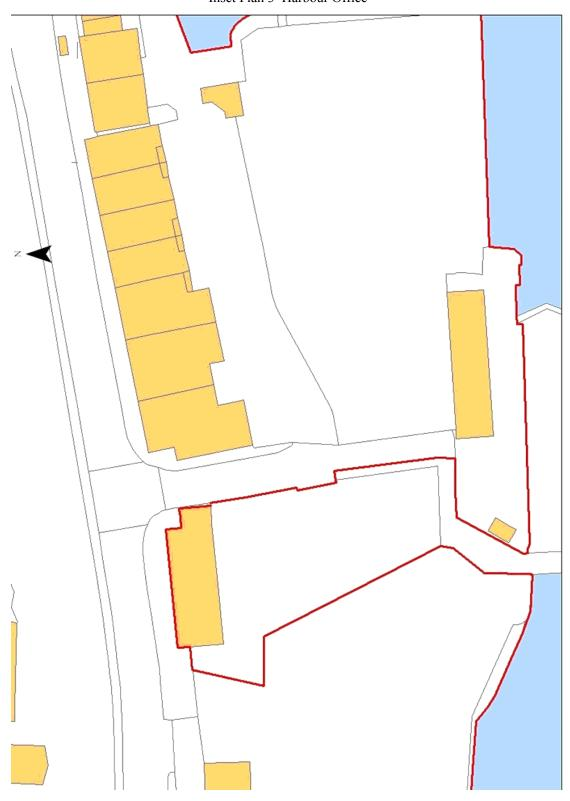
Article 2(4)

Inset Plan 1-Kingston Railway Terminal

PART 2



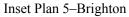
Inset Plan 2-Tubberville and Penny's Wharf



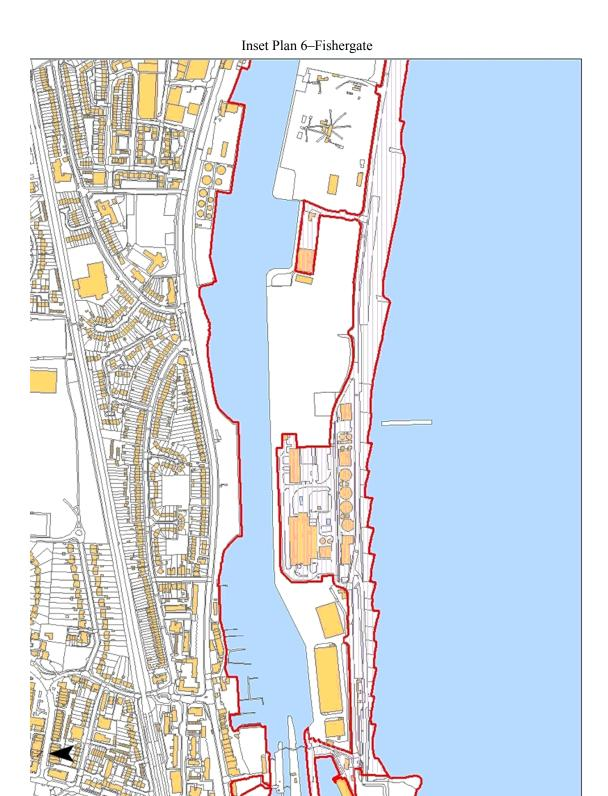
Inset Plan 3-Harbour Office



Inset Plan 4–Cemex Hall's Aggregates









Inset Plan 7–Outer Lay-by & Pump House