Council Regulation (EC) No 850/98 of 30 March 1998 for the conservation of fishery resources through technical measures for the protection of juveniles of marine organisms (repealed)

# COUNCIL REGULATION (EC) No 850/98

# of 30 March 1998

for the conservation of fishery resources through technical measures for the protection of juveniles of marine organisms (repealed)

THE COUNCIL OF THE EUROPEAN UNION,

Having regard to the Treaty establishing the European Community, and in particular Article 43 thereof,

Having regard to the proposal from the Commission<sup>(1)</sup>,

Having regard to the opinion from the European Parliament<sup>(2)</sup>,

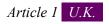
Having regard to the opinion from the Economic and Social Committee<sup>(3)</sup>,

- (1) Whereas Regulation (EC) No 894/97<sup>(4)</sup> constitutes the consolidated version of Regulation (EEC) No 3094/86 laying down certain technical measures for the conservation of fishery resources, which Regulation has been frequently and substantially amended;
- (2) Whereas experience in the application of Regulation (EEC) No 3094/86 has brought to light certain deficiencies which result in problems of application and enforcement and which should be rectified, notably by reducing the number of different specifications concerning mesh-sizes, by deleting the concept of protected species and by restricting the number of different mesh-sizes that may be kept on board; whereas it is therefore appropriate to replace Regulation (EC) No 894/97 by a new text with the exception of Articles 11, 18, 19 and 20 thereof;
- (3) Whereas it is necessary to define certain principles and procedures for establishing technical conservation measures at Community level, so that each Member State can manage fishing activities in the maritime waters under its jurisdiction or sovereignty;
- (4) Whereas a balance needs to be established between adapting technical conservation measures to the diversity of the fisheries and the need for homogeneous rules which are easy to apply;
- (5) Whereas Article 130r(2) of the Treaty establishes the principle that all Community measures must integrate environmental protection requirements notably in the light of the precautionary principle;
- (6) Whereas the practice of returning marine organisms to the sea should be reduced as much as possible;

- (7) Whereas protection of nursery areas should be provided for, taking into account the specific biological conditions in the various zones concerned;
- (8) Whereas in Directive 92/43/EEC<sup>(5)</sup>, the Council laid down measures for conservation of natural habitats and of wildlife and fauna; whereas the list of marine organisms that fall within the scope of this Regulation contains names of species protected by the requirements of that Directive;
- (9) Whereas the European Parliament on 25 October 1996 adopted its resolution on the communication from the Commission on the implementation of technical measures in the common fisheries policy;
- (10) Whereas to ensure the protection of marine biological resources and the balanced exploitation of fishery resources in the interests of both fishermen and consumers, technical conservation measures should be laid down, specifying *inter alia* the mesh sizes and combinations thereof appropriate for the capture of certain species and other characteristics of fishing gear, and the minimum sizes of marine organisms, as well as limitations of fishing within certain areas and time-periods and with certain gears and equipment;
- (11) Whereas, in the light of scientific advice, provisions should be laid down for increases in mesh sizes of towed gears when fishing for certain species of marine organisms, and provisions should be laid down for the mandatory use of square-meshed netting, as this can play a significant role in reducing the capture of juveniles of marine organisms;
- (12) Whereas, to avoid the possibility of using ever smaller mesh sizes for fixed gears, which is resulting in increasing mortality rates for juveniles of the target species of the fisheries concerned, mesh sizes for fixed gears need to be established;
- (13) Whereas the species composition of catches and the associated fishing practices differ between geographical areas; whereas these differences justify the application of different measures in those areas;
- (14) Whereas the catching of certain species to be transformed into fish-meal or fish-oil may be carried out with small mesh sizes, provided that such catching operations do not have a negative influence on other species;
- (15) Whereas minimum sizes need to be applied with respect to species that constitute a major proportion of the landings by Community fleets and to those species which survive being returned to the sea;
- (16) Whereas the minimum size of a species should be in accordance with selectivity of the mesh size applicable to that species;
- (17) Whereas the manner in which the size of marine organisms is to be measured should be defined;
- (18) Whereas, in order to protect juvenile herring, specific provisions regarding the catching and retaining on board of sprat should be adopted;

- (19) Whereas, to take into account traditional fishing practice in certain areas, specific provisions regarding the catching and retaining on board of anchovy and tuna should be adopted;
- (20) Whereas, in order to ensure control of fishing activities in certain areas by vessels complying with specific conditions, access to such areas shall be subject to special fishing permits as referred to in Council Regulation (EC) No 1627/94 of 27 June 1994 laying down general provisions concerning special fishing rights<sup>(6)</sup>;
- (21) Whereas the use of purse seines on schools of fish found in association with marine mammals may result in the catching and killing of such mammals; whereas however, when properly conducted, the use of purse seines is an effective method of fishing solely for the desired target species; whereas the encirclement of marine mammals with purse seines must therefore be prohibited;
- (22) Whereas, in order not to hinder scientific research, artificial restocking or transplantation, this Regulation should not apply to operations which may be necessitated by the conduct of such activities;
- (23) Whereas certain measures, necessary in the context of conservation, are contained in Council Regulation (EEC) No 2930/86 of 22 September 1986 defining characteristics for fishing vessels<sup>(7)</sup> and Council Regulation (EEC) No 2847/93 of 12 October 1993 establishing a control system applicable to the common fisheries policy<sup>(8)</sup>, and therefore need not be reiterated;
- (24) Whereas, where conservation is seriously threatened, the Commission and Member States should be authorised to take appropriate provisional measures;
- (25) Whereas additional national measures of a strictly local character may be maintained or adopted, subject to examination by the Commission of their compatibility with Community law and conformity with the common fisheries policy;
- (26) Whereas, where detailed rules on the implementation of this Regulation may be necessary, such rules should be adopted in accordance with the procedure laid down in Article 18 of Regulation (EEC) No 3760/92<sup>(9)</sup>,

HAS ADOPTED THIS REGULATION:



This Regulation, laying down technical conservation measures, shall apply to the taking and landing of fishery resources occurring in the maritime waters under the sovereignty or jurisdiction of the Member States and situated in one of the regions specified in Article 2, except as otherwise provided in Articles 26 and 33.



# DEFINITIONS

Article 2 U.K.

1 For the purposes of this Regulation, the following definitions of maritime waters shall apply:

# Region 1

All waters which lie to the north and west of a line running from a point at latitude 48° N, longitude 18° W, thence due north to latitude 60° N, thence due east to latitude 5° W, thence due north to latitude 60° 30′ N, thence due east to longitude 4° W, thence due north to latitude 64° N, thence due east to the coast of Norway.

# Region 2

b All waters situated north of latitude 48° N, but excluding the waters in Region 1 and ICES divisions IIIb, IIIc, and IIId.

# Region 3

c All waters corresponding to ICES sub-areas VIII and IX.

# Region 4

d All waters corresponding to ICES sub-area X.

# Region 5

e All waters in that part of the east central Atlantic comprising divisions 34.1.1, 34.1.2 and 34.1.3 and sub-area 34.2.0 of fishing zone 34 of the CECAF region.

#### Region 6

f All waters off the coasts of the French department of Guyana that come under the sovereignty or jurisdiction of France.

#### Region 7

g All waters off the coasts of the French departments of Martinique and Guadeloupe that come under the sovereignty or jurisdiction of France.

#### Region 8

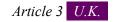
h All waters off the coasts of the French department of Réunion that come under the sovereignty or jurisdiction of France.

2 The geographical areas designated in this Regulation by the letters 'ICES' and 'CECAF' shall be those defined by the International Council for the Exploration of the Sea and the Fishery Committee for the Eastern Central Atlantic, respectively. They are described, subject to any subsequent amendments, in Commission communications No 85/C 335/02<sup>(10)</sup> and No 85/C 347/05<sup>(11)</sup>.

3 The regions referred to in paragraph 1 may be divided into geographical areas, in particular on the basis of the definitions referred to in paragraph 2, in accordance with the procedure referred to in Article 48.

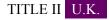
4 Notwithstanding paragraph 2, for the purposes of this Regulation:

- the Kattegat is limited in the north by a line drawn from Skagen Lighthouse to the lighthouse in Tistlarna, and from there to the nearest point on the Swedish coast, and in the south by a line drawn from Hasenøre Head to Gniben Point, from Korshage to Spodsbjerg, and from Gilbjerg Head to the Kullen,
- the Skagerrak is limited in the west by a line drawn form the lighthouse of Hanstholm to the lighthouse of Lindesnes, and in the south by a line drawn form Skagen Lighthouse to the lighthouse of Tistlarna, and from there to the nearest point on the Swedish coast,
- the North Sea shall comprise ICES sub-area IV, the adjacent part of ICES Division IIa lying south of latitude 64° N, and that part of ICES Division IIIa which is not covered by the definition of the Skagerrak given in the second indent.



For the purposes of this Regulation:

(a) marine shall mean all marine fish, including anadromous and catadromous organisms species during their marine life, crustaceans and molluscs and parts thereof; (b) mesh size of a towed net shall mean the mesh size of any cod-end or extension piece found on board a fishing vessel and attached to or suitable for attachment to any towed net. The mesh size shall be determined by procedures specified in Regulation (EEC) No 2108/84<sup>(12)</sup>. This definition of mesh size shall not be applied to mesh size of squaremeshed netting; shall mean netting constructed of two or more twines, where the twines (c) multiple twine can be separated between the knots without damage to the twine netting structure: (d) square-meshed shall mean a construction of netting mounted so that of the two sets of parallel lines formed by the mesh bars, one set is parallel to, and the netting other at right angles to, the long axis of the net; shall mean the largest determinable mesh size of such a panel or (e) mesh size of window inserted into a towed net. The mesh size shall be determined a square-meshed by procedures in Regulation (EEC) No 2108/84; panel or window (f) knotless netting shall mean netting which is composed of meshes of four sides of approximately equal length in which the corners of the meshes are formed by the interweaving of the twines of two adjacent sides of the mesh: shall mean any fixed gear made up of a single piece of net, fixed, or (g) bottom set gill nets or entangling capable of being fixed, by any means to the bottom of the sea; nets (h) trammel nets shall mean any fixed gear made up of two or more pieces of net hung jointly in parallel on a single headline, fixed, or capable of being fixed, by any means to the bottom of the sea.



# NETS AND CONDITIONS FOR THEIR USE



# **PROVISIONS FOR TOWED GEARS**

[<sup>F1</sup>Article 4 U.K.

1 For each of the regions or geographical areas mentioned in Annexes I to V, and depending where applicable on the time period, the target species for each range of mesh size are as defined in the relevant Annex.

2

- a The use, during any fishing voyage, of any combination of towed nets of more than one range of mesh size shall be prohibited,
  - within the totality of Regions 1 and 2 except Skagerrak and Kattegat, and depending where applicable on the time period, unless the mesh sizes of such nets used are in compliance with no more than one of the permitted combinations of mesh size ranges laid down in Annex VIII, and
  - within Region 3 except ICES Division IXa east of longitude 7° 23′ 48″ W unless the mesh sizes of such nets used are in compliance with no more than one of the permitted combinations of mesh size ranges laid down in Annex IX.
- b Within each of the regions or geographical areas mentioned in Annexes III, IV, and V, and depending, where applicable, on the time period, the use, during any fishing voyage, of any combination of towed nets of the mesh size ranges specified in the relevant Annex shall be allowed.
- c Masters of fishing vessels who during any fishing voyage do not complete a logbook in accordance with the provisions of Article 6 of Regulation (EEC) No 2847/93 shall not use during that voyage any combination of towed nets of more than one range of mesh size within Community fishing waters. This requirement shall not apply to fishing voyages within Community fishing waters in Regions 4, 5 and 6.
- d Vessels may carry on board during any fishing voyage any combination of towed nets of mesh size ranges which do not comply with the conditions laid down in subparagraphs (a) or (b), provided that all such nets are lashed and stowed in accordance with the provisions of Article 20(1) of Regulation (EEC) No 2847/93. Any towed net which is not lashed and stowed in accordance with the aforementioned provisions shall be considered to be in use.
- e Whenever more than one net is towed simultaneously by a fishing vessel or by more than one fishing vessel, each net shall be of the same mesh size range.
- f The use of any towed net of mesh size:
  - less than 16 mm shall be prohibited in Region 3 except ICES Division IXa east of longitude 7° 23′ 48″ W,
  - less than 40 mm shall be prohibited in ICES Division IXa east of longitude 7° 23' 48" W,
  - less than 20 mm shall be prohibited in Regions 4 and 5,
  - less than 45 mm shall be prohibited in Region 6.

3 Masters of fishing vessels who do not complete a logbook in accordance with the provisions of Article 6 of Regulation (EEC) No 2847/93 shall not, during any fishing voyage,

fish in more than one of the regions or geographical areas mentioned in Annexes I to V. This requirement shall not apply to vessels which, during any fishing voyage, use only towed nets of mesh size equal to or greater than 100 mm.

4

- a For each fishing voyage during which any combination of towed nets of more than one range of mesh size is used, landings shall be prohibited whenever:
  - (i) the catches are taken in Regions 1 or 2 except for the Skagerrak and Kattegat and any one of the nets used is of mesh size equal to or greater than 100 mm, unless the percentage composition of the catches retained on board is in compliance with the relevant conditions laid down in Annex X(A); or
  - (ii) the catches are taken in the Skagerrak and Kattegat and any one of the nets used is of mesh size equal to or greater than 90 mm, unless the percentage composition of the catches retained on board is in compliance with the relevant conditions laid down in Annex X(B); or
  - (iii) the catches are taken in Region 3 except for ICES Division IXa east of 7° 23′ 48″ W and any one of the nets used is of mesh size equal to or greater than 70 mm, unless the percentage composition of the catches retained on board is in compliance with the relevant conditions laid down in Annex XI(A); or
  - (iv) the catches are taken in ICES Division IXa east of 7° 23′ 48″ W and any one of the nets used is of mesh size equal to or greater than 55 mm, unless the percentage composition of the catches retained on board is in compliance with the relevant conditions laid down in Annex XI(B);
- [<sup>F2</sup>b For each fishing voyage, during which only towed nets of one range of mesh size are used, landings shall be prohibited whenever the catch taken in each of the regions or geographical areas mentioned in Annexes I to V, and retained on board, does not comply with the corresponding conditions laid down in the relevant annex.]
- 5
- a The percentage of target species and of other species shall be obtained by aggregating all quantities retained on board, or transshipped, of target species and other species as set out in Annexes I to V.
- b However, detailed rules for obtaining the percentage of target species and of other species retained on board when these have been taken by a net or nets towed simultaneously by more than one fishing vessel, shall be drawn up in accordance with the procedure laid down in Article 48.

6 Before 31 May 2001, Member States will report to the Commission on the application of the conditions laid down in this Article, Article 15 and relevant Annexes. On the basis of these reports, the Commission shall submit appropriate proposals. The Council shall decide, on the basis of any such proposal, before 31 October 2001.]

#### **Textual Amendments**

F1 Substituted by Council Regulation (EC) No 1459/1999 of 24 June 1999 amending Regulation (EC) No 850/98 for the conservation of fishery resources through technical measures for the protection of juveniles of marine organisms.

F2 Substituted by Council Regulation (EC) No 724/2001 of 4 April 2001 amending Regulation (EC) No 850/98 for the conservation of fishery resources through technical measures for the protection of juveniles of marine organisms.



1 The percentages referred to in Annexes I to V, X and XI shall be calculated as the proportion by live weight of all marine organisms on board after sorting or on landing.

2 However, when calculating the percentages referred to in paragraph 1 for a fishing vessel from which quantities of marine organisms have been transhipped, these quantities shall be taken into account.

3 Masters of fishing vessels who do not complete a logbook in accordance with the provisions of Article 6 of Regulation (EEC) No 2847/93 shall not tranship marine organisms to any other vessel, or receive transhipments of marine organisms from any other vessel.

4 The percentages referred to in paragraph 1 may be calculated on the basis of one or more representative samples.

<sup>F3</sup>5

6 For the purpose of this Article, the equivalent weight of whole Norway lobster shall be obtained by multiplying the weight of Norway lobster tails by three.

#### **Textual Amendments**

**F3** Deleted by Council Regulation (EC) No 724/2001 of 4 April 2001 amending Regulation (EC) No 850/98 for the conservation of fishery resources through technical measures for the protection of juveniles of marine organisms.

[<sup>F2</sup>1

- a The carrying on board or the use of any demersal trawl, Danish seine or similar towed net having more than 100 meshes in any circumference of the cod-end stricto sensu, excluding the joinings and selvedges shall be prohibited. This provision shall apply to demersal trawls, Danish seines or similar towed nets of which the mesh size lies within the range 90 to 119 millimetres.]
- b The first subparagraph shall not apply to beam trawls.

2 Within any single cod-end *stricto sensu*, the number of meshes around any circumference of the cod-end must not increase from the front end to the rear end. This provision shall apply to all towed nets of which the mesh size is equal to, or greater than, 55 millimetres.

3 The number of meshes, excluding those in the selvedges, at any point on any circumference of any extension or lengthening piece shall not be less than the maximum number of meshes on the circumference of the front-end of the cod-end *stricto sensu* excluding meshes in the selvedges. This provision shall apply to all towed nets of which the mesh size is equal to, or greater than, 55 millimetres.

#### **Textual Amendments**

F2 Substituted by Council Regulation (EC) No 724/2001 of 4 April 2001 amending Regulation (EC) No 850/98 for the conservation of fishery resources through technical measures for the protection of juveniles of marine organisms.



1

- a Square-meshed panels of a mesh size of at least 80 millimetres may be inserted into any towed net.
- b Alternatively, any demersal trawl, Danish seine or similar towed net of which the mesh size is equal to, or greater than, 100 millimetres may be equipped with panels authorised in accordance with Council Regulation (EEC) No 1866/86 of 12 June 1986 laying down certain technical measures for the conservation of fishery resources in the waters of the Baltic Sea, the Belts and the Sound<sup>(13)</sup>.
- 2 Any square-meshed panel:
  - a shall be placed in the top half or top sheet of a net in front of any extension piece or at any point between the front of any extension piece and the posterior of the cod-end;
  - b shall not be obstructed in any way by either internal or external attachments;
  - c shall be at least three metres in length except when incorporated into nets towed by vessels of less than 112 kilowatts, when it must be of at least two metres in length;
  - d shall be constructed of knotless netting or of netting constructed with non-slip knots, and shall be inserted in such a way that the meshes remain fully open at all times while fishing;
  - e shall be constructed so that the number of meshes in the anterior row of meshes of the panel is equal to or greater than the number of meshes in the posterior row of meshes in the panel.

3 In any net in which a square-meshed panel is inserted in an untapered portion of the net, there shall be at most five open diamond meshes between each panel side and the adjacent selvedges of the net.

In any net in which a square-meshed panel is inserted, wholly or partially, into a tapered portion of the net there shall be at most five open diamond meshes between the posterior row of meshes in the square-meshed panel and the adjacent selvedges of the net.

 $[^{F2}4$  Notwithstanding paragraph 1(a), any demersal trawl, Danish seine or similar towed net of which the mesh size lies in the range 70 to 79 millimetres shall be equipped with a square-meshed panel having a mesh size equal to, or greater than, 80 millimetres.]

5 Notwithstanding paragraph 1(a), the retention on board of any quantity of crustaceans of the genus *Pandalus* caught with any demersal towed net having a mesh size lying in the range 32 to 54 millimetres shall be prohibited, unless the net is equipped with a square-meshed panel or window having a mesh size equal to, or greater than, 70 millimetres[<sup>F4</sup> or with a sorting grid whose use is established under the conditions laid down in Article 46].

6 The conditions of paragraphs 4 and 5 shall apply only within Regions 1 and 2.

7 Measurements of the mesh size of any square-meshed netting inserted into any part of a net shall not be taken into consideration when assessing the mesh size of a towed net.

### **Textual Amendments**

- **F2** Substituted by Council Regulation (EC) No 724/2001 of 4 April 2001 amending Regulation (EC) No 850/98 for the conservation of fishery resources through technical measures for the protection of juveniles of marine organisms.
- F4 Inserted by Council Regulation (EC) No 724/2001 of 4 April 2001 amending Regulation (EC) No 850/98 for the conservation of fishery resources through technical measures for the protection of juveniles of marine organisms.



1 The carrying on board or the use of any towed nets constructed wholly or in part in the cod-end of single twine netting materials having a twine thickness of more than eight millimetres shall be prohibited.

2 The carrying on board or the use of any towed nets constructed wholly or in part in the cod-end of netting materials consisting of multiple twine shall be prohibited, unless the multiple twines are of approximately equal thickness and unless the sum of the thicknesses of the multiple twines on any side of any mesh is no more than 12 millimetres.

3 Paragraphs 1 and 2 shall not apply to pelagic trawls.



1 The carrying on board or the use of any towed net the cod-end of which is constructed wholly or in part of any type of netting material made of meshes other than square mesh or diamond mesh shall be prohibited.

2 Paragraph 1 shall not apply to any towed net the cod-end of which has a mesh size of 31 millimetres or less.

 $I^{F^2}$ Article 10 U.K.

Dredges are exempted from the provisions of Article 4. However, it shall be prohibited during any voyage when dredges are carried on board,

- (a) to tranship marine organisms and
- (b) to retain on board or land any quantity of marine organisms unless at least 95 % by weight thereof consists of bivalve molluscs.]

#### **Textual Amendments**

F2 Substituted by Council Regulation (EC) No 724/2001 of 4 April 2001 amending Regulation (EC) No 850/98 for the conservation of fishery resources through technical measures for the protection of juveniles of marine organisms.

# CHAPTER II U.K.

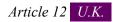
# **PROVISIONS FOR FIXED GEARS**

Article 11 U.K.

1 For each of the regions or geographical areas mentioned in Annexes VI and VII, and depending where applicable on the time-period, the use or keeping on board of any bottom set gillnet, entangling net or trammel net shall be prohibited, unless:

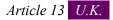
- a the catch taken with that net and retained on board includes a percentage of target species no less than 70 %; and
- b in the case of bottom set gillnets and entangling nets, its mesh size corresponds to one of the categories set out in the relevant Annex,
  - in the case of trammel nets, its mesh size in that part of the net having the smallest meshes corresponds to one of the categories set out in the relevant Annex.

2 The minimum percentage of target species may be obtained by aggregating the quantities of all the target species caught.



1 The percentage referred to in Article 11(1) shall be calculated as the proportion by live weight of all marine organisms on board after sorting or on landing.

2 The percentage referred to in paragraph 1 may be calculated on the basis of one or more representative samples.



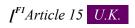
Articles 11 and 12 shall not apply to catches of salmonids, lampreys or hagfish.

# CHAPTER III U.K.

# GENERAL PROVISIONS ON NETS AND CONDITIONS FOR THEIR USE

# Article 14 U.K.

Sorting shall be carried out immediately after catches have been removed from the net or nets.



1 Quantities of marine organisms caught in excess of permitted percentages specified in Annexes I to VII, X and XI may not be landed but shall be returned to the sea prior to each landing.

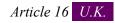
2 At all times during a fishing voyage, and following sorting of the catch, the percentage of target species as defined in Annexes I to VII retained on board shall be at least half of the minimum percentages of the target species referred to in the said Annexes.

3 Masters of fishing vessels who are required to complete a logbook shall ensure that after the first 24 hours of a fishing voyage has expired, the minimum percentage of target species as set out in Annexes I to VII, X and XI shall be met at the time of each completion of the logbook, in accordance with conditions laid out in Article 6 of Regulation (EEC) No 2847/93.

4 Whenever, during a fishing voyage, a vessel newly enters any of the regions or geographical areas mentioned in Annexes I to V, the minimum percentage of target species, as set out in Annexes I to VII, X and XI, caught and retained on board from the region or geographical area previously fished during this voyage shall be met within two hours.]

#### **Textual Amendments**

F1 Substituted by Council Regulation (EC) No 1459/1999 of 24 June 1999 amending Regulation (EC) No 850/98 for the conservation of fishery resources through technical measures for the protection of juveniles of marine organisms.



No device shall be used by means of which the mesh in any part of the fishing net is obstructed or otherwise effectively diminished.

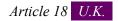
This provision shall not exclude the use of certain devices of which a list and technical descriptions shall be drawn up in accordance with the procedure referred to in Article 48.



# MINIMUM SIZE OF MARINE ORGANISMS

# Article 17 U.K.

A marine organism is undersized if its dimensions are smaller than the minimum dimensions specified in Annex XII for the relevant species and the relevant geographical area.



1 The measurement of the size of a marine organism shall take place in accordance with the provisions laid down in Annex XIII.

2 Where more than one method of measuring the size of a marine organism is provided for, the organism is considered to be of the minimum size if the application of any one of these methods results in a size equal to, or greater than, the corresponding minimum size.

3 Lobsters, crawfish, and bivalve and gastropod molluscs belonging to any such species for which a minimum size is set in Annex XII may only be retained on board whole and may only be landed whole.

[<sup>F2</sup>4

- a For catches of edible crabs made by pots or creels, a maximum of 1 % by weight of the total catch of edible crabs or parts thereof retained on board during any fishing voyage or landed at the end of any fishing voyage may consist of detached crab claws.
- b For catches of edible crabs made by any fishing gear other than pots or creels, a maximum of 75 kg of detached crab claws may be retained on board at any moment in time during a fishing voyage or may be landed at the end of any fishing voyage.]

#### **Textual Amendments**

**F2** Substituted by Council Regulation (EC) No 724/2001 of 4 April 2001 amending Regulation (EC) No 850/98 for the conservation of fishery resources through technical measures for the protection of juveniles of marine organisms.

# Article 19 U.K.

1 Undersized marine organisms shall not be retained on board or be transhipped, landed, transported, stored, sold, displayed or offered for sale, but shall be returned immediately to the sea.

- 2 Paragraph 1 shall not apply to:
  - a sardine, anchovy, herring, horse mackerel and mackerel, within a limit of 10 % by live weight of the total catches retained on board of each of these species. The percentage of undersized sardine, anchovy, herring, horse mackerel or mackerel shall be calculated as the proportion by live weight of all marine organisms on board after sorting or on landing. The percentage may be calculated on the basis of one or more representative samples. The limit of 10 % shall not be exceeded during transhipment, landing, transportation, storage, display or sale;
  - b marine organisms other than those defined in Annexes I to V as target species for the mesh size categories smaller than 16 millimetres or than 16 to 31 millimetres, and caught with towed gear of a mesh size less than 32 millimetres, provided that said organisms are not sorted and are not sold, displayed or offered for sale for human consumption.

3 However, undersized sardine, anchovy, horse mackerel or mackerel caught for use as live bait may be retained on board, provided they are retained alive.

# TITLE IV U.K.

# SPECIAL PROVISIONS RELATING TO FISHING FOR CERTAIN MARINE ORGANISMS

Article 20 U.K.

# **Restrictions on fishing for herring**

1 The retention on board of herring which are caught within the geographical areas and during the periods mentioned below shall be prohibited:

- a from 1 January to 30 April, within the geographical area situated to the north-east of a line drawn between Mull of Kintyre and Corsewall Point;
- b from 1 July to 31 October, within the geographical area bounded by the following coordinates:
  - the west coast of Denmark at latitude  $55^{\circ} 30' \text{ N}$ ,
  - latitude  $55^{\circ} 30'$  N, longitude  $7^{\circ} 00'$  E,
  - latitude  $57^{\circ}$  00' N, longitude  $7^{\circ}$  00' E,
  - the west coast of Denmark at latitude  $57^{\circ}$  00' N;

Document Generatea: 2023-10-
Status: Point in time view as at 05/10/2005.
Changes to legislation: There are currently no known outstanding effects for the
Council Regulation (EC) No 850/98 (repealed). (See end of Document for details)

- c from 15 August to 15 September, within the zone extending from six to 12 miles off the east coast of the United Kingdom as measured from the baselines between latitudes 55° 30' N and 55° 45' N;
- d from 15 August to 30 September, within the geographical area bounded by a line joining the following points:
  - the Butt of Lewis,
  - Cape Wrath,
  - latitude  $58^{\circ}$  55' N, longitude  $5^{\circ}$  00' W,
  - latitude  $58^{\circ} 55'$  N, longitude  $7^{\circ} 10'$  W,
  - latitude 58° 20' N, longitude 8° 20' W,
  - latitude 57° 40′ N, longitude 8° 20′ W,
  - the west coast of North Uist at latitude 57° 40′ N, then along the north coast of the island as far as latitude 57° 40′ 36″ N, longitude 7° 20′ 39″ W,
  - latitude 57° 50′ 3″ N, longitude 7° 8′ 6″ W,
  - north-east along the west coast of Lewis as far as the point of departure (Butt of Lewis);
- e from 15 August to 30 September, within the zone extending from six to 12 miles off the east coast of the United Kingdom as measured from the baselines between latitudes 54° 10' N and 54° 45' N;
- [<sup>F5</sup>f (i) from 21 September to 15 November, within the part of ICES Division VIIa bounded by the coast of the Isle of Man and straight lines drawn consecutively between the following coordinates:
  - latitude  $54^{\circ}20'00''$  N, longitude  $04^{\circ}25'05''$  W and latitude  $54^{\circ}20'00''$  N, longitude  $03^{\circ}57'02''$  W,
  - latitude 54°20′00″ N, longitude 03°57′02″ W and latitude 54°17′05″ N, longitude 03°56′08″ W,
  - latitude 54°17′05″ N, longitude 03°56′08″ W and latitude 54°14′06″ N, longitude 03°57′05″ W,
  - latitude 54°14′06″ N, longitude 03°57′05″ W and latitude 54°00′00″ N, longitude 04°07′05″ W,
  - latitude  $54^{\circ}00'00''$  N, longitude  $04^{\circ}07'05''$  W and latitude  $53^{\circ}51'05''$  N, longitude  $04^{\circ}27'08''$  W,
  - latitude  $53^{\circ}51'05''$  N, longitude  $04^{\circ}27'08''$  W and latitude  $53^{\circ}48'00''$  N, longitude  $04^{\circ}50'00''$  W,
  - latitude 53°48′05″ N, longitude 04°50′00″ W and latitude 54°04′05″ N, longitude 04°50′00″ W;
  - (ii) from 21 September to 31 December, within the part of ICES Division VIIa bounded by the following coordinates:
    - the east coast of Northern Ireland at latitude  $54^{\circ}15'$  N,
    - latitude  $54^{\circ}$  15' N, longitude  $5^{\circ}$ 15' W,
    - latitude  $53^{\circ}50'$  N, longitude  $5^{\circ}50'$  W,
      - the east coast of Ireland at latitude 53°50' N;]
  - g throughout the year within ICES Division VIIa, in the geographical area between the west coasts of Scotland, England and Wales, and a line drawn 12 miles from the

Status: Point in time view as at 05/10/2005.		
Changes to legislation: There are currently no known outstanding effects for the		
Council Regulation (EC) No 850/98 (repealed). (See end of Document for details)		

baselines of the coasts bounded to the south by latitude  $53^{\circ} 20'$  N and to the north-west by a line drawn between the Mull of Galloway (Scotland) and the Point of Ayre (Isle of Man);

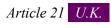
- h throughout the year within Logan Bay, defined as the waters east of a line drawn from the Mull of Logan situated at latitude 54° 44' N and longitude 4° 59' W, to Laggantalluch Head, situated at latitude 54° 41' N and longitude 4° 58' W;
- i in 1997, and every third year thereafter, from the second Friday in January, for a period of 16 consecutive days within the area bounded by the following coordinates:
  - the south-east coast of Ireland at latitude 52° 00' N,
  - latitude  $52^{\circ}$  00' N, longitude  $6^{\circ}$  00' W,
  - latitude  $52^{\circ} 30' \text{ N}$ , longitude  $6^{\circ} 00' \text{ W}$ ,
    - the south-east coast of Ireland at latitude 52° 30';
- j in 1997, and every third year thereafter from the first Friday in November for a period of 16 consecutive days within the area bounded by the following coordinates:
  - the south coast of Ireland at longitude  $9^{\circ}$  00' W,
  - latitude 51° 15' N, longitude 9° 00' W,
  - latitude 51° 15' N, longitude 11° 00' W,
  - latitude  $52^{\circ} 30'$  N, longitude  $11^{\circ} 00'$  W,
  - the west coast of Ireland at latitude 52° 30′ N;
- k in 1998, and every third year thereafter, from the first Friday in November for a period of 16 consecutive days within the area bounded by the following coordinates:
  - the south coast of Ireland at longitude  $9^{\circ}$  00' W,
  - latitude 51° 15′ N, longitude 9° 00′ W,
  - latitude  $51^{\circ}$  15' N, longitude  $7^{\circ}$  30' W,
  - the south coast of Ireland at latitude  $52^{\circ} 00'$  N.

2 However, vessels may retain on board quantities of herring from any of the areas described, provided they do not exceed 5 % of the total live weight of the marine organisms on board which have been caught in each separate area during one of the periods specified.

3 Notwithstanding paragraph 1, points (f)(ii) and (h), vessels with a length not exceeding 12,2 metres based in ports situated on the east coast of Ireland and Northern Ireland between latitudes  $53^{\circ}$  00' N and  $55^{\circ}$  00' N may retain on board quantities of herring from the areas set out in paragraph 1, points (f)(ii) and (h). The only method of fishing authorised shall be driftnetting with nets of a mesh size equal to, or greater than, 54 millimetres.

#### **Textual Amendments**

F5 Substituted by Council Regulation (EC) No 2723/1999 of 17 December 1999 amending Regulation (EC) No 850/98 for the conservation of fishery resources through technical measures for the protection of juveniles of marine organisms.



#### Restrictions on fishing for sprat to protect herring

1 The retention on board of sprat which are caught within the geographical areas and during the periods mentioned below shall be prohibited:

Document Generated.	2025 10 1
Status: Point in time view as at 05/10/2005.	
Changes to legislation: There are currently no known outstanding effects for the	
Council Regulation (EC) No 850/98 (repealed). (See end of Document for details)	

- a from 1 January to 31 March, and from 1 October to 31 December, within ICES statistical area 39E8. For the purpose of this Regulation, this ICES area shall be the area bounded by a line due east from the United Kingdom east coast along latitude 55° 00' N to a point at longitude 1° 00' W, from there due north to a point at latitude 55° 30' N and from there due west to the United Kingdom coast;
- b from 1 January to 31 March, and from 1 October to 31 December, within the inner waters of the Moray Firth west of longitude 3° 30' W, and in the inner waters of the Firth of Forth west of longitude 3° 00' W,
- c from 1 July to 31 October, within the geographical area bounded by the following coordinates:
  - the west coast of Denmark at latitude  $55^{\circ} 30' \text{ N}$ ,
  - latitude  $55^{\circ} 30'$  N, longitude  $7^{\circ} 00'$  E,
  - latitude  $57^{\circ}$  00' N, longitude  $7^{\circ}$  00' E,
  - the west coast of Denmark at latitude  $57^{\circ} 00'$  N.

2 However, vessels may retain on board quantities of sprat from any of the areas described, provided they do not exceed 5 % of the total live weight of the marine organisms on board which have been caught in each separate area during any of the periods specified.

# Article 22 U.K.

#### **Restrictions on fishing for mackerel**

1 the retention on board of mackerel which are caught within the geographical area bounded by the following coordinates shall be prohibited:

- a point on the south coast of the United Kingdom at longitude  $2^{\circ}$  00' W,
- latitude 49° 30' N, longitude 2° 00' W,
- latitude  $49^{\circ}$  30' N, longitude  $7^{\circ}$  00' W,
- latitude  $52^{\circ}$  00' N, longitude  $7^{\circ}$  00' W,
- a point on the west coast of the United Kingdom at latitude  $52^{\circ}$  00' N,

except where the weight of the mackerel does not exceed 15 % by live weight of the total quantities of mackerel and other marine organisms on board which have been caught in this area.

- 2 Paragraph 1 shall not apply:
  - a to vessels fishing exclusively with gill nets and/or hand lines;
  - b to vessels fishing with demersal trawls, Danish seines or other similar towed nets, provided that they have on board a minimum of 75 % by live weight of marine organisms with the exception of anchovy, herring, horse mackerel, mackerel, pelagic cephalopods and sardine, calculated as a percentage of the total live weight of all the marine organisms on board;
  - c to vessels which are not equipped for fishing and to which mackerel are being transhipped.

3 All mackerel which are on board shall be deemed to have been caught within the area provided for by paragraph 1, except those which have been declared to be on board before the vessel enters that area, under the procedure described in the following subparagraphs.

The master of a vessel intending to enter that area in order to fish, and holding mackerel on board, shall notify the control authority of the Member state in whose zone he intends

<i>Status:</i> Point in time view as at 05/10/2005.		
Changes to legislation: There are currently no known outstanding effects for the		
Council Regulation (EC) No 850/98 (repealed). (See end of Document for details)		

to fish of his estimated time and place of arrival in this area no more than 36 hours and no less than 24 hours before the vessel enters that area.

On entering the area, he shall notify the competent control authority of the quantities of mackerel which he has on board and which are entered in the log-book. The master may be required to submit his log-book and the catches on board for verification at a time and place to be determined by the competent control authority. The time shall be no later than six hours after receipt by the control authority of the message notifying the quantities of mackerel on board and the place shall be as near as possible to the point of entry into the area.

The master of the fishing vessel who intends to enter the area for the purpose of having mackerel transhipped to his vessel shall notify the control authority of the Member State in whose zone transhipment will take place, or the intended time and place of transhipment no more than 36 hours and no less than 24 hours before transhipment begins. Immediately on completion of transhipment, the master shall inform the competent control authority of the quantities of mackerel which have been transhipped to that vessel.

[<sup>F3</sup>.... <sup>F3</sup>....]

#### **Textual Amendments**

F3 Deleted by Council Regulation (EC) No 724/2001 of 4 April 2001 amending Regulation (EC) No 850/98 for the conservation of fishery resources through technical measures for the protection of iuveniles of marine organisms.

Article 23 U.K.

#### **Restrictions on fishing for anchovy**

The retention on board of anchovy caught using pelagic trawls in ICES Division VIIIc 1 or the fishing for anchovy with pelagic trawls in this Division shall be prohibited.

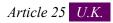
2 Within the Division referred to in paragraph 1, the simultaneous carrying on board of pelagic trawls and purse seines shall be prohibited.

# <sup>F6</sup>Article 24 U.K.

### [<sup>F6</sup>Restrictions on fishing for tuna]

#### **Textual Amendments**

F6 Deleted by Council Regulation (EC) No 973/2001 of 14 May 2001 laying down certain technical measures for the conservation of certain stocks of highly migratory species.



# Restrictions on fishing for shrimps to protect flatfish

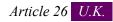
1 The retention on board of any quantity of common shrimps and Aesop shrimps caught with demersal towed nets having any mesh size between 16 and 31 millimetres shall be prohibited, unless the vessel has installed on board a functioning device designed to separate flatfish from common shrimps and Aesop shrimps following capture.

 $[^{F7}2$  At the latest on 1 July 2002, a separator trawl or a trawl with a sorting grid shall be used to catch common shrimps and Aesop shrimps in conformity with detailed rules which Member States shall establish in accordance with Article 46. Such rules may be applicable only to nets towed by fishing vessels.]

3 However, quantities of common shrimp or Aesop shrimp may be retained on board fishing vessels that do not comply with the provisions laid down in paragraphs 1 and 2, provided these quantities do not exceed 5 % of the total live weight of the marine organisms on board.

#### Textual Amendments

**F7** Substituted by Council Regulation (EC) No 1298/2000 of 8 June 2000 amending for the fifth time Regulation (EC) No 850/98 for the conservation of fishery resources through technical measures for the protection of juveniles of marine organisms.

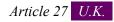


#### Restrictions on fishing for salmon and sea trout

1 Salmon and sea trout shall not be retained on board or be transhipped, landed, transported, stored, sold, displayed or offered for sale, but shall be returned immediately to the sea when taken:

- within the waters situated outside the six-mile limit measured from Member States' baselines in regions 1, 2, 3 and 4,
- by way of derogation from Article 2(1), outside the waters under the sovereignty or jurisdiction of the Member States in regions 1, 2, 3, and 4, except in the waters under the jurisdiction of Greenland and the Faroe Islands,
- when fishing with any towed net.

2 Paragraph 1 shall not apply to salmon and sea trout taken within the Skagerrak and Kattegat.



# Restrictions on fishing for Norway pout to protect other roundfish

- 1 The retention on board of Norway pout which are caught with any towed gear in the area which is bounded by a line joining the following points shall be prohibited:
- a point at  $56^{\circ}$  N on the east coast of the United Kingdom as far as  $2^{\circ}$  E,
- the running north to  $58^{\circ}$  N, west to  $0^{\circ}$  30' W, north to  $59^{\circ}$  15' N, east to  $1^{\circ}$  E, north to  $60^{\circ}$  N, west to longitude  $0^{\circ}$  00';

<i>Status:</i> Point in time view as at 05/10/2005.			
Changes to legislation: There are currently no known outstanding effects for the			
Council Regulation (EC) No 850/98 (repealed). (See end of Document for details)			

- from there north to  $60^{\circ}$  30' N, west to the coast of the Shetland Isles, then west from  $60^{\circ}$  N on the west coast of the Shetlands to  $3^{\circ}$  W, south to  $58^{\circ}$  30' N,
- and finally west to the coast of the United Kingdom.

2 However, vessels may retain on board quantities of Norway pout from the area and caught with the gear described in paragraph 1, provided they do not exceed 5 % of the total weight of the marine organisms on board which have been caught in the said area with the said gear.

# Article 28 U.K.

#### **Restrictions on fishing for hake**

1 Fishing with any trawl, Danish seine or similar towed net, in the geographical areas and during the periods mentioned below, shall be prohibited:

- [<sup>F2</sup>a from 1 October to 31 January of the following year, within the geographical area bounded by a line sequentially joining the following coordinates:
  - latitude 43°46,5' N, longitude 7°54,4' W,
  - latitude 44°1,5′ N, longitude 7°54,4′ W,
  - latitude 43°25′ N, longitude 9°12′ W,
  - latitude 43°10′ N, longitude 9°12′ W;]

 $[^{F3}(b)]$   $^{F3}$ .....

- c from 1 December to the last day of February in the following year, within the geographical area bounded by a line joining the following coordinates:
  - a point on the west coast of Portugal at latitude  $37^{\circ}$  50' N,
  - latitude  $37^{\circ}$  50' N, longitude  $9^{\circ}$  08' W,
  - latitude  $37^{\circ}$  00' N, longitude  $9^{\circ}$  07' W,
  - a point on the west coast of Portugal at latitude  $37^{\circ}$  00' N.

2 Within the zones and during the periods referred to in paragraph 1, the carrying on board of any trawl, Danish seine or similar towed net shall be prohibited, unless such gears are lashed and stowed in accordance with the provisions laid down in Article 20(1) of Regulation (EEC) No 2847/93.

#### **Textual Amendments**

- F2 Substituted by Council Regulation (EC) No 724/2001 of 4 April 2001 amending Regulation (EC) No 850/98 for the conservation of fishery resources through technical measures for the protection of juveniles of marine organisms.
- F3 Deleted by Council Regulation (EC) No 724/2001 of 4 April 2001 amending Regulation (EC) No 850/98 for the conservation of fishery resources through technical measures for the protection of juveniles of marine organisms.



# [<sup>F2</sup>Conditions applicable in a major plaice nursery area]

1 Vessels exceeding eight metres length overall shall be prohibited from using any demersal trawl, Danish seine or similar towed gear inside the following geographical areas:

- a the area within 12 miles of the coasts of France, north of latitude 51° 00' N, Belgium, and the Netherlands up to latitude 53° 00' N, measured from the baselines;
- b the area bounded by a line joining the following coordinates:
  - a point on the west coast of Denmark at latitude  $57^{\circ}$  00' N,
    - latitude  $57^{\circ}$  00' N, longitude  $7^{\circ}$  15' E,
  - latitude 55° 00' N, longitude 7° 15' E,
  - latitude  $55^{\circ}$  00' N, longitude  $7^{\circ}$  00' E,
  - latitude  $54^{\circ}$  30' N, longitude  $7^{\circ}$  00' E,
  - latitude  $54^{\circ}$  30' N, longitude  $7^{\circ}$  30' E,
  - latitude  $54^{\circ}$  00' N, longitude  $7^{\circ}$  30' E,
  - latitude  $54^{\circ}$  00' N, longitude  $6^{\circ}$  00' E,
  - latitude  $53^{\circ}$  50' N, longitude  $6^{\circ}$  00' E,
  - latitude  $53^{\circ}$  50' N, longitude  $5^{\circ}$  00' E,
  - latitude  $53^{\circ} 30' \text{ N}$ , longitude  $5^{\circ} 00' \text{ E}$ ,
  - latitude  $53^{\circ} 30'$  N, longitude  $4^{\circ} 15'$  E,
  - latitude 53° 00' N, longitude 4° 15' E,
  - a point on the coast of the Netherlands at latitude  $53^{\circ}$  00' N;
- c the area within 12 miles of the west coast of Denmark from latitude 57° 00' N as far north as the Hirtshals Lighthouse, measured from the baselines.
- 2

a However, vessels to which a special fishing permit has been issued in accordance with Article 7(3) of Regulation (EC) No 1627/94 shall be authorised to fish in the areas referred to in paragraph 1 using beam trawls. The use of any beam trawl of which the beam length, or of any beam trawls of which the aggregate beam length, measured as the sum of the length of each beam, is greater than nine metres, or can be extended to a length greater than nine metres, shall be prohibited, except when operating with gear having a mesh size between 16 and 31 millimetres. The length of a beam shall be measured between its extremities including all attachments thereto.

- b Notwithstanding Article 1(2) of Regulation (EC) No 1627/94, special fishing permits for the purposes indicated in (a) may be issued for vessels exceeding eight metres length overall.
- c Vessels to which a special fishing permit as referred to in (a) and (b) has been issued shall comply with the following criteria:
  - they must be included in a list to be provided to the Commission by each Member State such that the total engine power of the vessels within each list does not exceed the total engine power in evidence for each Member State at 1 January 1998,
  - their engine power does not exceed 221 kilowatts (kW) at any time and, in the case of derated engines did not exceed 300 kW before derating.
- d Any individual vessel on the list may be replaced by another vessel or vessels, provided that:
  - no replacement will lead to an increase for each Member State in its total engine power indicated in the first indent of (c),
  - the engine power of any replacement vessel does not exceed 221 kW at any time,
  - the engine of any replacement vessel is not derated, and
  - the length overall of any replacement vessel does not exceed 24 metres.

Status: Point in time view as at 05/10/2005.		
<b>Changes to legislation:</b> There are currently no known outstanding effects for the		
Council Regulation (EC) No 850/98 (repealed). (See end of Document for details)		

- e An engine of any individual vessel included in the list for any Member State may be replaced, provided that:
  - the replacement of an engine does not lead to the vessel's engine power exceeding 221 kW at any time,
  - the replacement engine is not derated, and
  - the power of the replacement engine is not such that replacement will lead to an increase in the total engine power as indicated in the first indent of (c) for that Member State.
- f Fishing vessels which do not comply with the criteria specified in this paragraph shall have their special fishing permit withdrawn.

3 Notwithstanding paragraph 2(a), vessels holding a special fishing permit and whose primary activity is fishing for common shrimp, shall be permitted to use beam trawls of which the aggregate beam length, measured as the sum of the length of each beam, is greater than nine metres when operating with gear having a mesh size between 80 and 99 millimetres, provided that an additional special fishing permit to this effect has been issued to these vessels. This additional special fishing permit shall be annually reviewed.

Any vessel or vessels to which such an additional special fishing permit has been issued may be replaced by another vessel, provided that:

- the replacement vessel does not exceed 70 GRT and does not exceed an overall length of 20 metres, or
- the capacity of the replacement vessel does not exceed 180 kW and that the replacement vessel does not exceed an overall length of 20 metres.

Fishing vessels which cease to comply with the criteria specified in this paragraph shall have their additional special fishing permit permanently withdrawn.

4

- a By way of derogation from paragraph 1:
  - vessels whose engine power does not exceed 221 kW at any time and, in the case of derated engines did not exceed 300 kW before derating, [<sup>F5</sup>shall be authorised to fish in the areas referred to in that paragraph using demersal otter trawls or Danish seine],
  - paired vessels whose combined engine power does not exceed 221 kW at any time and, in the case of derated engines did not exceed 300 kW before derating, shall be authorised to fish in said areas using demersal pair trawls.
- [<sup>F5</sup>b However, vessels whose engine power exceeds 221 kW shall be permitted to use demersal otter trawls or Danish seine, or paired vessels whose combined engine power exceeds 221 kW shall be permitted to use demersal pair trawls, provided that:]
  - (i) the catch of sand eel and/or sprat retained on board and caught in the said areas constitutes at least 90 % of the total live weight of the marine organisms on board and caught in the said areas, and
    - the quantities of plaice and/or sole retained on board and caught in the said areas do not exceed 2 % of the total live weight of the marine organisms on board and caught in the said areas;

or

(ii) — [<sup>F5</sup>in the case of demersal otter trawls or demersal pair trawls, the mesh size used is at least 100 millimetres, and]

the said areas do no		the quantities of plaice and/or sole retained on board and caught in the said areas do not exceed 5 % of the total weight of the marine organisms on board and caught in the said areas;
		or
(iii)		the mesh size used is at least 80 millimetres, and the use of such mesh sizes is restricted to an area within 12 miles of the coast of France north of latitude 51° 00' N, and the [ <sup>F8</sup> quantities of plaice and/or sole] retained on board and caught
		in the said areas, do not exceed 5 % of the total live weight of the marine organisms on board and caught in the said areas[ $^{F5}$ .]
		[ <sup>F9</sup> or]

[<sup>F9</sup>in the case of Danish seine, the mesh size used is at least 100 millimetres.] (iv)

[<sup>F5</sup>Within areas where beam trawls, otter trawls, bottom pair trawls or Danish seine 5 may not be used], the carrying on board of such nets shall be prohibited, unless they are lashed and stowed in accordance with the provisions laid down in Article 20(1) of Regulation (EEC) No 2847/93.

6 Detailed rules for the implementation of this Article shall be drawn up in accordance with the procedure laid down in Article 48.

#### **Textual Amendments** F2 Substituted by Council Regulation (EC) No 724/2001 of 4 April 2001 amending Regulation (EC) No 850/98 for the conservation of fishery resources through technical measures for the protection of juveniles of marine organisms. Substituted by Council Regulation (EC) No 2723/1999 of 17 December 1999 amending Regulation F5 (EC) No 850/98 for the conservation of fishery resources through technical measures for the protection of juveniles of marine organisms. Substituted by Council Regulation (EC) No 308/1999 of 8 February 1999 amending Regulation (EC) F8 No 850/98 for the conservation of fishery resources through technical measures for the protection of juveniles of marine organisms. Inserted by Council Regulation (EC) No 2723/1999 of 17 December 1999 amending Regulation (EC) F9

No 850/98 for the conservation of fishery resources through technical measures for the protection of juveniles of marine organisms.

[<sup>F10</sup>Article 29a U.K.

# **Restrictions on fishing for sand eels**

During the years 2000, 2001 and 2002, it shall be prohibited to land or retain on 1 board sand eels caught within the geographical area bounded by the east coast of England and Scotland, and a line sequentially joining the following coordinates:

- the east coast of England at latitude 55° 30'N.
- latitude 55° 30'N, longitude 1° 00'W,
- latitude 58° 00'N, longitude 1° 00'W,
- latitude 58° 00'N, longitude 2° 00'W,

<i>Status:</i> Point in time view as at 05/10/2005.	
Changes to legislation: There are currently no known outstanding effects for the	
Council Regulation (EC) No 850/98 (repealed). (See end of Document for details)	

— the east coast of Scotland at longitude  $2^{\circ}$  00'W.

2 Before 1 March 2001 and again before 1 March 2002, the Commission will report to the Council on the effects of the provision contained in paragraph 1. On the basis of the said reports, the Commission may propose appropriate amendments to the conditions indicated in paragraph 1.]

#### **Textual Amendments**

F10 Inserted by Council Regulation (EC) No 1298/2000 of 8 June 2000 amending for the fifth time Regulation (EC) No 850/98 for the conservation of fishery resources through technical measures for the protection of juveniles of marine organisms.



#### **RESTRICTIONS ON CERTAIN TYPES OF FISHING AND ASSOCIATED ACTIVITIES**

# Article 30 U.K.

#### **Restrictions on the use of demersal towed gears**

1 Vessels shall be prohibited from having on board or using any beam trawl of which the beam length, or any beam trawls of which the aggregate beam length measured as the sum of the length of each beam, is greater than 24 metres or can be extended to a length greater than 24 metres. The length of a beam shall be measured between its extremities including all attachments thereto.

2 Vessels shall be prohibited from using any beam trawl of which the mesh size lies between 32 and 99 millimetres within either of the following geographical areas:

- a the North Sea north of a line joined by the following points:
  - a point on the east coast of the United Kingdom at latitude 55° N,
  - then east to latitude  $55^{\circ}$  N, longitude  $5^{\circ}$  E,
  - then north to latitude  $56^{\circ}$  N,
- and finally east to a point on the west coast of Denmark at latitude 56° N;
- [<sup>F8</sup>b ICES Division Vb and ICES sub-area VI north of latitude 56°N.]

Within the areas mentioned under (a) and (b), the keeping on board of any beam trawl of which the mesh size lies between 32 and 99 millimetres shall be prohibited, unless such a net is lashed and stowed in accordance with the provisions laid down in Article 20(1) of Regulation (EEC) No 2847/93.

3 Vessels shall be prohibited from using any demersal otter trawl, demersal pair trawl or Danish seine of which the mesh size lies between 80 and 99 millimetres within the geographical area set out in paragraph 2(a). Within this area, the keeping on board of any demersal otter trawl, demersal pair trawl or Danish seine of which the mesh size lies between 80 and 99 millimetres shall be prohibited, unless such a net is lashed and stowed in accordance with the provisions laid down in Article 20(1) of Regulation (EEC) No 2847/93.

Status: Point in time view as at 05/10/2005.	
Changes to legislation: There are currently no known outstanding effects for the	
Council Regulation (EC) No 850/98 (repealed). (See end of Document for details)	

 $[^{F11}4$  Vessels shall be prohibited from using any bottom trawl or similar towed nets operating in contact with the bottom of the sea in the area bounded by a line joining the following coordinates:

Latitude 59°54 N	Longitude 6°55 W
Latitude 59°47 N	Longitude 6°47 W
Latitude 59°37 N	Longitude 6°47 W
Latitude 59°37 N	Longitude 7°39 W
Latitude 59°45 N	Longitude 7°39 W
Latitude 59°54 N	Longitude 7°25 W.]

[<sup>F12</sup>5 Vessels shall be prohibited from using any gillnet, entangling net or trammel net at depths greater than 200 metres and any bottom trawl or similar towed nets operating in contact with the bottom of the sea in the areas bounded by a line joining the following coordinates:

(a) area named 'Madeira and Canaries'

Latitude 27° 00' N	longitude 19° 00' W
Latitude 26° 00' N	longitude 15° 00' W
Latitude 29° 00' N	longitude 13° 00' W
Latitude 36° 00' N	longitude 13° 00' W
Latitude 36° 00' N	longitude 19° 00' W

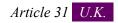
#### (b) area named 'Azores'

Latitude 36° 00' N	longitude 23° 00' W
Latitude 39° 00' N	longitude 23° 00' W
Latitude 42° 00' N	longitude 26° 00' W
Latitude 42° 00' N	longitude 31° 00' W
Latitude 39° 00' N	longitude 34° 00' W
Latitude 36° 00' N	longitude 34° 00' W.]

#### **Textual Amendments**

- F8 Substituted by Council Regulation (EC) No 308/1999 of 8 February 1999 amending Regulation (EC) No 850/98 for the conservation of fishery resources through technical measures for the protection of juveniles of marine organisms.
- **F11** Inserted by Council Regulation (EC) No 602/2004 of 22 March 2004 amending Regulation (EC) No 850/98 as regards the protection of deepwater coral reefs from the effects of trawling in an area north west of Scotland.

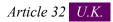
**F12** Inserted by Council Regulation (EC) No 1568/2005 of 20 September 2005 amending Regulation (EC) No 850/98 as regards the protection of deep-water coral reefs from the effects of fishing in certain areas of the Atlantic Ocean.



# Unconventional fishing methods

1 The catching of marine organisms using methods incorporating the use of explosives, poisonous or stupefying substances or electric current shall be prohibited.

2 The sale, display or offer for sale of marine organisms caught using methods incorporating the use of any kind of projectile shall be prohibited.



# Restrictions on the use of automatic grading equipment

1 The carrying or use on board a fishing vessel of equipment which is capable of automatically grading by size or by sex herring or mackerel or horse mackerel shall be prohibited.

- 2 However, the carrying and use of such equipment shall be permitted provided that:
  - a the vessel does not simultaneously carry or use on board either towed gear of mesh size less than 70 millimetres or one or more purse seines or similar fishing gears;
    - or
  - b (i) the whole of the catch which may be lawfully retained on board is stored in a frozen state, the graded fish are frozen immediately after grading and no graded fish are returned to the sea except as required by Article 19;

and

(ii) the equipment is installed and located on the vessel in such a way as to ensure immediate freezing and not to allow the return of marine organisms to the sea.

3 Any vessel authorised to fish in the Baltic, Belts or Sound may carry automatic grading equipment in the Kattegat provided that a special fishing permit has been issued to that effect.

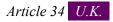
The special fishing permit shall define the species, areas, time periods and any other required conditions applicable to the use and carriage on board of the grading equipment.

# <sup>F6</sup>Article 33 U.K.

# [<sup>F6</sup>Restrictions on the use of purse seines]

#### **Textual Amendments**

**F6** Deleted by Council Regulation (EC) No 973/2001 of 14 May 2001 laying down certain technical measures for the conservation of certain stocks of highly migratory species.



# Restrictions on fishing activities in the 12-mile zone around the United Kingdom and Ireland

1 Vessels shall be prohibited from using any beam trawl inside the areas within 12 miles of the coasts of the United Kingdom and Ireland, measured from the baselines from which the territorial waters are measured.

2 However, vessels in any of the following categories are authorised to fish in the areas referred to in paragraph 1 using beam trawls:

- a a vessel which entered into service before 1 January 1987, and whose engine power does not exceed 221 kW, and in the case of derated engines did not exceed 300 kW before derating;
- b a vessel which entered into service after 31 December 1986 whose engine is not derated, whose engine power does not exceed 221 kW, and whose length overall does not exceed 24 metres;
- c a vessel which had its engine replaced after 31 December 1986 with an engine which is not derated and whose power does not exceed 221 kW.

3 Notwithstanding paragraph 2, the use of any beam trawl of which the beam length, or of any beam trawls of which the aggregate beam length, measured as the sum of the length of each beam, is greater than nine metres or can be extended to a length greater than nine metres, shall be prohibited, except when operating with gear having a mesh size between 16 and 31 millimetres. The length of a beam shall be measured between its extremities including all attachments thereto.

4 Fishing vessels which do not comply with the criteria specified in paragraphs 2 and 3 shall not be allowed to engage in the fishing activities referred to in those paragraphs.

5 Vessels which may not use beam trawls shall be prohibited from carrying on board such nets within the areas referred to in this Article, unless they are lashed and stowed in accordance with the provisions laid down in Article 20(1) of Regulation (EEC) No 2847/93.

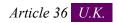
6 Detailed rules for the implementation of this Article shall be drawn up in accordance with the procedure laid down in Article 48.

# TITLE VI U.K.

# SPECIFIC PROVISIONS FOR THE SKAGERRAK AND KATTEGAT

# Article 35 U.K.

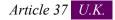
Notwithstanding Article 19(1), undersized marine organisms caught in the Skagerrak or Kattegat may be retained on board, or be transhipped, landed, transported, stored, sold, displayed or offered for sale within a limit of 10 % by live weight of the total catches retained on board.



Salmon and sea trout shall not be retained on board or be transhipped, landed, transported, stored, sold, displayed or offered for sale, but shall be returned immediately

<i>Status:</i> Point in time view as at 05/10/2005.	
<b>Changes to legislation:</b> There are currently no known outstanding effects for the	
Council Regulation (EC) No 850/98 (repealed). (See end of Document for details)	

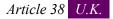
to the sea, when taken within any part of the Skagerrak and Kattegat situated outside the four-mile limit measured from Member States' baselines.



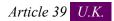
1 The use of trawls having a mesh size of less than 32 millimetres from 1 July to 15 September in the waters situated within three miles of the baselines in the Skagerrak and Kattegat shall be prohibited.

2 However, when trawling within the waters and during the period referred to in paragraph 1:

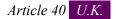
- for northern shrimp (*Pandalus borealis*), nets with a minimum mesh size of 30 millimetres may be used,
- for eelpout (*Zoarces viviparus*), gobies (*Gobiidae*) or scorpion fish (*Cottus* ssp.) to be used as bait, nets with any mesh size may be used.



The retention on board of any quantity of herring, mackerel or sprat caught using trawls or purse seines between Saturday midnight and Sunday midnight in the Skagerrak, and between Friday midnight and Sunday midnight in the Kattegat shall be prohibited.



The use of any beam trawl in the Kattegat shall be prohibited.



During the periods and within the areas referred to in Articles 37, 38 and 39 of this Regulation, where trawls or beam trawls may not be used, the carrying on board of such nets shall be prohibited, unless they are lashed and stowed in accordance with the provisions laid down in Article 20(1) of Regulation (EEC) No 2847/93.

<sup>F6</sup>Article 41 U.K.

**Textual Amendments** 

**F6** Deleted by Council Regulation (EC) No 973/2001 of 14 May 2001 laying down certain technical measures for the conservation of certain stocks of highly migratory species.



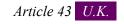
# **TECHNICAL PROVISIONS**

Article 42 U.K.

#### **Processing operations**

1 The carrying out on board a fishing vessel of any physical or chemical processing of fish to produce fish-meal, fish-oil, or similar products, or to tranship catches of fish for such purposes shall be prohibited. This prohibition shall not apply to the processing or transhipment of offal.

2 Paragraph 1 shall not apply to the production on board a fishing vessel of surimi and fish pulp.



# Scientific research

1 This Regulation shall not apply to fishing operations conducted solely for the purpose of scientific investigations which are carried out with the permission and under the authority of the Member State or Member States concerned, and of which the Commission and the Member State or Member States in whose waters the research is carried out have been informed in advance.

2 Marine organisms caught for the purposes specified in paragraph 1 may be sold, stored, displayed or offered for sale, provided that:

they meet the standards laid down in Annex XII to this Regulation and the marketing standards adopted pursuant to Article 2 of Council Regulation (EEC) No 3759/92 of 17 December 1992 on the common organisation of the market in fishery and aquaculture products<sup>(14)</sup>, or

— they are sold directly for purposes other than human consumption.



### Artificial restocking and transplantation

1 This Regulation shall not apply to fishing operations conducted solely for the purpose of artificial restocking or transplantation of marine organisms which are carried out with the permission and under the authority of the Member State or Member States concerned. Where the artificial restocking or transplantation is carried out in the waters of another Member State or Member States, the Commission and all the Member States concerned shall be informed in advance.

2 Marine organisms caught for the purposes specified in paragraph 1 of this Article, and subsequently returned alive to the sea, may be sold, stored, displayed or offered for sale, provided that the marketing standards adopted pursuant to Article 2 of Regulation (EEC) No 3759/92 are complied with.

# TITLE VIII U.K.

# FINAL PROVISIONS

# Article 45 U.K.

1 Where the conservation of stocks of marine organisms calls for immediate action, the Commission may, in addition to or by way of derogation from this Regulation, adopt any measures necessary in accordance with the procedure referred to in Article 48.

2 Where the conservation of certain species or fishing grounds is seriously threatened, and where any delay would result in damage which would be difficult to repair, a Member State may take appropriate non-discriminatory conservation measures in respect of the waters under its jurisdiction.

3 The measures referred to in paragraph 2, together with an explanatory memorandum, shall be communicated to the Commission and the other Member States as soon as they are adopted.

Within 10 working days of receipt of such notification, the Commission shall confirm such measures, or require their cancellation or amendment. The Commission's decision shall be immediately notified to the Member States.

Member States may refer the Commission's decision to the Council within 10 working days of receiving this notification.

The Council, acting by a qualified majority, may adopt a different decision within one month.



[<sup>F7</sup>1 Member States may take measures for the conservation and management of stocks:

- a in the case of strictly local stocks which are of interest solely to the Member State concerned; or
- b in the form of conditions or detailed arrangements designed to limit catches by technical measures:
  - (i) supplementing those laid down in the Community legislation on fisheries; or
  - (ii) going beyond the minimum requirements laid down in the said legislation;

provided that such measures apply solely to fishing vessels flying the flag of the Member State concerned and registered in the Community or, in the case of fishing activities which are not conducted by a fishing vessel, to persons established in the Member State concerned.]

2 The Commission shall be informed, in time for it to present its observations, of any plans to introduce or amend national technical measures.

If the Commission so requests within one month of such notification, the Member State concerned shall suspend the entry into force of the measures planned until three months have elapsed from the date of the said notification, so that the Commission can decide within that period whether the measures in question comply with the provisions of paragraph 1.

Where the Commission finds, by a decision which it shall communicate to all Member States, that a planned measure does not comply with the provisions of paragraph 1, the Member State concerned may not bring it into force without making the necessary amendments thereto.

The Member State concerned shall immediately inform the other Member States and the Commission of the measures adopted, having made any amendments which may be necessary.

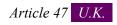
3 Member States shall provide the Commission, on request, with all particulars necessary to assess whether their national technical measures comply with the provisions of paragraph 1.

4 At the initiative of the Commission, or at the request of any Member State, the question of whether a national technical measure applied by a Member State complies with paragraph 1 of this Article may be the subject of a decision taken in accordance with the procedure laid down in Article 48. Should such a decision be taken, the third and fourth subparagraphs of paragraph 2 shall apply.

5 Measures relating to fishing from the shore shall be communicated by the Member State concerned to the Commission for information purposes only.

#### **Textual Amendments**

**F7** Substituted by Council Regulation (EC) No 1298/2000 of 8 June 2000 amending for the fifth time Regulation (EC) No 850/98 for the conservation of fishery resources through technical measures for the protection of juveniles of marine organisms.



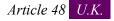
1 At the latest one year after the date of entry into force of this Regulation, the Council shall decide, on the basis of a proposal from the Commission, on the establishment of rules for the use of mesh size combinations to be applied on the date of application of this Regulation.

At the latest three years after the date of application of this Regulation, the Council shall decide, on the basis of a proposal from the Commission, on revisions and amendments to the conditions laid out in Annexes I to XI, to be applied within one year after that decision.

2 During the years 1998, 1999 and 2000 the Member States when applying for funding by the Commission for experimental projects shall give priority to experimental projects that are concerned with the utility of square-meshed panels or other devices for increasing the selectivity of towed gears. The Commission, in assessing experimental projects for funding, shall give priority to such projects.

The Commission shall report, and at the same time submit appropriate proposals, on the findings of the said experimental projects to the Council at the latest four years after the date of adoption of this Regulation.

The Council shall decide on these proposals at the latest one year after the date of submission.



Detailed rules for the implementation of this Regulation shall be adopted in accordance with the procedure laid down in Article 18 of Regulation (EEC) No 3760/92. These rules may include, *inter alia*:

- technical rules for the determination of twine thickness,
- technical rules for the determination of mesh size,
- rules for sampling,
- lists and technical descriptions of devices that may be attached to nets,
- technical rules for measuring engine power,
- technical rules relating to square-meshed netting,
- technical rules relating to netting materials,
- amendments to rules for the use of mesh size combinations.

# Article 49 U.K.

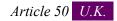
The following Articles of, and Annexes to, Regulation (EC) No 894/97 shall be repealed as from 1 January 2000:

- Articles 1 to 10,
- Articles 12 to 17,

— Annexes I to VII.

References to the said Regulation shall be construed as references to this Regulation and shall be read in accordance with the correlation table set out in Annex XV.

The scientific names of marine organisms specifically mentioned in this Regulation are set out in Annex XIV.



This Regulation shall enter into force on the seventh day following its publication in the *Official Journal of the European Communities*.

It shall apply from 1 January 2000, with the exception of Article 32(3) and Article 47, which shall apply from the date of entry into force of this Regulation.

This Regulation shall be binding in its entirety and directly applicable in all Member States.

# ANNEX I U.K.

# TOWED GEARS: Regions 1 and 2, except Skagerrak and Kattegat

# MESH SIZE RANGES, TARGET SPECIES, AND REQUIRED CATCH PERCENTAGES APPLICABLE TO THE USE OF A SINGLE MESH SIZE RANGE

Target	Mesh	size range	(millimetre	s)					
species	< 16	16 to 31	32 to :		55 to 69	70 to 79	80 to	99	≥ 100
			ntage of tar	get spec	ies				
	95	90/60 <sup>ce</sup> 60	) 30	90/60 <sup>d</sup>	90	35	30	70 <sup>f</sup>	None
Sand eels (Ammodytidae)	×	×		×		×	×	×	×
Sand eels <i>(Ammodytidae)</i>	ь	×		×		×	×	×	×
Norway pout (Trisopterus esmarkii)		×		×		×	×	×	×
Smelt (Atherina spp. and Osmerus spp.)		×		×		×	×	×	×
Poor cod (Trisopterus minutus)		×		×		×	×	×	×
Silvery cod (Gadus argenteus)		×		×		×	×	×	×
Red bandfish <i>(Cepolidae)</i>		×		×		×	×	×	×
Sprat (Sprattus sprattus)		×		×		×	×	×	×
Eel (Anguilla anguilla)		×		×		×	×	×	×

Anchovy (Engraulis encrasicholi	ıs)	×			×		×	×	×	×
Blue whiting (Micromesis poutassou)	tius	×			×		×	×	×	×
Argentines (Argentinida	ie)	×			×		×	×	×	×
Sardine (Sardina pilchardus)		×			×		×	×	×	×
Shrimps/ Common prawns (Pandalus montagui, Crangon spp., Palaemon spp.)			×	×	×		×	×	×	×
Macker∉ (Scomber spp.)					×	×	×	×	×	×
Horse mackerel <i>(Trachurus</i> spp.)					×		×	×	×	×
Herring (Clupea harengus)					×		×	×	×	×
Squids # (Loliginidae Ommastrept					×		×	×	×	×
Garfish# <i>(Belone</i> spp.)					×		×	×	×	×
Bib # (Trisopterus luscus)					×		×	×	×	×
Prawns # (Pandalus spp., Parapenaeu longirostris)				×			×	×	×	×

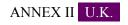
Conger # ÿ (Conger conger)				×	×	×	×
Weeve <b>r</b> # ÿ <i>(Trachinidae)</i>				×	×	×	×
Gurnardis (Triglidae)				×	×	×	×
Octopus# ÿ (Octopus vulgaris)				×	×	×	×
Squat # ÿ lobsters (Galatheidae)				×	×	×	×
Norway# ÿ lobster (Nephrops norvegicus)				×	×	×	×
Sole # ÿ (Solea vulgaris)						×	×
Plaice # ÿ (Pleuronectes platessa)						×	×
Hake # ÿ (Merluccius merluccius)						×	×
Megrim# ÿ <i>(Lepidorhombu</i> spp.)	us					×	×
Whiting# ÿ (Merlangius merlangus)						×	×
Brill # ÿ (Scophthalmus rhombus)						×	×
Pollack # ÿ (Pollachius pollachius)						×	×
Dab # ÿ (Limanda limanda)						×	×
Cuttlefi <b>s</b> hÿ (Sepia officinalis)						×	×

Sea bass (Dicen labrax	# ÿ htrarchus					×	×
Flound (Platic flesus)	chthys					×	×
Lemor sole (Micro kitt)	n # ÿ ostomus					×	×
Dogfis (Scylic	sh# ÿ orhinidæ	)				×	×
Witch (Glypt cynogl	ocephalı	IS				×	×
John Dory (Zeus faber)	# ÿ					×	×
Queen scallop (Chlan opercu	nys					×	×
Varieg scallop (Chlan varia)	0					×	×
Red mullet <i>(Mullie</i> )						×	×
Grey mullet <i>(Mugil</i>						×	×
spp.,	di#1ÿ nia vrhynchu ocephali					×	×
	iuridae)					×	×
Angler (Lophi	rs# ÿ iidae)					×	×

Skate and rays <i>(Raji</i>	2									×	×
Sea brear <i>(Spar</i>	# ÿ ns ridae)									×	×
Turb (Pset maxi										×	×
All other marin organ											×
	<sup>F8</sup> In the North xcept Skager			31 October	r, and durir	ig the whol	e of the ye	ar in the re	mainder of	Regions 1	and 2,
b II	n the North S	ea, from 1 M	November 1	to the last c	lay of Febr	uary.					
с Т 	<ul> <li>at least 6</li> </ul>	ned on boa 0 % of any 0 % of any than 15 % o	mixture of one of the	two or mo target spec	ies and no	more than			f cod, hadd	ock, and sa	ithe and
d T 	<ul> <li>at least 6</li> </ul>	ned on boa 0 % of any 0 % of any than 15 % o	mixture of one of the	two or mo target spec	ies and no	more than			f cod, hadd	ock, and sa	ithe and
e P	rovisions reg	arding limit	tations on c	atches of h	erring whi	ch may be	retained or	board who	en taken w	ith nets of	16 to

31 mm mesh size are stipulated in Community legislation fixing, for certain fish stocks and groups of fish stocks, total allowable catches and certain conditions under which they may be fished.

f [<sup>F8</sup>During the first year following the date of application of this Regulation a minimum percentage of target species of 50 % shall pertain with respect to catches taken in Region 2 with the exception of the North Sea, ICES Division Vb and subarea VI north of latitude 56°N.]



TOWED GEAR: Region 3, except ICES Division IXa east of longitude 7º 23' 48" W

# MESH SIZE RANGES, TARGET SPECIES AND REQUIRED CATCH PERCENTAGES APPLICABLE TO THE USE OF A SINGLE MESH SIZE RANGE

Target species	Mesh size range (millimetres)												
	16 to 31	1	32 to 54		55 to 5	9	60 to 69	≥70					
	Minimum percentage of target species												
	50 %	90 %	90 %	90 %	30 %	70 %	70 %	None					
Sand eels		×		×		×	×	×					
(Ammody	tidae)												

Norway pout (Trisopter esmarkii)	rus	×		×		×	×	×
Sprat (Sprattus sprattus)		×		×		×	×	×
Eel (Anguilla anguilla)		×		×		×	×	×
Anchovy (Engrauli encrasico		×		×		×	×	×
Smelt (Atherinal spp. and Osmerus spp.)		×		×		×	×	×
Poor cod (Trisopter minutus)	rus	×		×		×	×	×
Silvery cod (Gadus argenteus	)	×		×		×	×	×
Red bandfish (Cepolida	ne)	×		×		×	×	×
Sardine (Sardina pilchardu	s)	×		×		×	×	×
Swimmin crab (Polybius henslowi)				×		×	×	×
Shrimps (Pandalu. mantagui Crangon spp., Palaemon spp.)	2		×	×	×	×	×	×
Mackerel (Scomber spp.)				×		×	×	×

Horse mackerel <i>(Trachurt</i> spp.)			×		×	×	×
Herring (Clupea harengus)	)		×		×	×	×
Blue whiting (Microme poutasson			×		×	×	×
Argentine (Argentin			×		×	×	×
Squids (Loliginia Ommastr			×		×	×	×
Garfish <i>(Belone</i> spp.)			×		×	×	×
Pouting (Trisopter spp.)	rus		×		×	×	×
Wedge sole (Dicologo cuneata)	oglossa		×		×	×	×
Prawns (Pandalu spp.)	S	×		×	×	×	×
Breams (Bramida Berycidae					×	×	×
Conger (Conger conger)					×	×	×
Sea breams (Sparidae except Spondylic cantharus	osoma				×	×	×
Rockfish (Scorpae)					×	×	×
Sole (Microch	irus				×	×	×

azevia, Microchirus variegatuş)					
Forkbeard (Phycis spp.)				×	×
Weevers (Trachinidae)			×	×	×
Gurnards (Triglidae)			×	×	×
Picarels (Centracanthidae)			×	×	×
Octopus (Octopus vulgaris, Eledone cirrosa)			×	×	×
Wrasses (Labridae)			×	×	×
Shrimps (Aristeus antennatus, Aristaeomorpha foliacea, Parapenaeus longirostris)		×		×	×
Cuttlefish (Sepia officinalis)				×	×
Grenadiers (Malacocephalus spp., Nezumia spp., Trachyrhynchus spp.)				×	×
Dogfish (Scyliorhinidae)			S	×	×
Common mora (Mora moro)				×	×
Squat lobsters (Galatheidae)				×	×

John Dory (Zeus faber)				×	×
Red mullets <i>(Mullidae</i> )	)			×	×
All other marine organisms	5				×

# ANNEX III U.K.

# TOWED GEARS: ICES Division IXa east of longitude 7° 23' 48" W

# MESH SIZE RANGES, TARGET SPECIES AND REQUIRED CATCH PERCENTAGES APPLICABLE TO THE USE OF A SINGLE MESH SIZE RANGE

Target species	Mesh size range (millimetres)					
	40 to 54	≥ 55				
	Minimum percent	age of target species				
	60 % <sup>a</sup>	None				
Grey mullets (Mugilidae)	×	×				
Sea breams (Sparidae)	×	×				
Red mullets (Mullidae)	×	×				
Gurnards (Triglidae)	×	×				
Weevers (Trachinidae)	×	×				
Wrasses (Labridae)	×	×				
Forkbeard (Phycis spp.)	×	×				
Wedge sole (Dicologoglossa cuneata)	×	×				
Spotted flounder (Citharus linguatula)	×	×				
Conger (Conger conger)	×	×				
Mantis shrimp (Squilla mantis)	×	×				
Shrimps (Parapenaeus longirostris, Pandalus spp.)	×	×				

**a** Quantities of any mixture of the other species mentioned in Annex XII retained on board may not exceed 10 % by weight of the total catch retained on board.

Squids (Ommastrephidae, Loliginidae Alloteuthis spp.)	×	×
Octopus (Octopus vulgaris)	×	×
Cuttlefish (Sepia spp.)	×	×
Mackerel (Scomber spp.)	×	×
Horse mackerel <i>(Trachurus</i> spp.)	×	×
Blue whiting (Micromesistius poutassou)	×	×
Eel (Anguilla anguilla)	×	×
Smelt (Atherina spp., Osmerus spp.)	×	×
Garfish (Belone spp.)	×	×
All other marine organisms		×

**a** Quantities of any mixture of the other species mentioned in Annex XII retained on board may not exceed 10 % by weight of the total catch retained on board.

# [<sup>F8</sup>ANNEX IV U.K.

## TOWED GEARS: - Skagerrak and Kattegat

## MESH SIZE RANGES, TARGET SPECIES AND REQUIRED CATCH PERCENTAGES APPLICABLE TO THE USE OF A SINGLE MESH SIZE RANGE

Species	Mesh s	Mesh size range (millimetres)								
	< 16	16-31		32-69		70-89		≥90		
	Minim	Minimum percentage of target species								
50 %	50 %	50 %	20 %	50 %	20 %	50 %	30 %	none		
Sand eels	×	×	×	×	×	×	×	×		
(Ammody	tidae)°									
Sand eels		×		×	×	×	×	×		
(Ammody	tidae) <sup>d</sup>									
Norway pout		×		×	×	×	×	×		
(Trisopter esmarkii)										
a Only w	ithin four mi	les from the ba	selines.							
<b>b</b> Outside	four miles f	rom the baselin	nes.							
c From 1	March to 31	October in Sk	agerrak and fro	om 1 March to	31 July in Kat	tegat.				

d From 1 November to the last day of February in Skagerrak and from 1 August to the last day of February in Kattegat.]

Blue whiting ( <i>Micromesisti</i> poutassou)	ius		×	×	×	×	×
Greater weever ( <i>Trachinus</i> <i>draco</i> ) <sup>a</sup>	×		×	×	×	×	×
Molluscs (except <i>Sepia</i> ) <sup>a</sup>	×		×	×	×	×	×
Garfish (Belone belone) <sup>a</sup>	×		×	×	×	×	×
Gray gurnard ( <i>Eutrigla</i> gurnardus) <sup>a</sup>	×		×	×	×	×	×
Argentine (Argentina spp.)	×		×	×	×	×	×
Sprat (Sprattus sprattus)	×		×	×	×	×	×
Eel (Anguilla anguilla)		×	×	×	×	×	×
Common shrimp/ Baltic shrimp (Crangon spp., Palaemon adspersus) <sup>b</sup>		×	×	×	×	×	×
Mackerel (Scomber spp.)			×		×	×	×
Horse mackerel			×		×	×	×
	four miles from the bas						
<b>b</b> Outside four	miles from the baseline	es.					

c From 1 March to 31 October in Skagerrak and from 1 March to 31 July in Kattegat.

d From 1 November to the last day of February in Skagerrak and from 1 August to the last day of February in Kattegat.]

·	1	1	1	1	1	I	1
(Trachurus spp.)							
Herring (Clupea harengus)			×		×	×	×
Northern shrimp ( <i>Pandalus</i> <i>borealis</i> )				×	×	×	×
Common shrimp (Crangon spp., Palaemon adspersus) <sup>a</sup>				×	×	×	×
Whiting (Merlangius merlangus)						×	×
Norway lobster ( <i>Nephrops</i> norvegicus)						×	×
All other marine organisms							×
a Only within four mil	es from the base	elines.					
<b>b</b> Outside four miles fr	om the baseline	es.					
c From 1 March to 31	October in Skag	gerrak and fron	n 1 March to 3	1 July in Katte	egat.		
d From 1 November to	the last day of	February in Sk	agerrak and fr	om 1 August t	o the last day o	f February in 1	Kattegat 1

d From 1 November to the last day of February in Skagerrak and from 1 August to the last day of February in Kattegat.]

# ANNEX V U.K.

# TOWED GEARS: Regions 4, 5 and 6

## А.

## **REGIONS 4 AND 5**

Specie	Mesh size range (millimetres)					
	20 to 39	40 to 64	≥65			
	Minimum percentage of target species					
	50 %	80 %	None			
Bogue (Boops boops)	*	*	*			

Sardine (Sardina pilchardus)	*	*	*
Mackerel (Scomber spp.)		*	*
Horse mackerel (Trachurus spp.)		*	*
All other marine organisms			*

# Β.

# **REGION 6**

Species	Mesh size range (millimetres)				
	45 to 50	≥100			
	Minimum percentage of target species				
	30 %	None			
Shrimps (Penaeus subtilis, Penaeus brasiliensis, Xiphopenaeus kroyeri)	*	*			
All other marine organisms		*			

# [<sup>F2</sup>ANNEX VI U.K.

# FIXED GEARS: REGIONS 1 AND 2

Species	Mesh					
	10-30	50-70	90-99	100-119	120-219	≥ 220 mm
	mm	mm	mm	mm	mm	
Sardine	*	*	*	*	*	*
(Sardina						
_pilchardus)						
Eel	*	*	*	*	*	*
(Anguilla						
anguilla)						
Sprat	*	*	*	*	*	*
(Sprattus						
sprattus)						
Horse		*	*	*	*	*
mackerel						
a Applicable	only in ICES Divi	sions VIId and IIIa	and in the North S	Sea.		
<b>b</b> In ICES div	In ICES division VIIe the minimum size shall be 90 mm.					
c In ICES div	In ICES divisions VIId and VIIe the minimum size shall be 110 mm.					
			Sub-areas VI and cen with a minimu			of 30 % of the

( <b>T</b>	-1	1	I	I	I	1
(Trachurus						
spp.)						
Herring <i>(Clupea</i>		*	*	*	*	*
(Ciupea harengus)						
Mackerel		*	*	*	*	*
(Scomber						
spp.)						
Red		*	*	*	*	*
mullets						
(Mullidae)						
Garfish		*	*	*	*	*
(Belone						
spp.)						
Sea bass	7		*	*	*	*
(Dicentraro	cnus					
<i>labrax)</i> Grey			*	*	*	*
mullets			· •	· ~	~	· T
(Mugilidae						
Lesser			*	*	*	*
spotted						
dogfish						
(Scyliorhin	us					
canicula)						
Dab			*a	*	*	*
(Limanda						
limanda)						
Haddock	144 144 1 4 5			*	*	*
(Melanogra aeglefinus)						
Whiting			*a	*	*	*
(Merlangiu	IS		**			
merlangus)						
Flounder			*a	*	*	*
(Platichthy	s					
flesus)						
Sole			*a	*	*	*
(Solea						
vulgaris)						
Plaice				*	*	*
(Pleuronec	tes					
platessa)						
	only in ICES Divis			ea.		
b In ICES div	vision VIIe the min	imum size shall be	90 mm.			
c In ICES div	visions VIId and VI	Ie the minimum si	ze shall be 110 mn	ı.		
d Catabaa af	Catches of anglerfich (Laphius can) taken ICES Sub grass VI and VII and ratained on board in excess of 30 % of the					

**d** Catches of anglerfish (*Lophius* spp.) taken ICES Sub-areas VI and VII and retained on board in excess of 30 % of the total catch on board from those areas must be taken with a minimum mesh size of 250 mm or greater.]

Cuttlefish				*	*	*
(Sepia						
officinalis)						
Cod					*	*
(Gadus						
morhua)						
Pollack					*	*
(Pollachius						
pollachius) <sup>c</sup>						
Ling					*	*
(Molva					-	
molva)						
Saithe					*	*
(Pollachius					•	
virens)						
Hake					*	*
<i>(Merluccius</i> )						
merluccius) <sup>e</sup>						
/						
Picked					*	*
dogfish						
(Squalus						
acanthias)						
Greater					*	*
spotted						
dogfish						
(Scyliorhinus						
stellaris)						
Megrim					*	*
(Lepidorhombi	lS					
spp.)						
Lumpsucker					*	*
(Cyclopterus						
lumpus)						
All other						*d
marine						
organisms						
<b>a</b> Applicable only	in ICES Division	ns VIId and IIIa	and in the North S	ea.		
<b>b</b> In ICES division	VIIe the minim	um size shall be	90 mm.			

c In ICES divisions VIId and VIIe the minimum size shall be 110 mm.

**d** Catches of anglerfish (*Lophius* spp.) taken ICES Sub-areas VI and VII and retained on board in excess of 30 % of the total catch on board from those areas must be taken with a minimum mesh size of 250 mm or greater.]

# ANNEX VII U.K.

# FIXED GEARS: Region 3

Mesh sizeSpecies	< 40 mm	40 to 49	50 to 59	60 to 79	80 to 99	≥ 100 mm
		mm	mm	mm	mm	
Sardine	×	×	×	×	×	×
(Sardina						
<i>pilchardus)</i>						
Shrimps	×	×	×	×	×	×
(Palaemon						
spp.)						
Rainbow	×	×	×	×	×	×
wrasse (Coris						
julis)						
Bogue	×	×	×	×	×	×
(Boops						
boops)						
Shrimps (December 2017)		×	×	×	×	×
(Penaeus						
spp.)						
Mantis		×	×	×	×	×
shrimps (Sauilla						
(Squilla mantis)						
Red						
mullets		×	×	×	×	×
(Mullidae)						
Wedge						
sole		×	×	×	×	×
sole (Dicologogl	0554					
(Dicologogi cuneata)	0550					
Wrasses						
(Labridae)		×	×	×	×	×
Horse						
mackerel			×	×	×	×
(Trachurus						
( <i>Tracharus</i> spp.)						
Mackerel						
(Scomber			×	×	×	×
(Scomber spp.)						
spp./ Bib						
ыю (Trisopterus	7		×	×	×	×
(1risopierus luscus)						
iuscusj						

**a** In ICES Divisions VIIIc and IX the minimum mesh size will be 60 mm. However, with effect from 31 December 1999, the minimum mesh size wull be 80 to 90 mm.

**b** Catches of anglerfish (*Lophius* spp.) and retained on board in excess of 30 % of the total catch on board must be taken with minimum mes size of 220 mm or greater.

Cuttlefish (Sepia officinalis)		×	×	×	×
Gurnards (Triglidae)		×	×	×	×
Sea breams (Sparidae)			×	×	×
(Sparaae) Rockfish (Scorpaenidae)			×	×	×
Eyed sole (Microchirus acevia)			×	×	×
Shortfinned squids (Ommatostrephidae	,		×	×	×
Conger (Conger conger)	,		×	×	×
Forkbeard (Phycis spp.)			×	×	×
Brill (Scophtalmus			×	×	×
rhombus) Weevers (Trachinidae)			×	×	×
Picarels (Centracanthidae)			×	×	×
Sea bass (Dicentrarchus labrax)				×	×
Whiting (Merlangius merlangus)				×	×
Turbot (Psetta maxima)				×	×
Pollack (Pollachius pollachius)				×	×
Flounders (Pleuronectidae)				×	×
Sole (Solea vulgaris)ª					×
	1	1	1	1	

a In ICES Divisions VIIIc and IX the minimum mesh size will be 60 mm. However, with effect from 31 December 1999, the minimum mesh size wull be 80 to 90 mm.

**b** Catches of anglerfish (*Lophius* spp.) and retained on board in excess of 30 % of the total catch on board must be taken with minimum mes size of 220 mm or greater.

	ake <i>Ierluccius</i>	7					×
`	erluccius)						
	ll other						×
	arine •ganisms <sup>b</sup>						
	0						
a	a In ICES Divisions VIIIc and IX the minimum mesh size will be 60 mm. However, with effect from 31 December 1999, the minimum mesh size wull be 80 to 90 mm.						
h	Catches of anglerfish (Lonking spn) and rate and on board in average of $30.\%$ of the total catch on board must be taken						

**b** Catches of anglerfish (*Lophius* spp.) and retained on board in excess of 30 % of the total catch on board must be taken with minimum mes size of 220 mm or greater.



Permitted combinations of mesh size ranges for Regions 1 and 2, except Skagerrak and Kattegat

Millimetres
< 16 + 16 to 31
16 to 31 + 32 to 54
16 to 31 + 70 to 79
16 to 31 + 80 to 99
$16 \text{ to } 31 + \ge 100$
32 to 54 + 70 to 79
32 to 54 + 80 to 99
$32 \text{ to } 54 + \ge 100$
70 to 79 + 80 to 99
70 to $79 + \ge 100$
80 to 99 + $\geq$ 100

# ANNEX IX U.K.

Permitted combinations of mesh size ranges for Region 3, except ICES Division IXa east of longitude 7° 23' 48" W

Millimetres	
6 to 31 + 32 to 54	
6 to $31 + \ge 70$	
$22 \text{ to } 54 + \ge 70$	
$55 \text{ to } 59 + \ge 70$	

 $[^{F8}60-69 + \ge 70]$ 



# A.CONDITIONS FOR USE OF CERTAIN COMBINATIONS OF MESH SIZE IN REGIONS 1 AND 2, EXCEPT SKAGERRAK AND KATTEGAT

[<sup>F2</sup>]. Mesh size combination: 16 to 31 mm  $+ \ge 100$  mm U.K.

The catch retained on board shall consist of at least 20 % of any mixture of shrimps and common prawns (*Pandalus montagui, Crangon* spp. and *Palaemon* spp.).]

2. Mesh size combination: 32 to 54 mm + > = 100 mm U.K.

The catch retained on board or landed shall consist of at least 20 % of any mixture of shrimps and prawns (*Crangon* spp., *Pandalus* spp., *Palaemon* spp., *Parapenaeus longirostris*);

or

the catch retained on board or landed shall consist of at least 50 % of any mixture of those marine organisms indicated in Annex I as the target species for mesh sizes between 32 and 54 mm, with the exception of shrimps and prawns (*Crangon* spp., *Pandalus* spp., *Palaemon* spp., *Parapenaeus longirostris*) and of no more than 15 % of any mixture of the species marked in Annex I with the symbol 'y'.

3. Mesh size combination: 70 to 79 mm + > = 100 mm U.K.

The catch retained on board or landed shall consist of at least 10 % of any mixture of those marine organisms indicated in Annex I as the target species for mesh sizes between 70 and 79 mm.

[<sup>F2</sup>4. Mesh size combination: 80 to 99 mm  $+ \ge 100$  mm U.K.

The catch retained on board shall consist of at least 45 % of any mixture of those marine organisms indicated in Annex I as the target species for mesh sizes between 80 and 99 mm.]

# B. CONDITIONS FOR USE OF CERTAIN COMBINATIONS OF MESH SIZE IN SKAGERRAK AND KATTEGAT U.K.

Mesh size combination < = 89 mm + > = 90 mm

The catch retained on board or landed shall consist of at least 10 % of any mixture of those marine organisms indicated in Annex IV as the target species for mesh sizes between 70 and 89 mm.]

[<sup>F1</sup>ANNEX XI U.K.

A.CONDITIONS FOR USE OF CERTAIN COMBINATIONS OF MESH SIZE IN REGION 3, EXCEPT ICES DIVISION IXa EAST OF LONGITUDE 7° 23' 48" W

1. Mesh size combination: 16 to 31 mm + > = 70 mm U.K.

<b>Status:</b> Point in time view as at 05/10/2005.	
Changes to legislation: There are currently no known outstanding effects for the	
Council Regulation (EC) No 850/98 (repealed). (See end of Document for details)	

The catch retained on board or landed shall consist of at least 40 % of any mixture of shrimps (*Pandalus montagui*, *Crangon* spp. and *Palaemon* spp.) and swimming crab;

## or

The catch retained on board or landed shall consist of at least 70 % of any mixture of those marine organisms indicated in Annex II as the target species for mesh sizes between 16 and 31 mm, with the exception of shrimps (*Pandalus montagui*, *Crangon* spp. and *Palaemon* spp.) and swimming crab.

2. Mesh size combination: 32 to 54 mm + > = 70 mm U.K.

The catch retained on board or landed shall consist of at least 70 % of any mixture of those marine organisms indicated in Annex II as the target species for mesh sizes between 32 and 54 mm, with the exception of shrimps and prawns (*Pandalus* spp., *Crangon* spp. and *Palaermon* spp.).

3. Mesh size combination: 55-59 mm + > = 70 mm U.K.

The catch retained on board or landed shall consist of at least 20 % of any mixture of shrimps and prawns (*Pandalus* spp., *Crangon* spp., *Palaemon* spp., *Aristeus antennatus*, *Aristaeomorpha foliacea*, *Parapenaeus longirostris*);

or

The catch retained on board or landed shall consist of at least 60 % of any mixture of those marine organisms indicated in Annex II as the target species for mesh sizes between 55 and 59 mm, with the exception of shrimps and prawns (*Pandalus* spp., *Crangon* spp., *Palaemon* spp., *Aristeus antennatus*, *Aristaeomorpha foliacea*, *Parapenaeus longirostris*).

4. Mesh size combination: 60 to 69 mm + > = 70 mm U.K.

The catch retained on board or landed shall consist of at least 60 % of any mixture of those marine organisms indicated in Annex II as the target species for mesh sizes between 60 and 69 mm.

# B. CONDITIONS FOR USE OF CERTAIN COMBINATIONS OF MESH SIZE IN ICES DIVISION IXa EAST OF LONGITUDE 7° 23′ 48″ W U.K.

Mesh size combination 40-54mm + > = 55 mm

The catch retained on board or landed shall consist of at least 50 % of any mixture of those marine organisms indicated in Annex III as the target species for mesh sizes between 40 and 54 mm.]

# ANNEX XII U.K.

# MINIMUM SIZES

Species	Minimum size				
	Regions 1 to 5, except Skagerrak/Kattegat	Skagerrak/Kattegat			
Cod (Gadus morhua)	35 cm	30 cm			

Haddock (Melanogrammus aeglefinus)	30 cm	27 cm
Saithe (Pollachius virens)	35 cm	30 cm
Pollack (Pollachius pollachius)	30 cm	
Hake (Merluccius merluccius)	27 cm	30 cm
Megrim (Lepidorhombus spp.)	20 cm	25 cm
Sole (Solea spp.)	24 cm	24 cm
Plaice (Pleuronectes platessa)	[ <sup>F2</sup> 27 cm]	27 cm
Whiting (Merlangius merlangus)	27 cm	23 cm
Ling (Molva molva)	63 cm	—
Blue ling (Molva dipterygia)	70 cm	—
Bass (Dicentrarchus labrax)	36 cm	—
Norway lobster <i>(Nephrops norvegicus)</i> <sup>0</sup> Norway lobster tails		130 (40) mm <sup>0</sup>
[ <sup>F8</sup> Mackerel (Scomber spp.)		20 cm <sup>0</sup>
Herring (Clupea harengus)	20 cm	18 cm
[ <sup>F8</sup> Horse mackerel <i>(Trachurus</i> spp.)]	15 cm <sup>0</sup>	15 cm
Sardine (Sardina pilchardus)	11 cm	—
Lobster (Homarus gammarus)	85 mm <sup>0</sup>	220 (78) mm <sup>0</sup>
Spinous spider crab (Maia squinado)	120 mm	
Queen scallop (Chlamys spp.)	40 mm	—
Grooved carpetshell (Ruditapes decussatus)	40 mm	—
[ <sup>F7</sup> Carpetshell (Venerupis pullastra)]	[ <sup>F7</sup> 38 mm]	
Short-necked clam (Ruditapes philippinarum)	40 mm	_
Clam (Venus verrucosa)	40 mm	—
[ <sup>F7</sup> Hard clam ( <i>Callista chione</i> )	6 cm	1

[ <sup>F7</sup> Razor clam (Ensis spp)	Razor clam (Ensis spp)10 cm		1	
[ <sup>F2</sup> Surf clams (Spisula solida)]	25 mm			
Donax clams (Donax spp.)	25 mm			
[ <sup>F10</sup> Bean solen ( <i>Pharus legumen</i> )	65 mm		]	
Whelk (Buccinum undatum)	45 mm			
Octopus (Octopus vulgaris)	750 grammes			
ſ <sup>F6</sup>				
F6	_			
Crawfish (Palinurus spp.)	[ <sup>F2</sup> 95 mm]			
[ <sup>F10</sup> Deepwater rose shrimp ( <i>Parapenaeus longirostirs</i> )	22 mm (carapa	ace length)	]	
Species		Minimum Size; Regions 1 to 5, except Skagerrak/Kattegat		
Norway lobster (Nephrops not	rvegicus)	Whole area, except Region 3 and ICES VIa, VIIa: total length 85 mm, carapace length 25 mm		
		ICES VIa, VIIa; Region 3: total length 70 mm, carapace length 20 mm		
Norway lobster tails		Whole area, except Region 3 and ICES VIa, VIIa: 46 mm		
		ICES VIa, VIIa; Regione 3: 37 mm		
Mackerel (Scomber spp.)]		Whole area, except North Sea: 20 cm		
		North Sea: 30 cm		
Anchovy (Engraulis encrasico	olus)	Whole area, except ICES IXa east of longitude 7° 23′ 48″ W: 12 cm		
		ICES IXa east of longitude 7° 23′ 48″ W: 10 cm		
Edible crab (Cancer pagarus)		Regions 1 and 2 north of 56° N: 140 mm		
a Total lenght (carapace length).				
<b>b</b> 30 cm for industrial purposes only				
c With effect from 1 January 2002 a c	carapace length of 87 r	nm shall apply.		
d [ <sup>F6</sup>				
e <sup>F6</sup> ]				
<b>f</b> [ <sup>F4</sup> No minimum size will apply to h and under the sovereignty or jurisdi		urus picturatus) caugh	t in waters adjacent to the Azores islands	

Region 2 south of 56° N, except ICES Divisions VIId, e, f, and ICES Divisions IVb, c: 130 mm
[ <sup>F2</sup> ICES Divisions IVb, c south of 56 °N: 130 mm, except for an area limited by a point at 53°28′22″ N, 0°09′24″ E, on the coast of England, a straight line joining this point with 53°28′22″ N, 0°22′24″ E, the 6 mile boundary of the United Kingdom, and a straight line connecting a point at 51°54′06″ N, 1°30′30″ E, with a point on the coast of England at 51°55′48″ N, 1°17′00″ E, where the minimum landing size shall be 115 mm]
ICES Divisions VIId, e, f: 140 mm
Region 3: 130 mm
Whole area, except ICES VIIa north of 52° 30' N VIId: 100 mm
ICES VIIa north of 52° 30′ N, [ <sup>X1</sup> VIId: 110 mm]

**b** 30 cm for industrial purposes only

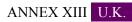
c With effect from 1 January 2002 a carapace length of 87 mm shall apply.

- d [<sup>F6</sup>
- e <sup>F6</sup>]

**f** [<sup>F4</sup>No minimum size will apply to horse mackerel (*Trachurus picturatus*) caught in waters adjacent to the Azores islands and under the sovereignty or jurisdiction of Portugal.]

## **Editorial Information**

X1 Substituted by Corrigendum to Commission Regulation (EC) No 707/98 of 30 March 1998 amending Regulation (EEC) No 3846/87 establishing an agricultural product nomenclature for export refunds (Official Journal of the European Communities L 98 of 31 March 1998).



# MEASUREMENT OF THE SIZE OF A MARINE ORGANISM

- 1. The size of any fish shall be measured, as shown in Figure 1, from the tip of the snout to the end of the tail fin.
- 2. The size of a Norway lobster shall be measured as shown in Figure 2:
- as the length of the carapace, parallel to the midline, from the back of either eye socket to the distal edge of the carapace, and/or,

<i>Status:</i> Point in time view as at 05/10/2005.		
Changes to legislation: There are currently no known outstanding effects for the		
Council Regulation (EC) No 850/98 (repealed). (See end of Document for details)		

- as the total length, from the tip of the rostrum to the rear end of the telson, not including the setae, and/or,
- in the case of detached Norway lobster tails: from the front edge of the first tail segment present to the rear end of the telson, not including the setae. The tail shall be measured flat, unstretched and on the dorsal side.
- 3. The size of a lobster[<sup>F3</sup> or crawfish] from Regions 1 to 5 except Skagerrak/Kattegat shall be measured as shown in Figure 3, as the length of the carapace, parallel to the midline, from the back of either eye socket to the distal edge of the carapace.
- 4. The size of a lobster from Skagerrak or Kattegat shall be measured as shown in Figure 3:
- as the length of the carapace, parallel to the midline, from the back of either eye socket to the distal edge of the carapace, and/or,
- as the total length, from the tip of the rostrum to the rear end of the telson, not including the setae.

[<sup>F8</sup>5.

- (a) The size of a spinous spider crab shall be measured, as shown in Figure 4A, as the length of the carapace, along the midline, from the edge of the carapace between the rostrums to the posterior edge of the carapace.
- (b) The size of an edible crab shall be measured, as shown in Figure 4B as the maximum width of the carapace measured perpendicular to the antero-posterior midline of the carapace.]
- 6. The size of any bivalve mollusc shall be measured as shown in Figure 5, across the longest part of the shell.
- 7. The size of a whelk shall be measured as shown in Figure 6 as the length of the shell.
- $I^{F4}8$ . The size of a crawfish shall be measured as shown in Figure 7 as the length of the carapace from the tip of the rostrum to the midpoint of the distal edge of the carapace.]
- (a) Carapace length
- (b) Overall length

# ANNEX XIV U.K.

# VERNACULAR AND SCIENTIFIC NAMES

VERNACULAR NAME	SCIENTIFIC NAME
Aesop shrimp	Pandalus montagui
Anchovy	Engraulis encrasicolus
Anglers	Lophiidae
Argentines	Argentinidae
Baltic shrimp	Palaemon adspersus
Bib	Trisopterus luscus
Bigeye tuna	Thunnus obesus
Bivalve molluscs	Bivalvia
Blue and red shrimp	Aristeus antennatus
Blue ling	Molva dipterygia
Blue whiting	Micromesistius poutassou
Bluefin tuna	Thunnus thynnus
Bogue	Boops boops
Breams	Bramidae, Berycidae
Brill	Scophthalmus rhombus
Carpetshell	Venerupis pullastra
Clam (= warty venus)	Venus verrucosa
Cod	Gadus morhua
Common mora	Mora moro
Common prawn	Pandalus spp.
Common shrimp	Crangon spp.
Conger	Conger conger
Crawfish	Palinurus spp.
Cuttlefish	Sepia officinalis, Sepia spp.
Dap	Limanda limanda
Deeptwater rose shrimp	Parapenaeus longirostris
Dogfish, spotted dogfish	Scyliorhinidae
Donax clams	Donax spp.
Edible crab	Cancer pagurus
Eel	Anguilla anguilla
Eyed sole	Microchirus ocellatus

Flounder	Platichthys flesus
Flounders	Pleuronectidae
Forkbeard	Phycis spp.
Garfish	Belone spp.
Gastropod molluscs	Gastropoda
Giant red shrimp	Aristaeomorpha foliacea
Grenadiers	Malacocephalus spp., Nezumia spp., Trachyrhynchus spp.
Grey mullets	Mugilidae
Grey gurnard	Eutrigla gurnardus
Grooved carpetshell	Ruditapes decussatus
Gurnards	Triglidae
Haddock	Melanogrammus aeglefinus
Hagfish	Myxinidae
Hairtails	Trichiuridae
Hake	Merluccius merluccius
Hard clam	Mercenaria mercenaria
Herring	Clupea harengus
Horse mackerel	Trachurus spp.
John Dory	Zeus faber
Lampreys	Petromyzonidae
Lemon sole	Microstomus kitt
Ling	Molva molva
Lobster	Homarus gammarus
Lumpsucker, Lumpfish	Cyclopterus lumpus
Mackerel	Scomber spp., Scomber scombrus
Mantis shrimp	Squilla mantis
Megrim	Lepidorhombus spp.
Northern shrimp	Pandalus borealis
Norway lobster	Nephrops norvegicus
Norway pout	Trisopterus esmarkii
Octopus	Octopus vulgaris, Eledone cirrosa
Picarels	Centracanthidae
Picked dogfish, Spurdog	Squalus acanthias spp.

Pilchard (= sardine)	Sardina pilchardus
Plaice	Pleuronectes platessa
Pollack	Pollachius pollachius
Poor cod	Trisopterus minutus
Pouting	Trisopterus luscus
Prawn	Palaemon spp.
Queen scallop	Chlamys opercularis
Rainbow wrasse	Coris juris
Razor clam	Ensis spp., Pharus legumen
Redband fish	Cepolidae
Red mullets	Mullidae
Rockfish	Scorpaenidae
Saithe	Pollachius virens
Salmon	Salmo salar
Salmonids	Salmonidae
Sand eels	Ammodytidae
Sardine (= pilchard)	Sardina pilchardus
Scallop	Pecten maximus
Sea bass	Dicentrarchus labrax
Sea breams	Sparidae
Sea trout	Salmo trutta
Shortnecked clam	Ruditapes philipinarum
Shrimp	Penaeus spp.
Silvery cod	Gadus argenteus
Skates and rays	Rajidae
Skipjack tuna	Katsuwonus pelamis
Smelt	Atherina spp., Osmerus spp.
Sole	Solea solea/vulgaris
Spinous spider crab	Maja squinado
Spotted flounder	Citharus linguatula
Sprat	Sprattus sprattus
Squat lobsters	Galatheidae
Squids	Loliginidae, Ommastrephidae, Alloteuthis spp.

Surf clam	Spisula solidissima
Swimming crab	Polybius henslowi
Swordfish	Xiphias gladius
Thickback sole	Microchirus variegatus
Tuna	Auxis spp., Euthynnus spp., Katsuwonus spp., Thunnus spp.
Turbot	Psetta maxima
Variegated scallop	Chlamys varia
Warty venus (= clam)	Venus verrucosa
Wedge sole	Dicologoglossa cuneata
Weevers	Trachinidae
Whelk	Buccinum undatum
Whiting	Merlangius merlangus
Witch	Glyptocephalus cynoglossus
Wrasses	Laridae
Yellowfin tuna	Thunnus albacares



# CORRELATION TABLE

Regulation (EC) No 894/97	Present Regulation
Article 1	Article 1 and 2
Article 2(1)	Article 4
Article 2(2)	Article 10
Article 2(3)	Article 5
Article 2(4)	Article 14 and 15
Article 2(5)	—
Article 2(6), first subparagraph	Article 5(1) and Article 12(1)
Article 2(6), second subparagraph	Article 5(6)
Article 2(7)	—
Article 2(8)	—
Article 2(9), first subparagraph	Article 6
Article 2(9), second subparagraph	Article 7
Article 2(9), third subparagraph	Article 3(d)

Article 2(10), first subparagraph (a), (b) and (c)	Article 11(1)
Article 2(10), first subparagraph (d)	Article 3(g) and (h)
Article 2(10), first subparagraph (e)	Article 13
Article 2(10), second subparagraph	Article 48
Article 3	Article 48
Article 4	Article 16
Article 5(1)	Article 17 and Article 18(2)
Article 5(2)	Annex XIII
Article 5(3), first subparagraph	Article 19(1)
Article 5(3), second subparagraph (a)	Article 19(2)(b)
Article 5(3), second subparagraph (b), first and second indents	Article 19(2)(a)
Article 5(3), second subparagraph (b), third indent	Article 35
Article 5(3), second subparagraph (c)	Article 19(3)
Article 5(3), third subparagraph	Article 19(2)(a), third sentence
Article 5(4)	Article 18(3) and (4)
Article 5(5)	—
Article 6(1)	Article 26
Article 6(2)	Article 36
Article 7	Article 20
Article 8(1)	—
Article 8(2)	Article 21
Article 9	Article 22
Article 10(1)	—
Article 10(2)(a)	Article 30(1)
Article 10(2)(b)	Article 39
Article 10(3)	Article 29
Article 10(4)	Article 34(1), (2) and (3)
Article 10(5)	Article 34(4)
Article 10(6)	Article 29(6) and Article 34(5)
Article 10(7)	-
Article 10(8)	-
Article 10(9)	Article 37

Article 10(10)	Article 23
Article 10(11)	Article 28(2), Article 29(5), Article 30(2), second subparagraph, Article 30(3), Article 34(5), and Article 40
Article 10(12), first subparagraph	Article 31
Article 10(12), second subparagraph	Article 41
Article 10(13)	—
Article 10(14)	Article 30(1), last sentence
Article 10(15)	Article 28(1)
Article 10(16)	Article 32
Article 10(17)	Article 33
Article 10(18)	Article 38
Article 10(19)	Article 24(1)
Article 11	—
Article 12	Article 24(2)
Article 13	Article 42
Article 14	Article 43
Article 15	Article 44
Article 16	Article 45
Article 17	Article 46
Article 18	Article 48
Article 19	Article 49
Article 20	Article 50
Annex I	Annexes I, II, III, IV and V
Annex II	Annex XII
Annex III	Annex XII
Annex IV	Annex XIII
Annex V	Annex VI
Annex VI	Annex VII
Annex VII	Annex XV

- (1) *OJ C 292 4.10.1996, p. 1, and* OJ C 245 12.8.1997, p. 10.
- (**2**) OJ C 132 28.4.1997, p. 235.
- **(3)** OJ C 30 30.1.1997, p. 26.
- (4) OJ L 132 23.5.1997, p. 1.
- (5) OJ L 206 22.7.1992, p. 7. Directive as amended by the 1994 Act of Accession.
- (6) OJ L 171, 6.7.1994, p. 7.
- (7) OJ L 274, 25.9.1986, p. 1. Regulation as amended by Regulation (EC) No 3259/94 (OJ L 339, 29.12.1994, p. 11).
- (8) OJ L 261, 20.10.1993, p. 1. Regulation as last amended by Regulation (EC) No 686/97 (OJ L 102, 19.4.1997, p. 1).
- (9) OJ L 389 31.12.1992, p. 1. Regulation as amended by the 1994 Act of Accession.
- (10) OJ C 335, 24.12.1985, p. 2.
- (11) OJ C 347, 31.12.1985, p. 14.
- (12) OJ L 194 24.7.1984, p. 22.
- (13) OJ L 162, 18.6.1986, p. 1. Regulation as last amended by Regulation (EC) No 1821/96 (OJ L 241, 21.9.1996, p. 8).
- (14) OJ L 388, 31.12.1992, p. 1. Regulation as last amended by Regulation (EC) No 3318/94 (OJ L 350, 31.12.1994, p. 15).

# Status:

Point in time view as at 05/10/2005.

## Changes to legislation:

There are currently no known outstanding effects for the Council Regulation (EC) No 850/98 (repealed).