Council Regulation (EU) 2018/120 of 23 January 2018 fixing for 2018 the fishing opportunities for certain fish stocks and groups of fish stocks, applicable in Union waters and, for Union fishing vessels, in certain non-Union waters, and amending Regulation (EU) 2017/127

COUNCIL REGULATION (EU) 2018/120

of 23 January 2018

fixing for 2018 the fishing opportunities for certain fish stocks and groups of fish stocks, applicable in Union waters and, for Union fishing vessels, in certain non-Union waters, and amending Regulation (EU) 2017/127

THE COUNCIL OF THE EUROPEAN UNION,

Having regard to the Treaty on the Functioning of the European Union, and in particular Article 43(3) thereof,

Having regard to the proposal from the European Commission,

Whereas:

- (1) Article 43(3) of the Treaty provides that the Council, on a proposal from the Commission, is to adopt measures on the fixing and allocation of fishing opportunities.
- (2) Regulation (EU) No 1380/2013 of the European Parliament and of the Council⁽¹⁾ requires that conservation measures be adopted taking into account available scientific, technical and economic advice, including, where relevant, reports drawn up by the Scientific, Technical and Economic Committee for Fisheries (STECF) and other advisory bodies, as well as in the light of any advice received from Advisory Councils.
- (3) It is incumbent upon the Council to adopt measures on the fixing and allocation of fishing opportunities, including certain conditions functionally linked thereto, as appropriate. In accordance with Article 16(4) of Regulation (EU) No 1380/2013, fishing opportunities should be fixed in accordance with the objectives of the Common Fisheries Policy (CFP) established in Article 2(2) of that Regulation. In accordance with Article 16(1) of that Regulation, fishing opportunities should be allocated to Member States in such a way as to ensure relative stability of fishing activities of each Member State for each fish stock or fishery.
- (4) The total allowable catch (TACs) should therefore be established, in line with Regulation (EU) No 1380/2013, on the basis of available scientific advice, taking into account biological and socio-economic aspects whilst ensuring fair treatment between fishing sectors, as well as in the light of the opinions expressed during the consultation of stakeholders, in particular at the meetings of the Advisory Councils.
- (5) The landing obligation referred to in Article 15 of Regulation (EU) No 1380/2013 is introduced on a fishery-by-fishery basis. In the region covered by this Regulation, when a fishery falls under the landing obligation, all species in that fishery subject to catch limits should be landed. From 1 January 2016, the landing obligation applies to

Changes to legislation: There are currently no known outstanding effects for the Council Regulation (EU) 2018/120. (See end of Document for details)

the species that define the fisheries. Article 16(2) of Regulation (EU) No 1380/2013 provides that, when the landing obligation in respect of a fish stock is introduced, fishing opportunities are to be fixed taking into account the change from fixing fishing opportunities that reflect landings to fixing fishing opportunities that reflect catches. On the basis of the joint recommendations submitted by the Member States and in accordance with Article 15 of Regulation (EU) No 1380/2013, the Commission adopted a number of delegated Regulations laying down specific discard plans applicable on a temporary basis for a maximum period of three years, in preparation for the full implementation of the landing obligation.

- (6) The fishing opportunities for stocks of species falling under the landing obligation from 1 January 2018 should compensate for former discards and be based on scientific information and advice. In order to ensure fair compensation for the fish that has been previously discarded and that will have to be landed from 1 January 2018, a top-up should be calculated according to the following methodology: the new landings figure should be calculated by subtracting from the International Council for the Exploration of the Sea (ICES) figure of total catches the amounts that will continue to be discarded during the operation of the landing obligation; a top-up applied to the TAC figure should be proportional to the change between the new calculated landings figure and the previous ICES landings figure.
- (7) According to scientific advice, European seabass (*Dicentrarchus labrax*) in the Celtic Sea, Channel, Irish Sea and southern North Sea (ICES divisions 4b, 4c and 7a, 7d–7h) remains in a perilous state and the stock continues to decline further, despite the measures taken in previous years. Those measures have not delivered the desired reduction in commercial fishing mortality (only 17 % instead of the expected 50 %). Recreational fishing mortality on the Northern stock is now considered to be far more significant than previously calculated and is estimated to have exceeded that from commercial sources in 2016. That also includes post-release sources of mortality. Therefore, the fishing mortality of the Northern stock has to be decreased significantly in order to allow for a small increase in the biomass.
- (8) In order to mitigate the social and economic impact of the above measure, only limited fisheries with certain gears could be permitted, while providing for a two-month closure to protect spawning aggregations. Whilst there could be certain unavoidable by-catches from other fishing gears, the stock status is so severe that it is not possible to allow all by-catches to be landed, and any encounters with the stock should be avoided. Also, there will be a need of further restrictions on recreational fishing, with only catch-and-release fishing allowed during the entire year. Taking into account ICES advice to further reduce fishing pressure on the stock of European seabass in the Bay of Biscay, a lower daily bag limit for recreational fisheries should also be fixed in that area.
- (9) As regards European eel (*Anguilla anguilla*) stock, the ICES has advised that all anthropogenic mortalities should be reduced to zero, or kept as close to zero as possible. In the light of that advice, it is appropriate to establish a temporary prohibition to fish for European eel of an overall length of 12 cm or longer in Union waters of ICES area including in the Baltic Sea, to protect spawners during their migration.

Status: Point in time view as at 01/10/2018.

Changes to legislation: There are currently no known outstanding effects for the Council Regulation (EU) 2018/120. (See end of Document for details)

- (10) For some years, certain TACs for stocks of elasmobranchs (skates, sharks, rays) have been set at zero, with a linked provision establishing an obligation to immediately release accidental catches. The reason for that specific treatment is that the conservation status of those stocks is poor and, because of their high survival rates, discards will not raise fishing mortality rates for them, but are deemed as beneficial for the conservation of those species. As of 1 January 2015, however, catches of those species in pelagic fisheries have to be landed, unless they are covered by any of the derogations from the landing obligation provided for in Article 15 of Regulation (EU) No 1380/2013. Article 15(4)(a) of that Regulation allows such derogations for species in respect of which fishing is prohibited and which are identified as such in a Union legal act adopted in the area of the CFP. Therefore, it is appropriate to prohibit the fishing of those species in the areas concerned.
- Pursuant to Article 16(4) of Regulation (EU) No 1380/2013, for stocks subject to specific multiannual plans the TACs should be established in accordance with the rules laid down in those plans. Consequently, the TACs for stocks of sole in the Western Channel, of plaice and sole in the North Sea and of bluefin tuna in the Eastern Atlantic and the Mediterranean should be established in accordance with the rules laid down in Regulations (EC) No 509/2007⁽²⁾, (EC) No 676/2007⁽³⁾ and (EU) 2016/1627⁽⁴⁾. The objective for the Southern hake stock as set out in Council Regulation (EC) No 2166/2005⁽⁵⁾ is to rebuild the biomass of the stocks concerned to within safe biological limits, while staying in line with the scientific data. In accordance with scientific advice, in the absence of definitive data on a target spawning stock biomass and while taking into account changes in safe biological limits, it is appropriate, in order to contribute to the achievement of the objectives of the CFP as defined in Regulation (EU) No 1380/2013, to fix the TAC on the basis of maximum sustainable yield advice, as provided by ICES.
- (12) As a result of the benchmark exercise, as regards the stock of herring to the west of Scotland, ICES has provided advice for the combined herring stocks in Divisions 6a, 7b and 7c (West of Scotland, West of Ireland). The advice covers two separate TACs (for 6aS, 7b and 7c on the one hand, and for 5b, 6b and 6aN on the other). According to ICES, a rebuilding plan has to be developed for those stocks. Since, according to scientific advice, the management plan for the northern stock⁽⁶⁾ cannot be applied to the combined stocks and it is not possible to set separate fishing opportunities for those two stocks, a TAC is established to permit limited catches in a commercially operated scientific sampling programme.
- (13) For stocks for which there is no sufficient or reliable data in order to provide size estimates, management measures and TAC levels should follow the precautionary approach to fisheries management as defined in Article 4(1)(8) of Regulation (EU) No 1380/2013, while taking into account stock-specific factors, including, in particular, available information on stock trends and mixed fisheries considerations.
- (14) Council Regulation (EC) No 847/96⁽⁷⁾ introduced additional conditions for year-to-year management of TACs including, under Articles 3 and 4 of that Regulation, flexibility provisions for precautionary and analytical TACs. Under Article 2 of that Regulation,

Changes to legislation: There are currently no known outstanding effects for the Council Regulation (EU) 2018/120. (See end of Document for details)

when fixing the TACs, the Council is to decide to which stocks Article 3 or 4 of that Regulation is not to apply, in particular on the basis of the biological status of the stocks. More recently, the year-to-year flexibility mechanism was introduced by Article 15(9) of Regulation (EU) No 1380/2013 for all stocks that are subject to the landing obligation. Therefore, in order to avoid excessive flexibility that would undermine the principle of rational and responsible exploitation of marine biological resources, hinder the achievement of the objectives of the CFP and deteriorate the biological status of the stocks, it should be established that Articles 3 and 4 of Regulation (EC) No 847/96 apply to analytical TACs only where the year-to-year flexibility provided for in Article 15(9) of Regulation (EU) No 1380/2013 is not used.

- (15) Where a TAC relating to a stock is allocated to one Member State only, it is appropriate to empower that Member State in accordance with Article 2(1) of the Treaty to determine the level of such TAC. Provisions should be made to ensure that, when fixing that TAC level, the Member State concerned acts in a manner fully consistent with the principles and rules of the CFP.
- (16) It is necessary to establish the fishing effort ceilings for 2018 in accordance with Article 5 of Regulation (EC) No 509/2007, Article 9 of Regulation (EC) No 676/2007, and Articles 5, 6, 7 and 9 of, and Annex I to, Regulation (EU) 2016/1627.
- (17) In order to guarantee full use of fishing opportunities, it is appropriate to allow for the implementation of a flexible arrangement between some of the TAC areas where the same biological stock is concerned. In addition to existing inter-area flexibilities, it is appropriate, in particular, to introduce a limited inter-area flexibility for ling from ICES subareas 6 to 14 to Union waters of subarea 4 and for skates and rays between division 7d and Union waters of division 2a and subarea 4.
- (18) For certain species, such as certain species of sharks, even a limited fishing activity could result in a serious risk to their conservation. Fishing opportunities for such species should therefore be fully restricted through a general prohibition on fishing those species.
- (19) At the 11th Conference of the Parties of the Convention on the Conservation of Migratory Species of Wild Animals, held in Quito from 3 to 9 November 2014, a number of species were added to the lists of protected species in Appendices I and II of the Convention, with effect from 8 February 2015. Therefore, it is appropriate to provide for the protection of those species with respect to Union fishing vessels fishing in all waters and non-Union fishing vessels fishing in Union waters.
- (20) The use of fishing opportunities available to Union fishing vessels set out in this Regulation is subject to Council Regulation (EC) No 1224/2009⁽⁸⁾, and in particular to Articles 33 and 34 of that Regulation, concerning the recording of catches and fishing effort and the notification of data on the exhaustion of fishing opportunities. It is therefore necessary to specify the codes to be used by Member States when sending data to the Commission relating to landings of stocks subject to this Regulation.
- (21) It is appropriate, following advice from the ICES, to maintain a specific system to manage sandeel and associated by-catches in Union waters of ICES divisions 2a and 3a

Changes to legislation: There are currently no known outstanding effects for the Council Regulation (EU) 2018/120. (See end of Document for details)

- and ICES subarea 4. Given that the ICES scientific advice is expected to become available only in February 2018, it is appropriate to set the TAC and quotas for that stock provisionally at zero until such advice is released.
- In accordance with the procedure provided for in the agreements or protocols on fisheries relations with Norway⁽⁹⁾ and the Faroe Islands⁽¹⁰⁾, the Union has held consultations on fishing rights with those partners. In accordance with the procedure provided for in the agreement and protocol on fisheries relations with Greenland⁽¹¹⁾, the Joint Committee has established the level of fishing opportunities available for the Union in Greenland waters in 2018. It is therefore necessary to include those fishing opportunities in this Regulation.
- (23) At its annual meeting in 2017, the North-East Atlantic Fisheries Commission (NEAFC) adopted conservation measures for the two redfish stocks in the Irminger Sea. Those measures should be implemented in the law of the Union.
- At its annual meeting in 2017, the International Commission for the Conservation of Atlantic Tunas (ICCAT) maintained at the same level the TACs for South Atlantic albacore and for yellowfin tuna. The ICCAT Commission also adopted TAC increases for Eastern and Mediterranean bluefin tuna and Northern albacore. The 2018 TAC for Northern albacore for Spain already reflects a deduction of 945,56 tonnes for overfishing which occurred in 2016. That overfishing was compensated at the ICCAT level by fishing opportunities from other Member States (France, Ireland, Portugal and the United Kingdom). An additional payback by Spain will therefore be needed to fully compensate those Member States.
- (25) In 2018, the TAC for Mediterranean swordfish is decreased in line with the ICCAT Recommendation 16-05. As it is already the case for the stock of Eastern and Mediterranean bluefin tuna, it is appropriate that catches in recreational fisheries of all other ICCAT stocks should be subject to the catch limits as adopted by the ICCAT. Furthermore, Union fishing vessels of at least 20 metres length fishing for bigeye tuna in the ICCAT Convention Area should be subject to the capacity limitations adopted by ICCAT in the ICCAT Recommendation 15-01. All those measures should be implemented in the law of the Union.
- (26) At its 36th annual meeting in 2017, the Parties to the Commission for the Conservation of Antarctic Marine Living Resources (CCAMLR) adopted eatch limits for both target and by-catch species for the period from 1 December 2017 to 30 November 2018. The uptake of the quotas during 2017 should be considered when setting fishing opportunities for 2018.
- (27) At its annual meeting in 2017, the Indian Ocean Tuna Commission (IOTC) adopted new catch limits for yellowfin tuna (*Thunnus albacares*) that do not affect the Union catch limits in IOTC. It also reduced possibilities for using fish-aggregating devices (FADs) and supply vessels. As the activities of supply vessels and the use of FADs are an integral part of the fishing effort exerted by the purse-seine fleet, that measure should be implemented in the law of the Union.

Changes to legislation: There are currently no known outstanding effects for the Council Regulation (EU) 2018/120. (See end of Document for details)

- (28) The annual meeting of the South Pacific Regional Fisheries Management Organisation (SPRFMO) will be held on 30 January 3 February 2018. It is appropriate that the current measures in the SPRFMO Convention Area are provisionally maintained until such annual meeting is held.
- (29) At its annual meeting in 2017, the Inter-American Tropical Tuna Commission (IATTC) adopted a conservation measure for yellowfin tuna, bigeye tuna and skipjack tuna for 2018-2020 and amended the existing conservation measure for 2017 for those species. It is appropriate to implement those measures in the law of the Union.
- (30) At its annual meeting in 2017, the Commission for the Conservation of Southern Bluefin Tuna (CCSBT) confirmed the TAC for the Southern bluefin tuna for the period 2018-2020 adopted at the annual meeting in 2016. The currently applicable measures on allocation of fishing opportunities adopted by CCSBT should be implemented in the law of the Union.
- (31) At its annual meeting in 2017, the South East Atlantic Fisheries Organisation (SEAFO) did not amend the conservation measure for biennial TACs for Patagonian toothfish, deep sea red crab, alfonsinos and pelagic armourhead adopted in 2016. The conservation measure for the biennial TAC for orange roughy in Division B1 was not revised and remains in force in 2018. The currently applicable measures on allocation of fishing opportunities adopted by SEAFO should be implemented in the law of the Union.
- (32) At its 14th annual meeting, the Western and Central Pacific Fisheries Commission (WCPFC) adopted conservation and management measures for tropical tunas. Those measures should be implemented in the law of the Union.
- (33) At its 39th annual meeting in 2017, the Northwest Atlantic Fisheries Organisation (NAFO) adopted a number of fishing opportunities for 2018 for certain stocks in Subareas 1-4 of the NAFO Convention Area. Those measures should be implemented in the law of the Union.
- (34) At its 40th annual meeting in 2016, the General Fisheries Commission for the Mediterranean (GFCM) adopted catch and effort limits for certain small pelagic stocks for the years 2017 and 2018 in the geographical subareas 17 and 18 (Adriatic Sea) of the GFCM Agreement Area. Those measures should be implemented in the law of the Union. The maximum catch limits established in Annex IL are fixed exclusively for one year and without prejudice to any other measures adopted in the future and any possible allocation scheme between Member States.
- (35) Taking into account the particularities of the Slovenian fleet and their marginal impact on the stocks of small pelagic species, it is appropriate to preserve the existing fishing patterns and to ensure access of the Slovenian fleet to a minimum quantity of small pelagic species.
- (36) Certain international measures which create or restrict fishing opportunities for the Union are adopted by the relevant Regional Fisheries Management Organisations (RFMOs) at the end of the year and become applicable before the entry into force of this Regulation. It is therefore necessary for the provisions that implement such measures

Changes to legislation: There are currently no known outstanding effects for the Council Regulation (EU) 2018/120. (See end of Document for details)

in the law of the Union to apply retroactively. In particular, since the fishing season in CCAMLR Convention Area runs from 1 December to 30 November, and thus certain fishing opportunities or prohibitions in the CCAMLR Convention Area are laid down for a period of time starting from 1 December 2017, it is appropriate that the relevant provisions of this Regulation apply from that date. Such retroactive application does not prejudice the principle of legitimate expectations as CCAMLR members are forbidden to fish in the CCAMLR Convention Area without authorisation.

- As regards the fishing opportunities for snow crab around the area of Svalbard, the Treaty of Paris of 1920 grants equal and non-discriminatory access to resources for all parties to that Treaty, including with respect to fishing. The Union's view of that access, as regards fishing for snow crab on the continental shelf around Svalbard, has been set out in two *notes verbales* to Norway dated 25 October 2016 and 24 February 2017. In order to ensure that the exploitation of snow crab within the area of Svalbard is made consistent with such non-discriminatory management rules as may be set out by Norway, which enjoys sovereignty and jurisdiction in the area within the limits of the said Treaty, it is appropriate to fix the number of vessels that are authorised to conduct such fishery. The allocation of such fishing opportunities among Member States is limited to 2018. It is recalled that in the Union primary responsibility for ensuring compliance with applicable law lies with the flag Member States.
- (38) In accordance with the declaration by the Union addressed to the Bolivarian Republic of Venezuela on the granting of fishing opportunities in Union waters to fishing vessels flying the flag of Bolivarian Republic of Venezuela in the exclusive economic zone off the coast of French Guiana⁽¹²⁾, it is necessary to fix the fishing opportunities for snapper available to Venezuela in Union waters.
- (39) Given that certain provisions are to be applied on a continuous basis, and in order to avoid legal uncertainty during the period between the end of 2017 and the date of entry into force of the Regulation fixing the fishing opportunities for 2018, it is appropriate that the provisions concerning prohibitions and closed seasons continue to apply at the beginning of 2019, until the entry into force of the Regulation fixing the fishing opportunities for 2019.
- (40) In order to ensure uniform conditions for granting an individual Member State an authorisation to benefit from the system of managing its fishing effort allocations in accordance with a kilowatt-day system, implementing powers should be conferred on the Commission. Those powers should be exercised in accordance with Regulation (EU) No 182/2011 of the European Parliament and of the Council⁽¹³⁾.
- (41) In order to ensure uniform conditions for the implementation of this Regulation, implementing powers should be conferred on the Commission relating to the granting of additional days at sea for permanent cessation of fishing activities and for enhanced scientific observer coverage as well as to establish the formats of spreadsheet for the collection and transmission of information concerning transfer of days at sea between fishing vessels flying the flag of a Member State.
- (42) In order to avoid the interruption of fishing activities and to ensure the livelihood of the fishermen of the Union, this Regulation should apply from 1 January 2018,

Status: Point in time view as at 01/10/2018.

Changes to legislation: There are currently no known outstanding effects for the Council Regulation (EU) 2018/120. (See end of Document for details)

except for the provisions concerning fishing effort limits, which should apply from 1 February 2018, and certain provisions concerning particular regions, which should have a specific date of application. For reasons of urgency, this Regulation should enter into force immediately after its publication.

- (43) Fishing opportunities should be used in full compliance with the applicable law of the Union.
- (44) According to the updated scientific advice from ICES, annual catches of turbot in ICES subarea 4 should be not more than 4 952 tonnes for the years 2017-2019. It is therefore appropriate to amend the TAC for turbot and brill in the North Sea to allow higher catches of those species also in 2017. Council Regulation (EU) 2017/127⁽¹⁴⁾ should therefore be amended accordingly.
- (45) The TAC for turbot and brill in the North Sea (ICES divisions IIa and IV) provided for in Regulation (EU) 2017/127 applies from 1 January 2017. The amending provisions set out in this Regulation should also apply from that date. Such retroactive application does not prejudice the principles of legal certainty and protection of legitimate expectations, as the fishing opportunities concerned are increased compared to the opportunities established in Regulation (EU) 2017/127,

HAS ADOPTED THIS REGULATION:



GENERAL PROVISIONS

Article 1 U.K.

Subject matter

- This Regulation fixes the fishing opportunities available in Union waters and to Union fishing vessels in certain non-Union waters, for certain fish stocks and groups of fish stocks.
- 2 The fishing opportunities referred to in paragraph 1 include:
 - a catch limits for the year 2018 and, where specified in this Regulation, for the year 2019;
 - b fishing effort limits for the period from 1 February 2018 to 31 January 2019, except where other periods are established for effort limits in Articles 26, 27 and 39, and in Annex IIE, as well as regarding fish-aggregating devices (FADs);
 - c fishing opportunities for the period from 1 December 2017 to 30 November 2018 for certain stocks in the CCAMLR Convention Area;
 - d fishing opportunities for certain stocks in the IATTC Convention Area set out in Article 28 for the periods in 2018 and 2019 specified in that Article.

Article 2 U.K.

Scope

1 This Regulation shall apply to the following vessels:

Status: Point in time view as at 01/10/2018.

Changes to legislation: There are currently no known outstanding effects for the Council Regulation (EU) 2018/120. (See end of Document for details)

- a Union fishing vessels;
- b third-country vessels in Union waters.
- 2 This Regulation shall also apply to recreational fisheries where they are expressly referred to in the relevant provisions.



Definitions

For the purposes of this Regulation, the definitions referred to in Article 4 of Regulation (EU) No 1380/2013 apply. In addition, the following definitions apply:

- (a) 'third-country vessel' means a fishing vessel flying the flag of, and registered in, a third country;
- (b) 'recreational fisheries' means non-commercial fishing activities exploiting marine biological resources such as for recreation, tourism or sport;
- (c) 'international waters' means waters falling outside the sovereignty or jurisdiction of any State;
- (d) 'total allowable catch' (TAC) means:
 - (i) in fisheries subject to the landing obligation referred to in Article 15 of Regulation (EU) No 1380/2013, the quantity of fish that can be caught from each stock each year;
 - (ii) in all other fisheries, the quantity of fish that can be landed from each stock each year;
- (e) 'quota' means a proportion of the TAC allocated to the Union, a Member State or a third country;
- (f) 'analytical assessments' means quantitative evaluations of trends in a given stock, based on data about the stock's biology and exploitation, which scientific review has indicated to be of sufficient quality to provide scientific advice on options for future catches;
- (g) 'mesh size' means the mesh size of fishing nets as determined in accordance with Commission Regulation (EC) No 517/2008⁽¹⁵⁾;
- (h) 'Union fishing fleet register' means the register set up by the Commission in accordance with Article 24(3) of Regulation (EU) No 1380/2013;
- (i) 'fishing logbook' means the logbook referred to in Article 14 of Regulation (EC) No 1224/2009.



Fishing zones

For the purposes of this Regulation, the following zone definitions apply:

(a) ICES (International Council for the Exploration of the Sea) zones are the geographical areas specified in Annex III to Regulation (EC) No 218/2009⁽¹⁶⁾;

Changes to legislation: There are currently no known outstanding effects for the Council Regulation (EU) 2018/120. (See end of Document for details)

- (b) 'Skagerrak' means the geographical area bounded on the west by a line drawn from the Hanstholm lighthouse to the Lindesnes lighthouse and on the south by a line drawn from the Skagen lighthouse to the Tistlarna lighthouse and from that point to the nearest point on the Swedish coast;
- (c) 'Kattegat' means the geographical area bounded on the north by a line drawn from the Skagen lighthouse to the Tistlarna lighthouse and from that point to the nearest point on the Swedish coast and on the south by a line drawn from Hasenøre to Gnibens Spids, from Korshage to Spodsbjerg and from Gilbjerg Hoved to Kullen;
- (d) 'Functional Unit 16 of ICES subarea 7' means the geographical area bounded by rhumb lines sequentially joining the following positions:

```
53° 30′ N 15° 00′ W,
53° 30′ N 11° 00′ W,
51° 30′ N 11° 00′ W,
51° 30′ N 13° 00′ W,
51° 00′ N 13° 00′ W,
51° 00′ N 15° 00′ W,
```

- 53° 30′ N 15° 00′ W:
- (e) 'Functional Unit 26 of ICES division 9a' means the geographical area bounded by rhumb lines sequentially joining the following positions:

```
43° 00′ N 8° 00′ W,
43° 00′ N 10° 00′ W,
42° 00′ N 10° 00′ W,
42° 00′ N 8° 00′ W;
```

(f) 'Functional Unit 27 of ICES division 9a' means the geographical area bounded by rhumb lines sequentially joining the following positions:

```
42° 00′ N 8° 00′ W,
42° 00′ N 10° 00′ W,
38° 30′ N 10° 00′ W,
38° 30′ N 9° 00′ W,
40° 00′ N 9° 00′ W,
40° 00′ N 8° 00′ W;
```

- (g) 'Functional Unit 30 of ICES division 9a' means the geographical area under the jurisdiction of Spain in the Gulf of Cádiz and in the adjacent waters of 9a;
- (h) 'Gulf of Cádiz' means the geographical area of ICES division 9a east of longitude 7° 23′ 48″ W;
- (i) CECAF (Committee for Eastern Central Atlantic Fisheries) areas are the geographical areas specified in Annex II to Regulation (EC) No 216/2009 of the European Parliament and of the Council⁽¹⁷⁾;
- (j) NAFO (Northwest Atlantic Fisheries Organisation) areas are the geographical areas specified in Annex III to Regulation (EC) No 217/2009 of the European Parliament and of the Council⁽¹⁸⁾;
- (k) 'SEAFO (South East Atlantic Fisheries Organisation) Convention Area' is the geographical area defined in the Convention on the Conservation and Management of Fishery Resources in the South-East Atlantic Ocean⁽¹⁹⁾;

Status: Point in time view as at 01/10/2018.

Changes to legislation: There are currently no known outstanding effects for the Council Regulation (EU) 2018/120. (See end of Document for details)

- (l) 'ICCAT (International Commission for the Conservation of Atlantic Tunas) Convention Area' is the geographical area defined in the International Convention for the Conservation of Atlantic Tunas⁽²⁰⁾;
- (m) 'CCAMLR (Commission for the Conservation of Antarctic Marine Living Resources) Convention Area' is the geographical area defined in point (a) of Article 2 of Council Regulation (EC) No 601/2004⁽²¹⁾;
- (n) 'IATTC (Inter-American Tropical Tuna Commission) Convention Area' is the geographical area defined in the Convention for the Strengthening of the Inter-American Tropical Tuna Commission established by the 1949 Convention between the United States of America and the Republic of Costa Rica⁽²²⁾;
- (o) 'IOTC (Indian Ocean Tuna Commission) Area of Competence' is the geographical area defined in the Agreement for the establishment of the Indian Ocean Tuna Commission⁽²³⁾;
- (p) 'SPRFMO (South Pacific Regional Fisheries Management Organisation) Convention Area' is the geographical area defined in the Convention on the Conservation and Management of High Seas Fishery Resources in the South Pacific Ocean⁽²⁴⁾;
- (q) 'WCPFC (Western and Central Pacific Fisheries Commission) Convention Area' is the geographical area defined in the Convention on the Conservation and Management of Highly Migratory Fish Stocks in the Western and Central Pacific Ocean⁽²⁵⁾;
- (r) 'GFCM (General Fisheries Commission for the Mediterranean) geographical subareas' are the areas defined in Annex I to Regulation (EU) No 1343/2011 of the European Parliament and of the Council⁽²⁶⁾.
- (s) 'high seas of the Bering Sea' is the geographical area of the high seas of the Bering Sea beyond 200 nautical miles from the baselines from which the breadth of the territorial sea of the coastal States of the Bering Sea is measured;
- (t) 'overlap area between IATTC and WCPFC' is the geographical area defined by the following limits:
 - longitude 150° W,
 - longitude 130° W,
 - latitude 4° S.
 - latitude 50° S.

Status: Point in time view as at 01/10/2018.

Changes to legislation: There are currently no known outstanding effects for the Council Regulation (EU) 2018/120. (See end of Document for details)

TITLE II U.K.

FISHING OPPORTUNITIES FOR UNION FISHING VESSELS

CHAPTER I U.K.

General provisions

Article 5 U.K.

TACs and allocations

- The TACs for Union fishing vessels in Union waters or certain non-Union waters and the allocation of such TACs among Member States, and the conditions functionally linked thereto, where appropriate, are set out in Annex I.
- Union fishing vessels shall be authorised to make catches, within the TACs set out in Annex I to this Regulation, in waters falling within the fisheries jurisdiction of the Faroe Islands, Greenland and Norway, and the fishing zone around Jan Mayen, subject to the condition set out in Article 15 of, and Annex III to, this Regulation and in Council Regulation (EC) No 1006/2008⁽²⁷⁾ and its implementing provisions.

Article 6 U.K.

TACs to be determined by Member States

- 1 The TACs for certain fish stocks shall be determined by the Member State concerned. Those stocks are identified in Annex I.
- The TACs to be determined by a Member State shall:
 - a be consistent with the principles and rules of the CFP, in particular the principle of sustainable exploitation of the stock; and
 - b result:
 - (i) if analytical assessments are available, in the exploitation of the stock consistent with maximum sustainable yield from 2018 onwards, with as high a probability as possible; or
 - (ii) if analytical assessments are unavailable or incomplete, in the exploitation of the stock consistent with the precautionary approach to fisheries management.
- 3 By 15 March 2018, each Member State concerned shall submit the following information to the Commission:
 - a the TACs adopted;
 - b the data collected and assessed by the Member State concerned on which the TACs adopted are based;
 - c details on how the TACs adopted comply with paragraph 2.

Status: Point in time view as at 01/10/2018.

Changes to legislation: There are currently no known outstanding effects for the Council Regulation (EU) 2018/120. (See end of Document for details)

Article 7 U.K.

Conditions for landing catches and by-catches

- 1 Catches that are not subject to the landing obligation established in Article 15 of Regulation (EU) No 1380/2013 shall be retained on board or landed only if they:
 - a have been taken by vessels flying the flag of a Member State having a quota and that quota has not been exhausted; or
 - b consist of a share in a Union quota which has not been allocated by quota among Member States, and that Union quota has not been exhausted.
- 2 The stocks of non-target species within safe biological limits referred to in Article 15(8) of Regulation (EU) No 1380/2013 are identified in Annex I to this Regulation for the purposes of the derogation from the obligation to count catches against the relevant quotas provided for in that Article.

Article 8 U.K.

Fishing effort limits

For the periods referred to in Article 1(2)(b), the following fishing effort measures shall apply:

- (a) Annex IIA for the management of plaice and sole stocks in ICES subarea 4;
- (b) Annex IIB for the recovery of hake and Norway lobster in ICES divisions 8c and 9a, with the exception of the Gulf of Cádiz;
- (c) Annex IIC for the management of the sole stock in ICES division 7e.

Article 9 U.K.

Measures on European seabass fisheries

- It shall be prohibited for Union fishing vessels, as well as for any commercial fisheries from shore, to fish for European seabass in ICES divisions 4b and 4c, and in ICES subarea 7. It shall be prohibited to retain on board, tranship, relocate or land European seabass caught in that area.
- By derogation from paragraph 1, in January 2018 and from 1 April to 31 December 2018, Union fishing vessels in ICES divisions 4b, 4c, 7d, 7e, 7f and 7h and in waters within 12 nautical miles from baselines under the sovereignty of the United Kingdom in ICES divisions 7a and 7g may fish for European seabass, and retain on board, tranship, relocate or land European seabass caught in that area with the following gears and within the following limits:
 - a using demersal trawls⁽²⁸⁾, for unavoidable by-catches not exceeding 100 kilogrammes per month and 1 % of the weight of the total catches of marine organisms on board caught by that vessel in any single day;
 - b using seines⁽²⁹⁾, for unavoidable by-catches not exceeding 180 kilogrammes per month and 1 % of the weight of the total catches of marine organisms on board caught by that vessel in any single day;

Changes to legislation: There are currently no known outstanding effects for the Council Regulation (EU) 2018/120. (See end of Document for details)

- c using hooks and lines⁽³⁰⁾, not exceeding 5 tonnes per vessel per year;
- d using fixed gillnets⁽³¹⁾, for unavoidable by-catches not exceeding 1,2 tonnes per vessel per year.

The derogations set out in the first subparagraph shall apply to Union fishing vessels that have recorded catches of European seabass over the period from 1 July 2015 to 30 September 2016: in point (c) with recorded catches using hooks and lines, and in point (d) with recorded catches using fixed gillnets. In the case of a replacement of a Union fishing vessel, Member States may allow the derogation to apply to another fishing vessel provided that the number of Union fishing vessels subject to the derogation and their overall fishing capacity do not increase.

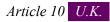
The catch limits set in paragraph 2 shall not be transferable between vessels and, where a monthly limit applies, from one month to another. For Union fishing vessels using more than one gear in a single calendar month, the lowest catch limit set in paragraph 2 for either gear shall apply.

Member States shall report to the Commission all catches of European seabass per type of gear not later than 15 days after the end of each month.

- [F14 In recreational fisheries, including from shore:
 - a from 1 January 2018 to 30 September 2018, in ICES divisions 4b, 4c, 7a to 7k, only catch-and-release fishing for European seabass shall be allowed. During that period, it shall be prohibited to retain on board, relocate, tranship or land European seabass caught in that area;
 - b from 1 October to 31 December 2018, in ICES divisions 4b, 4c, 6a, 7a to 7k, not more than one specimen of European seabass may be retained per fisherman per day.]
- 5 In recreational fisheries in ICES divisions 8a and 8b, a maximum of three specimens of European seabass may be retained per fisherman per day.

Textual Amendments

F1 Substituted by Council Regulation (EU) 2018/1308 of 28 September 2018 amending Regulation (EU) 2018/120 as regards fishing opportunities for European seabass.



Measures on European eel fisheries

It shall be prohibited for Union fishing vessels and third country vessels, as well as for any commercial fisheries from shore, to fish for European eel of an overall length of 12 cm or longer in Union waters of ICES area, including in the Baltic Sea, for a consecutive three-month period to be determined by each Member State between 1 September 2018 and 31 January 2019. Member States shall communicate the determined period to the Commission not later than 1 June 2018.

Status: Point in time view as at 01/10/2018.

Changes to legislation: There are currently no known outstanding effects for the Council Regulation (EU) 2018/120. (See end of Document for details)

Article 11 U.K.

Special provisions on allocations of fishing opportunities

- 1 The allocation of fishing opportunities among Member States as set out in this Regulation shall be without prejudice to:
 - a exchanges made pursuant to Article 16(8) of Regulation (EU) No 1380/2013;
 - b deductions and reallocations made pursuant to Article 37 of Regulation (EC) No 1224/2009;
 - c reallocations made pursuant to Article 10(4) of Regulation (EC) No 1006/2008;
 - d additional landings allowed under Article 3 of Regulation (EC) No 847/96 and Article 15(9) of Regulation (EU) No 1380/2013;
 - e quantities withheld in accordance with Article 4 of Regulation (EC) No 847/96 and Article 15(9) of Regulation (EU) No 1380/2013;
 - f deductions made pursuant to Articles 105, 106 and 107 of Regulation (EC) No 1224/2009;
 - g quota transfers and exchanges pursuant to Article 15 of this Regulation.
- 2 Stocks which are subject to precautionary or analytical TACs are identified in Annex I to this Regulation for the purposes of the year-to-year management of TACs and quotas provided for in Regulation (EC) No 847/96.
- 3 Except where otherwise specified in Annex I to this Regulation, Article 3 of Regulation (EC) No 847/96 shall apply to stocks subject to a precautionary TAC and Article 3(2) and (3) and Article 4 of that Regulation shall apply to stocks subject to an analytical TAC.
- 4 Articles 3 and 4 of Regulation (EC) No 847/96 shall not apply where a Member State uses the year-to-year flexibility provided for in Article 15(9) of Regulation (EU) No 1380/2013.

Article 12 U.K.

Closed fishing seasons

1 It shall be prohibited to fish or retain on board any of the following species in the Porcupine Bank during the period from 1 May to 31 May 2018: cod, megrims, anglerfish, haddock, whiting, hake, Norway lobster, plaice, pollack, saithe, skates and rays, common sole, tusk, blue ling, ling and picked dogfish.

For the purposes of this paragraph, the Porcupine Bank shall comprise the geographical area bounded by rhumb lines sequentially joining the following positions:

Point	Latitude	Longitude
1	52° 27′ N	12° 19′ W
2	52° 40′ N	12° 30′ W
3	52° 47′ N	12° 39,600′ W
4	52° 47′ N	12° 56′ W
5	52° 13,5′ N	13° 53,830′ W
6	51° 22′ N	14° 24′ W

Status: Point in time view as at 01/10/2018.

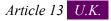
Changes to legislation: There are currently no known outstanding effects for the Council Regulation (EU) 2018/120. (See end of Document for details)

7	51° 22′ N	14° 03′ W
8	52° 10′ N	13° 25′ W
9	52° 32′ N	13° 07,500′ W
10	52° 43′ N	12° 55′ W
11	52° 43′ N	12° 43′ W
12	52° 38,800′ N	12° 37′ W
13	52° 27′ N	12° 23′ W
14	52° 27′ N	12° 19′ W

By way of derogation from the first subparagraph, transit through the Porcupine Bank while carrying on board the species referred to in that subparagraph, shall be permitted in accordance with Article 50(3), (4) and (5) of Regulation (EC) No 1224/2009.

Commercial fishing for sandeel with demersal trawl, seine or similar towed gears with a mesh size of less than 16 mm shall be prohibited in ICES divisions 2a, 3a and ICES subarea 4 from 1 January to 31 March 2018 and from 1 August to 31 December 2018.

The prohibition set out in the first subparagraph shall also apply to third-country vessels authorised to fish for sandeel and associated by-catches in Union waters of ICES subarea 4.



Prohibitions

- 1 It shall be prohibited for Union fishing vessels to fish for, to retain on board, to tranship or to land the following species:
 - a starry ray (*Amblyraja radiata*) in Union waters of ICES divisions 2a, 3a and 7d and ICES subarea 4;
 - b white shark (Carcharodon carcharías) in all waters;
 - c leafscale gulper shark (*Centrophorus squamosus*) in Union waters of ICES division 2a and subarea 4 and in Union and international waters of ICES subareas 1 and 14;
 - d Portuguese dogfish (*Centroscymnus coelolepis*) in Union waters of ICES division 2a and subarea 4 and in Union and international waters of ICES subareas 1 and 14;
 - e basking shark (*Cetorhinus maximus*) in all waters;
 - f kitefin shark (*Dalatias licha*) in Union waters of ICES division 2a and subarea 4 and in Union and international waters of ICES subareas 1 and 14;
 - birdbeak dogfish (*Deania calcea*) in Union waters of ICES division 2a and subarea 4 and in Union and international waters of ICES subareas 1 and 14;
 - h common skate (*Dipturus batis*) complex (*Dipturus* cf. *flossada* and *Dipturus* cf. *intermedia*) in Union waters of ICES division 2a and ICES subareas 3, 4, 6, 7, 8, 9 and 10;
 - i great lanternshark (*Etmopterus princeps*) in Union waters of ICES division 2a and subarea 4 and in Union and international waters of ICES subareas 1 and 14;
 - j smooth lanternshark (*Etmopterus pusillus*) in Union waters of ICES division 2a and subarea 4 and in Union and international waters of ICES subareas 1, 5, 6, 7, 8, 12 and 14;

Status: Point in time view as at 01/10/2018.

Changes to legislation: There are currently no known outstanding effects for the Council Regulation (EU) 2018/120. (See end of Document for details)

- k tope shark (*Galeorhinus galeus*) when taken with longlines in Union waters of ICES division 2a and subarea 4 and in Union and international waters of ICES subareas 1, 5, 6, 7, 8, 12 and 14;
- 1 porbeagle (*Lamna nasus*) in all waters;
- m reef manta ray (*Manta alfredi*) in all waters;
- n giant manta ray (Manta birostris) in all waters;
- o the following species of Mobula rays in all waters:
 - (i) devil fish (Mobula mobular),
 - (ii) lesser Guinean devil ray (Mobula rochebrunei),
 - (iii) spinetail mobula (Mobula japanica),
 - (iv) smoothtail mobula (Mobula thurstoni),
 - (v) longhorned mobula (Mobula eregoodootenkee),
 - (vi) Munk's devil ray (Mobula munkiana),
 - (vii) Chilean devil ray (Mobula tarapacana),
 - (viii) shortfin devil ray (Mobula kuhlii),
 - (ix) lesser devil ray (Mobula hypostoma);
- p the following species of sawfish (*Pristidae*) in all waters:
 - (i) pointed sawfish (*Anoxypristis cuspidata*),
 - (ii) dwarf sawfish (*Pristis clavata*),
 - (iii) smalltooth sawfish (Pristis pectinata),
 - (iv) largetooth sawfish (*Pristis pristis*),
 - (v) green sawfish (*Pristis zijsron*);
- g thornback ray (*Raja clavata*) in Union waters of ICES division 3a;
- r Norwegian skate (*Dipturus nidarosiensis*) in Union waters of ICES divisions 6a, 6b, 7a, 7b, 7c, 7e, 7f, 7g, 7h and 7k;
- s undulate ray (*Raja undulata*) in Union waters of ICES subareas 6 and 10;
- t white skate (Rostroraja alba) in Union waters of ICES subareas 6, 7, 8, 9 and 10;
- u guitarfishes (*Rhinobatidae*) in Union waters of ICES subareas 1, 2, 3, 4, 5, 6, 7, 8, 9, 10 and 12;
- v picked dogfish (*Squalus acanthias*) in Union waters of ICES subareas 2, 3, 4, 5, 6, 7, 8, 9 and 10, with the exception of avoidance programmes as set out in Annex IA;
- w angel shark (Squatina squatina) in Union waters [F2;]
- [F3x whale shark (*Rhincodon typus*) in all waters.]
- When accidentally caught, species referred to in paragraph 1 shall not be harmed. Specimens shall be promptly released.

Textual Amendments

F2 Substituted by Council Regulation (EU) 2018/915 of 25 June 2018 amending Regulation (EU) 2018/120 as regards certain fishing opportunities.

Status: Point in time view as at 01/10/2018.

Changes to legislation: There are currently no known outstanding effects for the Council Regulation (EU) 2018/120. (See end of Document for details)

F3 Inserted by Council Regulation (EU) 2018/915 of 25 June 2018 amending Regulation (EU) 2018/120 as regards certain fishing opportunities.

Article 14 U.K.

Data transmission

When, pursuant to Articles 33 and 34 of Regulation (EC) No 1224/2009, Member States submit to the Commission data relating to landings of quantities of stocks caught, they shall use the stock codes set out in Annex I to this Regulation.

CHAPTER II U.K.

Fishing authorisations in third-country waters

Article 15 U.K.

Fishing authorisations

- 1 The maximum number of fishing authorisations for Union fishing vessels fishing in waters of a third country is set out in Annex III.
- Where one Member State transfers quota to another Member State ('swap') in the fishing areas set out in Annex III to this Regulation on the basis of Article 16(8) of Regulation (EU) No 1380/2013, the transfer shall include an appropriate transfer of fishing authorisations and shall be notified to the Commission. However, the total number of fishing authorisations for each fishing area, as set out in Annex III to this Regulation, shall not be exceeded.

CHAPTER III U.K.

Fishing opportunities in waters of regional fisheries management organisations

Article 16 U.K.

Quota transfers and exchanges

- Where, under the rules of a regional fisheries management organisation ('RFMO'), quota transfers or exchanges between the Contracting Parties to the RFMO are permitted, a Member State ('the Member State concerned') may discuss with a Contracting Party to the RFMO and, as appropriate, establish a possible outline of an intended quota transfer or exchange.
- Upon notification to the Commission by the Member State concerned, the Commission may endorse the outline of the intended quota transfer or exchange that the Member State has discussed with the relevant Contracting Party to the RFMO. Thereupon, the Commission shall express, without undue delay, the consent to be bound by such quota transfer or exchange with the relevant Contracting Party to the RFMO. The Commission shall notify the secretariat of the RFMO of the agreed quota transfer or exchange in accordance with the rules of that organisation.

Changes to legislation: There are currently no known outstanding effects for the Council Regulation (EU) 2018/120. (See end of Document for details)

- 3 The Commission shall inform the Member States of the agreed quota transfer or exchange.
- The fishing opportunities received from or transferred to the relevant Contracting Party to the RFMO under the quota transfer or exchange shall be deemed to be quotas allocated to, or deducted from, the allocation of the Member State concerned, as of the moment that the quota transfer or exchange takes effect in accordance with the terms of the agreement reached with the relevant Contracting Party to the RFMO or in accordance with the rules of the relevant RFMO, as appropriate. Such allocation shall not change the existing distribution key for the purpose of allocating fishing opportunities among Member States in accordance with the principle of relative stability of fishing activities.
- 5 This Article shall apply until 31 January 2019 for quota transfers from a RFMO Contracting Party to the Union and their subsequent allocation to Member States.

Section 1 U.K.

ICCAT Convention Area

Article 17 U.K.

Fishing, farming and fattening capacity limitations

- 1 The number of Union bait boats and trolling boats authorised to fish actively for bluefin tuna between $8\ kg/75\ cm$ and $30\ kg/115\ cm$ in the Eastern Atlantic shall be limited as set out in point 1 of Annex IV.
- The number of Union coastal artisanal fishing vessels authorised to fish actively for bluefin tuna between 8 kg/75 cm and 30 kg/115 cm in the Mediterranean shall be limited as set out in point 2 of Annex IV.
- The number of Union fishing vessels fishing for bluefin tuna in the Adriatic Sea for farming purposes authorised to fish actively for bluefin tuna between 8 kg/75 cm and 30 kg/115 cm shall be limited as set out in point 3 of Annex IV.
- 4 The number and total capacity in gross tonnage of fishing vessels authorised to fish for, retain on board, tranship, transport, or land bluefin tuna in the eastern Atlantic and Mediterranean shall be limited as set out in point 4 of Annex IV.
- 5 The number of traps engaged in the eastern Atlantic and Mediterranean bluefin tuna fishery shall be limited as set out in point 5 of Annex IV.
- The bluefin tuna farming capacity, the fattening capacity and the maximum input of wild caught bluefin tuna allocated to the farms in the eastern Atlantic and Mediterranean shall be limited as set out in point 6 of Annex IV.
- The maximum number of Union fishing vessels authorised to fish for northern albacore as a target species in accordance with Article 12 of Regulation (EC) No 520/2007 shall be limited as set out in point 7 of Annex IV to this Regulation.
- 8 The maximum number of Union fishing vessels of at least 20 metres length that fish for bigeye tuna in the ICCAT Convention Area shall be limited as set out in point 8 of Annex IV.

Changes to legislation: There are currently no known outstanding effects for the Council Regulation (EU) 2018/120. (See end of Document for details)

Article 18 U.K.

Recreational fisheries

Where appropriate, Member States shall allocate a specific share for recreational fisheries from their allocated quotas as set out in Annex ID.

Article 19 U.K.

Sharks

- Retaining on board, transhipping or landing any part or whole carcass of bigeye thresher sharks (*Alopias superciliosus*) in any fishery shall be prohibited.
- 2 It shall be prohibited to undertake a directed fishery for species of thresher sharks of the *Alopias* genus.
- Retaining on board, transhipping or landing any part or whole carcass of hammerhead sharks of the *Sphyrnidae* family (except for the *Sphyrna tiburo*) in association with fisheries in the ICCAT Convention Area shall be prohibited.
- 4 Retaining on board, transhipping or landing any part or whole carcass of oceanic whitetip sharks (*Carcharhinus longimanus*) taken in any fishery shall be prohibited.
- 5 Retaining on board silky sharks (*Carcharhinus falciformis*) taken in any fishery shall be prohibited.

Section 2 U.K.

CCAMLR Convention Area

Article 20 U.K.

Prohibitions and catch limitations

- Direct fishing of the species set out in Part A of Annex V, shall be prohibited in the zones and during the periods set out therein.
- 2 For exploratory fisheries, the TACs and by-catch limits set out in Part B of Annex V, shall apply in the subareas set out therein.

Article 21 U.K.

Exploratory fisheries

1 Member States may participate in longline exploratory fisheries for toothfish (*Dissostichus* spp.) in FAO subareas 88.1 and 88.2 as well as in divisions 58.4.1, 58.4.2 and 58.4.3a outside areas of national jurisdiction in 2018. If a Member State intends to participate in such fisheries, it shall notify the CCAMLR Secretariat in accordance with Articles 7 and 7a of Regulation (EC) No 601/2004 and in any case no later than 1 June 2018.

Status: Point in time view as at 01/10/2018.

Changes to legislation: There are currently no known outstanding effects for the Council Regulation (EU) 2018/120. (See end of Document for details)

- With regard to FAO subareas 88.1 and 88.2 as well as divisions 58.4.1, 58.4.2 and 58.4.3a, TACs and by-catch limits per subarea and division, and their distribution among Small Scale Research Units (SSRUs) within each of them, shall be as set out in Part B of Annex V. Fishing in any SSRU shall cease when the reported catch reaches the specified TAC, and the SSRU shall be closed to fishing for the remainder of the season.
- Fishing shall take place over as large a geographical and bathymetric range as possible to obtain the information necessary to determine fishery potential and to avoid over-concentration of catch and fishing effort. However, fishing in FAO subareas 88.1 and 88.2 as well as in divisions 58.4.1, 58.4.2 and 58.4.3a shall be prohibited in depths less than 550 metres.

Article 22 U.K.

Krill fishery during the 2018/2019 fishing season

- If a Member State intends to fish for krill (*Euphausia superba*) in the CCAMLR Convention Area during the 2018/2019 fishing season, it shall notify the Commission, no later than 1 May 2018, of its intention to fish for krill, using the format laid down in Part C of Annex V to this Regulation. On the basis of the information provided by Member States, the Commission shall submit the notifications to the CCAMLR Secretariat no later than 30 May 2018.
- The notification referred to in paragraph 1 of this Article shall include the information provided for in Article 3 of Regulation (EC) No 601/2004 for each vessel to be authorised by the Member State to participate in the krill fishery.
- A Member State intending to fish for krill in the CCAMLR Convention Area shall notify its intention to do so only in respect of authorised vessels either flying its flag at the time of the notification or flying the flag of another CCAMLR member that are expected, at the time the fishery takes place, to be flying the flag of that Member State.
- 4 Member States shall be entitled to authorise participation in a krill fishery by vessels other than those notified to CCAMLR Secretariat in accordance with paragraphs 1, 2 and 3 of this Article, if an authorised vessel is prevented from participation due to legitimate operational reasons or *force majeure*. In such circumstances the Member States concerned shall immediately inform the CCAMLR Secretariat and the Commission, providing:
 - a full details of the intended replacement vessel(s), including information provided for in Article 3 of Regulation (EC) No 601/2004;
 - b a comprehensive account of the reasons justifying the replacement and any relevant supporting evidence or references.
- 5 Member States shall not authorise a vessel on any CCAMLR illegal, unreported and unregulated (IUU) Vessel List to participate in krill fisheries.

Changes to legislation: There are currently no known outstanding effects for the Council Regulation (EU) 2018/120. (See end of Document for details)

Section 3 U.K.

IOTC Area of Competence

Article 23 U.K.

Limitation of fishing capacity of vessels fishing in the IOTC Area of Competence

- The maximum number of Union fishing vessels fishing for tropical tunas in the IOTC Area of Competence and the corresponding capacity in gross tonnage shall be as set out in point 1 of Annex VI.
- The maximum number of Union fishing vessels fishing for swordfish (*Xiphias gladius*) and albacore (*Thunnus alalunga*) in the IOTC Area of Competence and the corresponding capacity in gross tonnage shall be as set out in point 2 of Annex VI.
- 3 Member States may re-allocate vessels assigned to one of the two fisheries referred to in paragraphs 1 and 2 to the other fishery, provided that they can demonstrate to the Commission that this change does not lead to an increase of fishing effort on the fish stocks involved.
- 4 Member States shall ensure that, where there is a proposed transfer of capacity to their fleet, vessels to be transferred are on the IOTC Record of Vessels or on the record of vessels of other tuna RFMOs. Furthermore, no vessels featuring on the list of vessels engaged in IUU fishing activities of any RFMO may be transferred.
- 5 Member States may only increase their fishing capacity beyond the ceilings referred to in paragraphs 1 and 2 within the limits set out in the development plans submitted to the IOTC.

Article 24 U.K.

Drifting FADs and supply vessels

- 1 A purse-seine vessel shall not deploy more than 350 active drifting FADs at any time.
- The number of supply vessels shall be no more than one supply vessel in support of not less than two purse-seine vessels, all flying the flag of the same Member State. This provision shall not apply to Member States using only one supply vessel.
- 3 A single purse seine vessel shall not be supported by more than one single supply vessel of the same flag State at any time.
- 4 As from 1 January 2018, no new or additional supply vessel shall be registered in the IOTC Record of Authorised Vessels.

Article 25 U.K.

Sharks

- Retaining on board, transhipping or landing any part or whole carcass of thresher sharks of all the species of the *Alopiidae* family in any fishery shall be prohibited.
- 2 Retaining on board, transhipping or landing any part or whole carcass of oceanic whitetip sharks (*Carcharhinus longimanus*) in any fishery shall be prohibited, except for vessels under 24 metres overall length engaged solely in fishing operations within the Exclusive

Status: Point in time view as at 01/10/2018.

Changes to legislation: There are currently no known outstanding effects for the Council Regulation (EU) 2018/120. (See end of Document for details)

Economic Zone (EEZ) of the Member State whose flag they fly, and provided that their catch is destined solely for local consumption.

When accidentally caught, species referred to in paragraphs 1 and 2 shall not be harmed. Specimens shall be promptly released.

Section 4 U.K.

SPRFMO Convention Area

Article 26 U.K.

Pelagic fisheries

- Only Member States having actively exercised pelagic fisheries activities in the SPRFMO Convention Area in 2007, 2008 or 2009 may fish for pelagic stocks in that area in accordance with the TACs set out in Annex IJ.
- 2 Member States referred to in paragraph 1 shall limit the total level of gross tonnage of vessels flying their flag and fishing for pelagic stocks in 2017 to the total Union level of 78 600 gross tonnage in that area.
- The fishing opportunities set out in Annex IJ may only be used under the condition that Member States send to the Commission the list of vessels actively fishing or engaged in transhipment in the SPRFMO Convention Area, records from vessel monitoring systems, monthly catch reports and, where available, port calls, at the latest by the fifth day of the following month, with the aim of communicating that information to the SPRFMO Secretariat.

Article 27 U.K.

Bottom fisheries

- 1 Member States shall limit their bottom fishing catch or effort in 2017 in the SPRFMO Convention Area to those parts of the Convention Area where bottom fishing has occurred from 1 January 2002 to 31 December 2006 and to a level that does not exceed the annual average levels of catches or effort parameters in that period. They may fish beyond the track record only if SPRFMO endorses their plan to fish beyond the track record.
- Member States without a track record in bottom fishing catch or effort in the SPRFMO Convention Area over the period from 1 January 2002 to 31 December 2006 shall not fish, unless SPRFMO endorses their plan to fish without the track record.

Changes to legislation: There are currently no known outstanding effects for the Council Regulation (EU) 2018/120. (See end of Document for details)

Section 5 U.K.

IATTC Convention Area

Article 28 U.K.

Purse-seine fisheries

- 1 Fishing by purse-seine vessels for yellowfin tuna (*Thunnus albacares*), bigeye tuna (*Thunnus obesus*) and skipjack tuna (*Katsuwonus pelamis*) shall be prohibited:
 - a from 29 July 00:00 hours to 8 October 2018 24:00 hours or from 9 November 2018 00:00 hours to 19 January 2019 24:00 hours in the area defined by the following limits:
 - the Pacific coastlines of the Americas,
 - longitude 150° W,
 - latitude 40° N,
 - latitude 40° S;
 - b from 9 October 2018 00:00 hours to 8 November 2018 24:00 hours in the area defined by the following limits:
 - longitude 96° W,
 - longitude 110° W,
 - latitude 4° N,
 - latitude 3° S.
- For each of their vessels, Member States concerned shall notify to the Commission before 1 April 2018 the selected period of closure referred to in paragraph 1. All the purse-seine vessels of the Member States concerned shall stop purse-seine fishing in the areas defined in paragraph 1 during the selected period.
- Purse-seine vessels fishing for tuna in the IATTC Convention Area shall retain on board and then land or tranship all yellowfin, bigeye and skipjack tuna caught.
- 4 Paragraph 3 shall not apply in the following cases:
 - a where the fish is considered unfit for human consumption for reasons other than size; or
 - b during the final set of a trip when there may be insufficient well space remaining to accommodate all the tuna caught in that set.

Article 29 U.K.

Drifting FADs

- 1 A purse-seine vessel shall not have more than 450 FADs active at any time in the IATTC Convention Area. A FAD is considered active when it is deployed at sea, starts transmitting its location and is being tracked by the vessel, its owner or operator. A FAD shall only be activated on board a purse-seine vessel.
- A purse-seine vessel may not deploy FADs during 15 days before the start of the selected closure period set out in Article 28(1)(a) and it shall recover the same number of FADs as initially deployed within 15 days prior to the start of the closure period.

Status: Point in time view as at 01/10/2018.

Changes to legislation: There are currently no known outstanding effects for the Council Regulation (EU) 2018/120. (See end of Document for details)

Member States shall report to the Commission, on a monthly basis, daily information on all active FADs as required by the IATTC. The reports shall be submitted with a delay of at least 60 days, but not longer than 75 days. The Commission shall transmit that information to the IATTC Secretariat without delay.

Article 30 U.K.

Catch limits for bigeye tuna in long-line fisheries

The total annual catches of bigeye tuna by longline vessels of each Member State in the IATTC Convention Area shall not exceed 500 metric tons or their respective yearly catches of bigeye tuna in 2001.

Article 31 U.K.

Prohibition of fishing for oceanic whitetip sharks

- It shall be prohibited to fish for oceanic whitetip sharks (*Carcharhinus longimanus*) in the IATTC Convention Area, and to retain on board, to tranship, to store, to offer to sell, to sell or to land any part or whole carcass of oceanic whitetip sharks caught in that area.
- When accidentally caught, the species referred to in paragraph 1 shall not be harmed. Specimens shall be promptly released by vessel operators.
- Wessel operators shall:
 - a record the number of releases with indication of status (dead or alive);
 - b report the information specified in point (a) to the Member State of which they are nationals. Member States shall transmit the information collected during the previous year to the Commission by 31 January.

Article 32 U.K.

Prohibition of fishing for Mobulid rays

It shall be prohibited for Union fishing vessels in the IATTC Convention Area to fish for, to retain on board, to tranship, to land, to store, to offer to sell or to sell any part or whole carcass of Mobulid rays (family *Mobulidae*, which includes the genera *Manta* and *Mobula*). As soon as Union fishing vessels notice that Mobulid rays have been caught, Union fishing vessels shall, wherever possible, promptly release them alive and unharmed.

Changes to legislation: There are currently no known outstanding effects for the Council Regulation (EU) 2018/120. (See end of Document for details)

Section 6 U.K.

SEAFO Convention Area

Article 33 U.K.

Prohibition of fishing for deep water sharks

Directed fishing for the following deep water sharks in the SEAFO Convention Area shall be prohibited:

- ghost catshark (*Apristurus manis*),
- blurred smooth lanternshark (*Etmopterus bigelowi*),
- shorttail lanternshark (*Etmopterus brachyurus*),
- great lanternshark (*Etmopterus princeps*),
- smooth lanternshark (*Etmopterus pusillus*),
- skates (*Rajidae*),
- velvet dogfish (Scymnodon squamulosus),
- deep-sea sharks of the Selachimorpha super-order,
- picked dogfish (*Squalus acanthias*).

Section 7 U.K.

WCPFC Convention Area

Article 34 U.K.

Conditions for bigeye tuna, yellowfin tuna, skipjack tuna and south Pacific albacore fisheries

- 1 Member States shall ensure that the number of fishing days allocated to purse-seine vessels fishing for bigeye tuna (*Thunnus obesus*), yellowfin tuna (*Thunnus albacares*) and skipjack tuna (*Katsuwonus pelamis*) in the part of the WCPFC Convention Area located in the high seas between 20° N and 20° S does not exceed 403 days.
- 2 Union fishing vessels shall not target south Pacific albacore (*Thunnus alalunga*) in the WCPFC Convention Area south of 20° S.
- 3 Member States shall ensure that catches of bigeye tuna (*Thunnus obesus*) by longliners do not exceed 2 000 tonnes in 2018.

Article 35 U.K.

Management of fishing with FADs

- 1 In the part of the WCPFC Convention Area located between 20° N and 20° S, it shall be prohibited for purse-seine vessels to deploy, service or set on FADs between 00:00 hours of 1 July 2018 and 24:00 hours of 30 September 2018.
- 2 In addition to the prohibition set in paragraph 1, it shall be prohibited to set on FADs on the high seas of the WCPFC Convention Area, between 20° N and 20° S, for an additional two

Status: Point in time view as at 01/10/2018.

Changes to legislation: There are currently no known outstanding effects for the Council Regulation (EU) 2018/120. (See end of Document for details)

months: either from 00:00 hours of 1 April 2018 to 24:00 hours of 31 May 2018, or from 00:00 hours of 1 November 2018 to 24:00 hours of 31 December 2018. The choice for the additional two months shall be notified to the Commission before 31 January 2018.

- 3 Paragraph 2 shall not apply in the following cases:
 - a in the final set of a trip, if the vessel has insufficient well space left to accommodate all fish;
 - b where the fish is unfit for human consumption for reasons other than size; or
 - c when a serious malfunction of freezer equipment occurs.
- 4 Member States shall ensure that each of its purse-seine vessels have deployed at sea, at any time, no more than 350 FADs with activated instrumented buoys. The buoy shall be activated exclusively onboard a vessel.
- 5 All purse-seine vessels fishing in the part of the WCPFC Convention Area referred to in paragraph 1 shall retain onboard and land or tranship all bigeye, yellowfin and skipjack tuna caught.

Article 36 U.K.

Limitations to the number of Union fishing vessels authorised to fish for swordfish

The maximum number of Union fishing vessels authorised to fish for swordfish (*Xiphias gladius*) in areas south of 20° S of the WCPFC Convention Area shall be as set out in Annex VII.

Article 37 U.K.

Catch limits for swordfish in long-line fisheries south of 20°S

Member States shall ensure that catches of swordfish (*Xiphias gladius*) south of 20°S by long-liners do not exceed in 2018 the limit set out in Annex IH. Member States shall also ensure that there is no shift of the fishing effort for swordfish to the area north of the 20°S, as a result of that measure.

Article 38 U.K.

Silky sharks and oceanic whitetip sharks

- Retaining on board, transhipping, storing or landing any part or whole carcass of the following species in the WCPFC Convention Area shall be prohibited:
 - a silky sharks (Carcharhinus falciformis),
 - b oceanic whitetip sharks (Carcharhinus longimanus).
- When accidentally caught, species referred to in paragraph 1 shall not be harmed. Specimens shall be promptly released.

Changes to legislation: There are currently no known outstanding effects for the Council Regulation (EU) 2018/120. (See end of Document for details)

Article 39 U.K.

Overlap area between IATTC and WCPFC

- Vessels listed exclusively in the WCPFC register shall apply the measures set out in this Section when fishing in the overlap area between IATTC and WCPFC as defined in Article 4(s).
- 2 Vessels listed in both the WCPFC register and the IATTC register and vessels listed exclusively in the IATTC register shall apply the measures set out in Article 28(1)(a), (2), (3) and (4) and Articles 29, 30 and 31 when fishing in the overlap area between IATTC and WCPFC as defined in Article 4(s).

Section 8 U.K.

GFCM Agreement Area

Article 40 U.K.

Small pelagic stocks in geographical subareas 17 and 18

- 1 Catches of small pelagic stocks by Union fishing vessels in the geographical subareas 17 and 18 shall not exceed the levels exerted in 2014, reported in accordance with Article 24 of Regulation (EU) No 1343/2011, as set out in Annex IL to this Regulation.
- 2 Union fishing vessels targeting small pelagic stocks in geographical subareas 17 and 18 shall not exceed 180 fishing days per year. Within that total of 180 fishing days, a maximum of 144 fishing days targeting sardine and a maximum of 144 fishing days targeting anchovy shall apply.

Section 9 U.K.

Bering Sea

Article 41 U.K.

Prohibition on fishing in the high seas of the Bering Sea

Fishing for pollock (*Theragra chalcogramma*) in the high seas of the Bering Sea shall be prohibited.

Status: Point in time view as at 01/10/2018.

Changes to legislation: There are currently no known outstanding effects for the Council Regulation (EU) 2018/120. (See end of Document for details)

TITLE III U.K.

FISHING OPPORTUNITIES FOR THIRD-COUNTRY VESSELS IN UNION WATERS

Article 42 U.K.

TACs

Fishing vessels flying the flag of Norway and fishing vessels registered in the Faroe Islands shall be authorised to make catches in Union waters within the TACs set out in Annex I to this Regulation and shall be subject to the conditions provided for in this Regulation and in Chapter III of Regulation (EC) No 1006/2008.

Article 43 U.K.

Fishing authorisations

Fishing vessels flying the flag of Venezuela shall be subject to the conditions provided for in this Regulation and in Chapter III of Regulation (EC) No 1006/2008. The maximum number of fishing authorisations for third-country vessels fishing in Union waters shall be as set out in Annex VIII to this Regulation.

Article 44 U.K.

Conditions for landing catches and by-catches

The conditions specified in Article 7 shall apply to catches and by-catches of third-country vessels fishing under the authorisations specified in Article 43.

Article 45 U.K.

Prohibitions

- 1 It shall be prohibited for third-country vessels to fish for, to retain on board, to tranship or to land the following species whenever they are found in Union waters:
 - a starry ray (*Amblyraja radiata*) in Union waters of ICES divisions 2a, 3a and 7d and ICES subarea 4;
 - b the following species of sawfish in Union waters:
 - (i) pointed sawfish (*Anoxypristis cuspidata*),
 - (ii) dwarf sawfish (*Pristis clavata*),
 - (iii) smalltooth sawfish (Pristis pectinata),
 - (iv) largetooth sawfish (*Pristis pristis*),
 - (v) green sawfish (*Pristis zijsron*);
 - c basking shark (*Cetorhinus maximus*) and white shark (*Carcharodon carcharias*) in Union waters;

Changes to legislation: There are currently no known outstanding effects for the Council Regulation (EU) 2018/120. (See end of Document for details)

- d common skate (*Dipturus batis*) complex (*Dipturus* cf. *flossada* and *Dipturus* cf. *intermedia*) in Union waters of ICES division 2a and ICES subareas 3, 4, 6, 7, 8, 9 and 10;
- tope shark (*Galeorhinus galeus*) when taken with longlines in Union waters of ICES division 2a and ICES subareas 1, 4, 5, 6, 7, 8, 12 and 14;
- f smooth lanternshark (*Etmopterus pusillus*) in Union waters of ICES division 2a and ICES subareas 1, 4, 5, 6, 7, 8, 12 and 14;
- g kitefin shark (*Dalatias licha*), birdbeak dogfish (*Deania calcea*), leafscale gulper shark (*Centrophorus squamosus*), great lanternshark (*Etmopterus princeps*) and Portuguese dogfish (*Centroscymnus coelolepis*) in Union waters of ICES division 2a and ICES subareas 1, 4 and 14;
- h porbeagle (*Lamna nasus*) in Union waters;
- i reef manta ray (Manta alfredi) in Union waters;
- j giant manta ray (Manta birostris) in Union waters;
- k the following species of Mobula rays in Union waters:
 - (i) devil fish (Mobula mobular),
 - (ii) lesser Guinean devil ray (Mobula rochebrunei),
 - (iii) spinetail mobula (Mobula japanica),
 - (iv) smoothtail mobula (Mobula thurstoni),
 - (v) longhorned mobula (Mobula eregoodootenkee),
 - (vi) Munk's devil ray (Mobula munkiana),
 - (vii) Chilean devil ray (*Mobula tarapacana*),
 - (viii) shortfin devil ray (*Mobula kuhlii*),
 - (ix) lesser devil ray (Mobula hypostoma);
- 1 hornback ray (*Raja clavata*) in Union waters of ICES division 3a;
- m Norwegian skate (*Dipturus nidarosiensis*) in Union waters of ICES divisions 6a, 6b, 7a, 7b, 7c, 7e, 7f, 7g, 7h and 7k;
- n undulate ray (*Raja undulata*) in Union waters of ICES subareas 6, 9 and 10 and white skate (*Rostroraja alba*) in Union waters of ICES subareas 6, 7, 8, 9 and 10;
- o guitarfishes (*Rhinobatidae*) in Union waters of ICES subareas 1, 2, 3, 4, 5, 6, 7, 8, 9, 10 and 12;
- p picked dogfish (*Squalus acanthias*) in Union waters of ICES subareas 2, 3, 4, 5, 6, 7, 8, 9 and 10;
- q angel shark (Squatina squatina) in Union waters[F2;]
- [F3r whale shark (*Rhincodon typus*) in Union waters.]
- When accidentally caught, the species referred to in paragraph 1 shall not be harmed. Specimens shall be promptly released.

Textual Amendments

F2 Substituted by Council Regulation (EU) 2018/915 of 25 June 2018 amending Regulation (EU) 2018/120 as regards certain fishing opportunities.

TITLE V

Document Generated: 2023-12-10

Status: Point in time view as at 01/10/2018.

Changes to legislation: There are currently no known outstanding effects for the Council Regulation (EU) 2018/120. (See end of Document for details)

F3 Inserted by Council Regulation (EU) 2018/915 of 25 June 2018 amending Regulation (EU) 2018/120 as regards certain fishing opportunities.

TITLE IV U.K.

FISHING OPPORTUNITIES FOR 2017

Article 46 U.K.

Amendment to Regulation (EU) 2017/127

The fishing opportunities table for turbot and brill in Union waters of IIa and IV in Annex IA to Regulation (EU) 2017/127 is replaced by the following table:

Species:	Turbot and brill Psetta maxima and Scopthalmus rhombus		Zone:	Union waters of IIa and IV(T/ B/2AC4-C)
Belgium		434		
Denmark		928		
Germany		237		
France		112		
The Netherlands		3 291		
Sweden		7		
United Kingdom		915		
Union		5 924		
TAC		5 924		Precautionary TAC

TITLE V U.K.

FINAL PROVISIONS

Article 47 U.K.

Committee procedure

- 1 The Commission shall be assisted by the Committee for Fisheries and Aquaculture established by Regulation (EU) No 1380/2013. That committee shall be a committee within the meaning of Regulation (EU) No 182/2011.
- Where reference is made to this paragraph, Article 5 of Regulation (EU) No 182/2011 shall apply.

Status: Point in time view as at 01/10/2018.

Changes to legislation: There are currently no known outstanding effects for the Council Regulation (EU) 2018/120. (See end of Document for details)

Article 48 U.K.

Transitional provision

Article 9, Article 11(2), Articles 13, 19, 20, 25, 31, 32, 33, 38, 41 and 45 shall continue to apply, *mutatis mutandis*, in 2019 until the entry into force of the Regulation fixing the fishing opportunities for 2019.

Article 49 U.K.

Entry into force

This Regulation shall enter into force on the day following that of its publication in the *Official Journal of the European Union*.

It shall apply from 1 January 2018.

However, Article 8 shall apply from 1 February 2018 and Article 46 shall apply retroactively from 1 January 2017.

The provisions on fishing opportunities set out in Articles 20, 21 and 22 and Annexes IE and V for certain stocks in the CCAMLR Convention Area shall apply from 1 December 2017.

This Regulation shall be binding in its entirety and directly applicable in all Member States.

Changes to legislation: There are currently no known outstanding effects for the Council Regulation (EU) 2018/120. (See end of Document for details)

ANNEX I U.K.

TACs APPLICABLE TO UNION FISHING VESSELS IN AREAS WHERE TACS EXIST BY SPECIES AND BY AREA

The tables in Annexes IA, IB, IC, ID, IE, IF, IG, IJ, IK and IL set out the TACs and quotas (in tonnes live weight, except where otherwise specified) by stock, and, where appropriate, the conditions functionally linked thereto.

All fishing opportunities set out in this Annex shall be subject to the rules set out in Regulation (EC) No 1224/2009⁽³²⁾, and in particular Articles 33 and 34 of that Regulation.

The references to fishing zones are references to ICES zones, unless otherwise specified. Within each area, fish stocks are referred to following the alphabetical order of the Latin names of the species. Only Latin names identify species for regulatory purposes; vernacular names are provided for ease of reference.

For the purposes of this Regulation, the following comparative table of Latin names and common names is provided:

Scientific name	Alpha-3 code	Common name
Amblyraja radiata	RJR	Starry ray
Ammodytes spp.	SAN	Sandeels
Argentina silus	ARU	Greater silver smelt
Beryx spp.	ALF	Alfonsinos
Brosme brosme	USK	Tusk
Caproidae	BOR	Boarfish
Centrophorus squamosus	GUQ	Leafscale gulper shark
Centroscymnus coelolepis	CYO	Portuguese dogfish
Chaceon spp.	GER	Deep sea red crab
Chaenocephalus aceratus	SSI	Blackfin icefish
Champsocephalus gunnari	ANI	Mackerel icefish
Channichthys rhinoceratus	LIC	Unicorn icefish
Chionoecetes spp.	PCR	Snow crab
Clupea harengus	HER	Herring
Coryphaenoides rupestris	RNG	Roundnose grenadier
Dalatias licha	SCK	Kitefin shark
Deania calcea	DCA	Birdbeak dogfish
Dicentrarchus labrax	BSS	European seabass
Dipturus batis (Dipturus cf. flossada and Dipturus cf. intermedia)	RJB	Common skate complex
Dissostichus eleginoides	TOP	Patagonian toothfish

Status: Point in time view as at 01/10/2018.

Changes to legislation: There are currently no known outstanding effects for the Council Regulation (EU) 2018/120. (See end of Document for details)

Dissostichus mawsoni	TOA	Antarctic toothfish
Dissostichus spp.	TOT	Toothfish
Engraulis encrasicolus	ANE	Anchovy
Etmopterus princeps	ETR	Great lanternshark
Etmopterus pusillus	ETP	Smooth lanternshark
Euphausia superba	KRI	Krill
Gadus morhua	COD	Cod
Galeorhinus galeus	GAG	Tope shark
Glyptocephalus cynoglossus	WIT	Witch flounder
Hippoglossoides platessoides	PLA	American plaice
Hippoglossus hippoglossus	HAL	Atlantic halibut
Hoplostethus atlanticus	ORY	Orange roughy
Illex illecebrosus	SQI	Shortfin squid
Lamna nasus	POR	Porbeagle
Lepidorhombus spp.	LEZ	Megrims
Leucoraja naevus	RJN	Cuckoo ray
Limanda ferruginea	YEL	Yellowtail flounder
Lophiidae	ANF	Anglerfish
Macrourus spp.	GRV	Grenadiers
Makaira nigricans	BUM	Blue marlin
Mallotus villosus	CAP	Capelin
Manta birostris	RMB	Giant manta ray
Martialia hyadesi	SQS	Squid
Melanogrammus aeglefinus	HAD	Haddock
Merlangius merlangus	WHG	Whiting
Merluccius merluccius	HKE	Hake
Micromesistius poutassou	WHB	Blue whiting
Microstomus kitt	LEM	Lemon sole
Molva dypterygia	BLI	Blue ling
Molva molva	LIN	Ling
Nephrops norvegicus	NEP	Norway lobster
Notothenia gibberifrons	NOG	Humped rockcod
Notothenia rossii	NOR	Marbled rockcod
Notothenia squamifrons	NOS	Grey rockcod

Status: Point in time view as at 01/10/2018.

Changes to legislation: There are currently no known outstanding effects for the Council Regulation (EU) 2018/120. (See end of Document for details)

Pandalus borealis	PRA	Northern prawn
Paralomis spp.	PAI	Crabs
Penaeus spp.	PEN	'Penaeus' shrimps
Pleuronectes platessa	PLE	Plaice
Pleuronectiformes	FLX	Flatfish
Pollachius pollachius	POL	Pollack
Pollachius virens	POK	Saithe
Psetta maxima	TUR	Turbot
Pseudochaenichthys georgianus	SGI	South Georgia icefish
Pseudopentaceros spp.	EDW	Pelagic armourhead
Raja alba	RJA	White skate
Raja brachyura	RJH	Blonde ray
Raja circularis	RJI	Sandy ray
Raja clavata	RJC	Thornback ray
Raja fullonica	RJF	Shagreen ray
Raja (Dipturus) nidarosiensis	JAD	Norwegian skate
Raja microocellata	RJE	Small-eyed ray
Raja montagui	RJM	Spotted ray
Raja undulata	RJU	Undulate ray
Rajiformes	SRX	Skates and rays
Reinhardtius hippoglossoides	GHL	Greenland halibut
Sardina pilchardus	PIL	Sardine
Scomber scombrus	MAC	Mackerel
Scophthalmus rhombus	BLL	Brill
Sebastes spp.	RED	Redfish
Solea solea	SOL	Common sole
Solea spp.	SOO	Sole
Sprattus sprattus	SPR	Sprat
Squalus acanthias	DGS	Picked dogfish
Tetrapturus albidus	WHM	White marlin
Thunnus maccoyii	SBF	Southern bluefin tuna
Thunnus obesus	BET	Bigeye tuna
Thunnus thynnus	BFT	Bluefin tuna

Status: Point in time view as at 01/10/2018.

Changes to legislation: There are currently no known outstanding effects for the Council Regulation (EU) 2018/120. (See end of Document for details)

Trachurus murphyi	CJM	Jack mackerel
Trachurus spp.	JAX	Horse mackerel
Trisopterus esmarkii	NOP	Norway pout
Urophycis tenuis	HKW	White hake
Xiphias gladius	SWO	Swordfish

The following comparative table of common names and Latin names is provided exclusively for explanatory purposes:

Common name	Alpha-3 code	Scientific name
Alfonsinos	ALF	Beryx spp.
American plaice	PLA	Hippoglossoides platessoides
Anchovy	ANE	Engraulis encrasicolus
Anglerfish	ANF	Lophiidae
Antarctic toothfish	TOA	Dissostichus mawsoni
Atlantic halibut	HAL	Hippoglossus hippoglossus
Bigeye tuna	BET	Thunnus obesus
Birdbeak dogfish	DCA	Deania calcea
Blackfin icefish	SSI	Chaenocephalus aceratus
Blonde ray	RJH	Raja brachyura
Blue ling	BLI	Molva dypterygia
Blue marlin	BUM	Makaira nigricans
Blue whiting	WHB	Micromesistius poutassou
Bluefin tuna	BFT	Thunnus thynnus
Boarfish	BOR	Caproidae
Brill	BLL	Scophthalmus rhombus
Capelin	CAP	Mallotus villosus
Cod	COD	Gadus morhua
Common skate complex	RJB	Dipturus batis (Dipturus cf. flossada and Dipturus cf. intermedia)
Common sole	SOL	Solea solea
Crabs	PAI	Paralomis spp.
Cuckoo ray	RJN	Leucoraja naevus
Deep sea red crab	GER	Chaceon spp.
Flatfish	FLX	Pleuronectiformes

Status: Point in time view as at 01/10/2018.

Changes to legislation: There are currently no known outstanding effects for the Council Regulation (EU) 2018/120. (See end of Document for details)

Ciont monto roy	RMB	Manta birostris
Giant manta ray		
Great lanternshark	ETR	Etmopterus princeps
Greater silver smelt	ARU	Argentina silus
Greenland halibut	GHL	Reinhardtius hippoglossoides
Grenadiers	GRV	Macrourus spp.
Grey rockcod	NOS	Notothenia squamifrons
Haddock	HAD	Melanogrammus aeglefinus
Hake	HKE	Merluccius merluccius
Herring	HER	Clupea harengus
Horse mackerel	JAX	Trachurus spp.
Humped rockcod	NOG	Notothenia gibberifrons
Jack mackerel	CJM	Trachurus murphyi
Kitefin shark	SCK	Dalatias licha
Krill	KRI	Euphausia superba
Leafscale gulper shark	GUQ	Centrophorus squamosus
Lemon sole	LEM	Microstomus kitt
Ling	LIN	Molva molva
Mackerel	MAC	Scomber scombrus
Mackerel icefish	ANI	Champsocephalus gunnari
Marbled rockcod	NOR	Notothenia rossii
Megrims	LEZ	Lepidorhombus spp.
Northern prawn	PRA	Pandalus borealis
Norway lobster	NEP	Nephrops norvegicus
Norway pout	NOP	Trisopterus esmarkii
Norwegian skate	JAD	Raja (Dipturus) nidarosiensis
Orange roughy	ORY	Hoplostethus atlanticus
Patagonian toothfish	TOP	Dissostichus eleginoides
Pelagic armourhead	EDW	Pseudopentaceros spp.
'Penaeus' shrimps	PEN	Penaeus spp.
Picked dogfish	DGS	Squalus acanthias
Plaice	PLE	Pleuronectes platessa
Pollack	POL	Pollachius pollachius
Porbeagle	POR	Lamna nasus
Portuguese dogfish	CYO	Centroscymnus coelolepis

Status: Point in time view as at 01/10/2018.

Changes to legislation: There are currently no known outstanding effects for the Council Regulation (EU) 2018/120. (See end of Document for details)

Redfish	RED	Sebastes spp.
Roundnose grenadier	RNG	Coryphaenoides rupestris
Saithe	POK	Pollachius virens
Sandeels	SAN	Ammodytes spp.
Sandy ray	RJI	Raja circularis
Sardine	PIL	Sardina pilchardus
European seabass	BSS	Dicentrarchus labrax
Shagreen ray	RJF	Raja fullonica
Shortfin squid	SQI	Illex illecebrosus
Skates and rays	SRX	Rajiformes
Small-eyed ray	RJE	Raja microocellata
Smooth lanternshark	ETP	Etmopterus pusillus
Snow crab	PCR	Chionoecetes spp.
Sole	SOO	Solea spp.
South Georgia icefish	SGI	Pseudochaenichthys georgianus
Southern bluefin tuna	SBF	Thunnus maccoyii
Spotted ray	RJM	Raja montagui
Sprat	SPR	Sprattus sprattus
Squid	SQS	Martialia hyadesi
Starry ray	RJR	Amblyraja radiata
Swordfish	SWO	Xiphias gladius
Thornback ray	RJC	Raja clavata
Toothfish	TOT	Dissostichus spp.
Tope shark	GAG	Galeorhinus galeus
Turbot	TUR	Psetta maxima
Tusk	USK	Brosme brosme
Undulate ray	RJU	Raja undulata
Unicorn icefish	LIC	Channichthys rhinoceratus
White hake	HKW	Urophycis tenuis
White marlin	WHM	Tetrapturus albidus
White skate	RJA	Raja alba
Whiting	WHG	Merlangius merlangus
Witch flounder	WIT	Glyptocephalus cynoglossus

Status: Point in time view as at 01/10/2018.

Changes to legislation: There are currently no known outstanding effects for the Council Regulation (EU) 2018/120. (See end of Document for details)

Yellowtail flounder	YEL	Limanda ferruginea

ANNEX IA U.K.

SKAGERRAK, KATTEGAT, ICES SUBAREAS 1, 2, 3, 4, 5, 6, 7, 8, 9, 10, 12 AND 14, UNION WATERS OF CECAF, FRENCH GUIANA WATERS

[F4Species:	Sandeel and associated by-catches Ammodytes spp.		Zone:	Union waters of 2a, 3a and 4 ^a
Denmark		195 875в		
United Kingdom		4 282 ^b		
Germany		300 ^b		
Sweden		7 193 ^b		
Union		207 650		
TAC		207 650		Analytical TAC Article 3 of Regulation (EC) No 847/96 shall not apply Article 4 of Regulation (EC) No 847/96 shall not apply]

a Excluding waters within six nautical miles of the UK baselines at Shetland, Fair Isle and Foula.

Special condition:

within the limits of the abovementioned quotas, no more than the quantities given below may be taken in the following sandeel management areas, as defined in Annex IID:

ZoneUnion v	ZoneUnion waters of sandeel management areas						
	1r	2r ^c	3r	4	5r	6	7r
	(SAN/234_11	R) (SAN/234_21	R) (SAN/234_31	R) (SAN/234_4)	(SAN/234_5I	R) (SAN/234_6)	(SAN/234_7R)
Denmark	126 837	4 717	8 177	55 979	0	165	0
United Kingdom	2 772	103	179	1 224	0	4	0
Germany	194	7	13	86	0	0	0
Sweden	4 658	173	300	2 056	0	6	0
Union	134 461	5 000	8 669	59 345	0	175	0
Total	134 461	5 000	8 669	59 345	0	175	0

c In management area 2r the TAC may only be fished as a monitoring TAC with an associated sampling protocol for the fishery.

b Up to 2 % of the quota may consist of by-catches of whiting and mackerel (OT1/*2A3A4). By-catches of whiting and mackerel counted against the quota pursuant to this provision and by-catches of species counted against the quota pursuant to Article 15(8) of Regulation (EU) No 1380/2013 shall, together, not exceed 9 % of the quota.

Status: Point in time view as at 01/10/2018.

Changes to legislation: There are currently no known outstanding effects for the Council Regulation (EU) 2018/120. (See end of Document for details)

Textual Amendments

F4 Substituted by Council Regulation (EU) 2018/511 of 23 March 2018 amending Regulation (EU) 2018/120 as regards certain fishing opportunities.

Species:	Greater silver smelt Argentina silus		Zone:	Union and international waters of 1 and 2(ARU/1/2.)
Germany		24		
France		8		
The Netherlands		19		
United Kingdom		39		
Union	!	90		
TAC	!	90		Precautionary TAC
[F4Species: Greater silver s silus		elt <i>Argentina</i>	Zone:	Union waters of 3a and 4(ARU/3A4-C)
Denmark		1 093		,
Germany		11		
France		8		
Ireland		8		
The Netherlands		51		
Sweden		43		
United Kingdom	:	20		
Union		1 234		
TAC		1 234		Precautionary TAC]
Species:	Greater silver smelt <i>Argentina</i> silus		Zone:	Union and international waters of 5, 6 and 7(ARU/567.)
Germany	:	355		
France		7		
Ireland		329		
The Netherlands		3 710		

Status: Point in time view as at 01/10/2018.

United Kingdom	2	60		
Union	4	661		
TAC	4	661		Precautionary TAC
Species:	TuskBrosme brosme		Zone:	Union and international waters of 1, 2 and 14(USK/1214EI)
Germany	6	a		
France	6	a		
United Kingdom	6	a		
Others	3	a		
Union	2	1ª		
TAC	2	1		Precautionary TAC
a Exclusively for by-	catches. No directed fisheries	s are permitted	under this quota.	
[F4Species:	Tusk <i>Brosme brosn</i>	ne	Zone:	3a(USK/03A.)
Denmark	1	5		
Sweden	8			
Germany	8			
Union	3	1		
TAC	3	1		Precautionary TAC Article 7(2) of this Regulation applies]
Species:	TuskBrosme brosme		Zone:	Union waters of 4(USK/04-C.)
Denmark	6	8		
Germany	2	0		
France	4	7		
Sweden	7			
United Kingdom	1	02		
Others	7	a		
a Exclusively for by-	catches. No directed fisheries	s are permitted	under this quota.	

Union		251			
TAC		251			Precautionary TAC Article 7(2) of this Regulation applies
a Exclusively for by-	catches. No directed fishe	ries are permitte	d under th	nis quota.	
[F4Species:	TuskBrosme bro	sme		Zone:	Union and international waters of 5, 6 and 7(USK/567EI.)
Germany		17			
Spain		60			
France		705			
Ireland		68			
United Kingdom		340			
Others		17°			
Union		1 207			
Norway		2 923 ^{abcd}			
TAC		4 130			Precautionary TAC Article 12(1) of this Regulation applies Article 7(2) of this Regulation applies
a Exclusively for by-	catches. No directed fishe	ries are permitte	d under th	nis quota.	
	on waters of 2a, 4, 5b, 6 a	`			
6 and 7. However, specific ground. The	this percentage may be ex	ceeded in the fir other species in	st 24 hour 5b, 6 and	s following the beg 7 shall not exceed	coment, is authorised in 5b, ginning of the fishing on a the following amount, in tonnes an 5 %.
d Including ling. The	following quotas for Nor	way shall only b	e fished w	vith long-lines in 5t	o, 6 and 7:
Ling (LIN/*5B67-)			7 500		
Tusk (USK/*5Bo	67-)		2 923.		
e The tusk and ling q	uotas for Norway are inte	rchangeable up	to the follo	owing amount, in to	onnes: 2 000.]
Species:	Tusk <i>Brosme bro</i>	sme		Zone:	Norwegian waters of 4(USK/04-N.)

Status: Point in time view as at 01/10/2018.

Changes to legislation: There are currently no known outstanding effects for the Council Regulation (EU) 2018/120. (See end of Document for details)

		1		
Belgium		0		
Denmark		165		
Germany		1		
France		0		
The Netherlands		0		
United Kingdom		4		
Union		170		
TAC		Not relevant		Precautionary TAC Article 3 of Regulation (EC) No 847/96 shall not apply Article 4 of Regulation (EC) No 847/96 shall not apply
Species:	Boarfish Caproidae		Zone:	Union and international waters of 6, 7 and 8(BOR/678-)
Denmark	,	5 001		
Ireland	-	14 084		
United Kingdom		1 295		
Union		20 380		
TAC		20 380		Precautionary TAC
Species:	Herring ^a Clupea	harengus	Zone:	3a(HER/03A.)
Denmark		20 255 ^b		
Germany		324°		
Sweden		21 189 ^b		
Union		41 768 ^b		
Norway		6 459		
Faroe Islands		200 ^b		
a Catches of herring	taken in fisheries using ne	ts with mesh sizes equa	l to or larger than 32 r	nm.
b Special condition:	up to 50 % of this amount	may be fished in Union	waters of 4 (HER/*0-	4-C.).

May only be fished in the Skagerrak (HER/*03AN.).

c

Changes to legislation: There are currently no known outstanding effects for the Council Regulation (EU) 2018/120. (See end of Document for details)

TAC	48 427	Analyti Article	cal TAC 7(2) of
		this Reg	

- a Catches of herring taken in fisheries using nets with mesh sizes equal to or larger than 32 mm.
- b Special condition: up to 50 % of this amount may be fished in Union waters of 4 (HER/*04-C.).
- c May only be fished in the Skagerrak (HER/*03AN.).

Species:	Herring ^a Clupea harengus		Zone:	Union and Norwegian waters of 4 north of 53° 30' N(HER/4AB.)
Denmark		111 299		
Germany		65 302		
France		27 114		
The Netherlands		70 776		
Sweden		6 105		
United Kingdom		79 381		
Union		359 977		
Faroe Islands		400		
Norway		174 171 ^b		
TAC		600 588		Analytical TAC Article 7(2) of this Regulation applies

- a Catches of herring taken in fisheries using nets with mesh sizes equal to or larger than 32 mm.
- b Catches taken within this quota are to be deducted from Norway's share of the TAC. Within the limit of this quota, no more than the following amount may be taken in Union waters of 4a and 4b (HER/*4AB-C): 50 000.

Special condition:

within the limits of the abovementioned quotas, no more than the quantities given below may be taken in the following zone:

	Norwegian waters south of 62° N (HER/*04N-)°
Union 5	50 000

c Catches of herring taken in fisheries using nets with mesh sizes equal to or larger than 32 mm.

Species:	Herring ^a Clupea harengus	Zone:	Norwegian waters south of 62° N(HER/04-N.)
Sweden	1 239ª		

a By-catches of cod, haddock, pollack and whiting and saithe are to be counted against the quota for those species.

Status: Point in time view as at 01/10/2018.

Changes to legislation: There are currently no known outstanding effects for the Council Regulation (EU) 2018/120. (See end of Document for details)

Union	1 239	
TAC	600 588	Analytical TAC Article 3 of Regulation (EC) No 847/96 shall not apply Article 4 of Regulation (EC) No 847/96 shall not apply

a By-catches of cod, haddock, pollack and whiting and saithe are to be counted against the quota for those species.

Species:	Herring ^a Clupea harengus	Zone:	3a(HER/03A-BC)
Denmark	5 692		
Germany	51		
Sweden	916		
Union	6 659		
TAC	6 659		Analytical TAC Article 7(2) of this Regulation applies

a Exclusively for catches of herring taken as by-catch in fisheries using nets with mesh sizes smaller than 32 mm.

Species:	Herring ^a Clupea	harengus	Zone:	4, 7d and Union waters of 2a(HER/2A47DX)
Belgium		48		
Denmark		9 256		
Germany		48		
France		48		
The Netherlands		48		
Sweden		45		
United Kingdom		176		
Union		9 669		
TAC		9 669		Analytical TAC Article 7(2) of this Regulation applies

a Exclusively for catches of herring taken as by-catch in fisheries using nets with mesh sizes smaller than 32 mm.

Status: Point in time view as at 01/10/2018.

Species:	Herring ^a Clupea harengus	Zone:	4c, 7d ^b (HER/4CXB7D)
Belgium	10 139°		
Denmark	1 718°		
Germany	1 008°		
France	16 644°		
The Netherlands	30 002°		
United Kingdom	6 529°		
Union	66 040		
TAC	600 588		Analytical TAC Article 7(2) of this Regulation applies

- a Exclusively for catches of herring taken in fisheries using nets with mesh sizes equal to or larger than 32 mm.
- **b** Except Blackwater stock: reference is to the herring stock in the maritime region of the Thames estuary within a zone delimited by a rhumb line running due south from Landguard Point (51° 56′ N, 1° 19,1′ E) to latitude 51° 33′ N and hence due west to a point on the coast of the United Kingdom.
- c Special condition: up to 50 % of this quota may be taken in 4b (HER/*04B.).

Species:	Herring <i>Clupea ha</i>	erring <i>Clupea harengus</i>		Union and international waters of 5b, 6b and 6aNa(HER/5B6ANB)
Germany		466 ^b		
France		88 ^b		
Ireland	1	630 ^b		
The Netherlands		466 ^b		
United Kingdom		2 520 ^b		
Union		4 170 ^b		
TAC		4 170		Analytical TAC Article 3 of Regulation (EC) No 847/96 shall not apply Article 4 of Regulation (EC)

a Reference is to the herring stock in the part of ICES zone 6a which lies east of the meridian of longitude 7° W and north of the parallel of latitude 55° N, or west of the meridian of longitude 7° W and north of the parallel of latitude 56° N, excluding the Clyde.

b It shall be prohibited to target any herring in the part of the ICES zones subject to this TAC that lies between 56° N and 57° 30′ N, with the exception of a six nautical mile belt measured from the baseline of the United Kingdom's territorial

Status: Point in time view as at 01/10/2018.

Changes to legislation: There are currently no known outstanding effects for the Council Regulation (EU) 2018/120. (See end of Document for details)

I	N 047/06 1 11
	No 847/96 shall
	not apply

- Reference is to the herring stock in the part of ICES zone 6a which lies east of the meridian of longitude 7° W and north of the parallel of latitude 55° N, or west of the meridian of longitude 7° W and north of the parallel of latitude 56° N, excluding the Clyde.
- It shall be prohibited to target any herring in the part of the ICES zones subject to this TAC that lies between 56° N and 57° 30' N, with the exception of a six nautical mile belt measured from the baseline of the United Kingdom's territorial

Species:	Herring <i>Clupea</i>	harengus	Zone:	6aS ^a , 7b, 7c(HER/6AS7BC
Ireland		1 482		
The Netherlands	-	148		
Union	_	1 630		
TAC		1 630		Analytical TAC Article 3 of Regulation (EC) No 847/96 shall not apply Article 4 of Regulation (EC) No 847/96 shall not apply

Reference is to the herring stock in 6a south of 56° 00' N and west of 07° 00' W. a

Species:	Herring <i>Clupea l</i>	Clupea harengus		6 Clyde ^a (HER/06ACL.)
United Kingdom		To be established		
Union		To be established ^b		
TAC		To be established ^b		Precautionary TAC Article 6(2) of this Regulation applies.

- Clyde stock: reference is to the herring stock in the maritime area situated to the north-east of a line drawn between:
 - the Mull of Kintyre (55° 17,9′ N, 05° 47,8′ W);
 - a point at position (55° 04′ N, 05° 23′ W); and
 - Corsewall Point (55° 00,5' N, 05° 09,4' W).
- Fixed at the same quantity as the quota of the United Kingdom. b

Species:	Herring <i>Clupea harengus</i>	Zone:	7a ^a (HER/07A/
			MM)

- This zone is reduced by the area bounded:
 - to the north by latitude 52° 30′ N; to the south by latitude 52° 00′ N;

 - to the west by the coast of Ireland;
 - to the east by the coast of the United Kingdom.

Ireland	1 826	
United Kingdom	5 190	
Union	7 016	
TAC	7 016	Analytical TAC Article 7(2) of this Regulation applies

- This zone is reduced by the area bounded:
 - to the north by latitude 52° 30′ N;
 to the south by latitude 52° 00′ N;

 - to the west by the coast of Ireland;
 - to the east by the coast of the United Kingdom.

Species:	Herring <i>Clupea harengus</i>		Zone:	7e and 7f(HER/7EF.)	
France	465				
United Kingdom	465	i			
Union	930)			
TAC	930			Precautionary TAC	
Species:	Herring <i>Clupea harengus</i>		Zone:	7g ^a , 7h ^a , 7j ^a and 7k ^a (HER/7G- K.)	
Germany	113				
France	625	i			
Ireland	8 7:	51			
The Netherlands	625	í			
United Kingdom	13				
Union	10	127			
TAC	10	127		Analytical TAC [F5Article 7(2) of this Regulation applies]	

- This zone is increased by the area bounded:
 - to the north by latitude 52° 30′ N; to the south by latitude 52° 00′ N;

 - to the west by the coast of Ireland; to the east by the coast of the United Kingdom.

Status: Point in time view as at 01/10/2018.

Changes to legislation: There are currently no known outstanding effects for the Council Regulation (EU) 2018/120. (See end of Document for details)

Textual Amendments

F5 Deleted by Council Regulation (EU) 2018/915 of 25 June 2018 amending Regulation (EU) 2018/120 as regards certain fishing opportunities.

Species:	Anchovy Engraul	is encrasicolus	Zone:	8(ANE/08.)
Spain		29 700		
France		3 300		
Union		33 000		
TAC		33 000		Analytical TAC
Species:	Anchovy Engraul	is encrasicolus	Zone:	9 and 10; Union waters of CECAF 34.1.1(ANE/9/3411)
Spain		5 978		
Portugal		6 522		
Union		12 500		
TAC		12 500		Precautionary TAC
Species:	CodGadus morhu	ıa	Zone:	Skagerrak(COD/03A
Belgium		20		
Denmark		6 397		
Germany		160		
The Netherlands		40		
Sweden		1 119		
Union		7 736		
TAC		7 995		Analytical TAC Article 7(2) of this Regulation applies
Species: CodGadus morhua		Zone:	Kattegat(COD/03AS.	
Denmark		389ª		
Germany		8ª		
Sweden		233ª		
Union		630°		

Exclusively for by-catches. No directed fisheries are permitted under this quota.

Changes to legislation: There are currently no known outstanding effects for the Council Regulation (EU) 2018/120. (See end of Document for details)

TAC		30ª		Precautionary TAC
a Exclusively for by-	catches. No directed fisheries	s are permitted u	nder this quota.	
Species:	CodGadus morhud	ı	Zone:	4; Union waters of 2a; that part of 3a not covered by the Skagerrak and Kattegat(COD/2A3AX4)
Belgium	1	275		
Denmark	7	327		
Germany	4	645		
France	1	575		
The Netherlands	4	140		
Sweden	4	9		
United Kingdom	1	6 808		
Union	3	5 819		
Norway	7	337ª		
TAC	4	3 156		Analytical TAC Article 7(2) of this Regulation applies
Special condition:	novementioned quotas, no m			orway's share of the TAC. e taken in the following zone:

	Norwegian waters of 4 (COD/*04N-)
Union	31 132

Species:	Species: CodGadus morhua		Zone:	Norwegian waters south of 62° N(COD/04-N.)
Sweden		382ª		
Union		382		
TAC		Not relevant		Analytical TAC Article 3 of Regulation (EC) No 847/96 shall not apply

By-catches of haddock, pollack and whiting and saithe are to be counted against the quota for those species.

Status: Point in time view as at 01/10/2018.

				Article 4 of Regulation (EC) No 847/96 shall not apply
a By-catches of hadd	lock, pollack and whiting	and saithe are to be cour	nted against the quota	for those species.
Species:	Cod Gadus morh	ua	Zone:	6b; Union and international waters of 5b west of 12° 00' W and of 12 and 14(COD/5W6-14)
Belgium		0		
Germany		1		
France		12		
Ireland		16		
United Kingdom		45		
Union		74		
TAC		74		Precautionary TAC
Species: CodGadus morh		иа	Zone:	6a; Union and international waters of 5b east of 12° 00′ W(COD/5BE6A)
Belgium		0		
Germany	-	0		
France		0		
Ireland		0		
United Kingdom		0		
Union		0		
TAC		O ^a		Analytical TAC
				comprise more than 1,5 % of the ply for catches subject to the
Species: Cod Gadus morh		ua	Zone:	7a(COD/07A.)
Belgium	1	9ª		
France	_	25ª		
a Exclusively for by-	catches. No directed fisher	ries are permitted under	this quota.	

Ireland		459ª		
The Netherlands		2ª		
United Kingdom		200ª		
Union		695ª		
TAC		695ª		Analytical TAC Article 7(2) of this Regulation applies
a Exclusively for by-	catches. No directed fishe	eries are permitted unde	r this quota.	
Species:	Cod Gadus mork	nua	Zone:	7b, 7c, 7e-k, 8, 9 and 10; Union waters of CECAF 34.1.1(COD/7XAD3
Belgium		121		
France	_	1 984		
Ireland		757		
The Netherlands		0		
United Kingdom		214		
Union		3 076		
TAC		3 076		Analytical TAC Article 12(1) of this Regulation applies
Species:	CodGadus morh	nua	Zone:	7d(COD/07D.)
Belgium		74		
France		1 456		
The Netherlands	-	43		
United Kingdom		160		
Union		1 733		
TAC		1 733		Analytical TAC Article 7(2) of this Regulation applies
Species:	Megrims <i>Lepido</i>	rhombus spp.	Zone:	Union waters of 2a and 4(LEZ/2AC4- C)

Status: Point in time view as at 01/10/2018.

Changes to legislation: There are currently no known outstanding effects for the Council Regulation (EU) 2018/120. (See end of Document for details)

Belgium		8		
Denmark		7		
Germany		7		
France		41		
The Netherlands		33		
United Kingdom		2 430		
Union		2 526		
TAC		2 526		Analytical TAC Article 7(2) of this Regulation applies
Species:	Megrims <i>Lepidon</i>	rhombus spp.	Zone:	Union and international waters of 5b; 6; international waters of 12 and 14(LEZ/56-14)
Spain		617		
France		2 407		
Ireland		704		
United Kingdom		1 704		
Union		5 432		
TAC		5 432		Analytical TAC Article 7(2) of this Regulation applies
[F2Species:	Megrims <i>Lepidon</i>	rhombus spp.	Zone:	7(LEZ/07.)
Belgium		333ª		
Spain		3 693 ^b		
France		4 481 ^b		
Ireland		2 038ª		
United Kingdom		1 765ª		
Union		12 310		
TAC		12 310		Analytical TAC
a 5 % of this quota m	nay be used in 8a, 8b, 8d a	nd 8e (LEZ/*8ABDE) for	or by-catches in direc	ted fisheries for sole.

25 % of this quota may be fished in 8a, 8b, 8d and 8e (LEZ/*8ABDE).]

	Article 7(2) of
	this Regulation
	applies
	Article 12(1) of
	this Regulation
	applies

- a 5 % of this quota may be used in 8a, 8b, 8d and 8e (LEZ/*8ABDE) for by-catches in directed fisheries for sole.
- **b** 25 % of this quota may be fished in 8a, 8b, 8d and 8e (LEZ/*8ABDE).]

Species:	Megrims <i>Lepidorhombus</i> spp.	Zone:	8a, 8b, 8d and 8e(LEZ/8ABDE.)
Spain	674		
France	544		
Union	1 218		
TAC	1 218		Analytical TAC Article 7(2) of this Regulation applies

Species:	Megrims Lepidorhombus spp.	Zone:	8c, 9 and 10; Union waters of CECAF 34.1.1(LEZ/8C3411)
Spain	1 280		
France	64		
Portugal	43		
Union	1 387		
TAC	1 387		Analytical TAC Article 7(2) of this Regulation applies

Species:	Anglerfish <i>Lophiidae</i>		Zone:	Union waters of 2a and 4(ANF/2AC4- C)
Belgium	-	573ª		
Denmark		1 264ª		
Germany		618ª		
France		118ª		
The Netherlands		434ª		

a Special condition: of which up to 10 % may be fished in: 6; Union and international waters of 5b; international waters of 12 and 14 (ANF/*56-14).

Status: Point in time view as at 01/10/2018.

Sweden	15ª	
United Kingdom	13 203ª	
Union	16 225ª	
TAC	16 225	Precautionary TAC

a Special condition: of which up to 10 % may be fished in: 6; Union and international waters of 5b; international waters of 12 and 14 (ANF/*56-14).

Species:	Anglerfish <i>Lophiidae</i>		Zone:	Norwegian waters of 4(ANF/04-N.)
Belgium		51		
Denmark		1 305		
Germany		21		
The Netherlands		18		
United Kingdom		305		
Union		1 700		
TAC		Not relevant		Precautionary TAC Article 3 of Regulation (EC) No 847/96 shall not apply Article 4 of Regulation (EC) No 847/96 shall not apply

Species:	Anglerfish <i>Lophiidae</i>		Zone:	6; Union and international waters of 5b; international waters of 12 and 14(ANF/56-14)
Belgium		330		
Germany		377		
Spain		353		
France		4 059		
Ireland		918		
The Netherlands		318		
United Kingdom		2 825		

Union		9 180		
TAC		9 180		Precautionary TAC
Species:	Anglerfish <i>Loph</i>	niidae	Zone:	7(ANF/07.)
Belgium		3 097ª		
Germany		345ª		
Spain	-	1 231ª		
France		19 875ª		
Ireland	-	2 540ª		
The Netherlands	-	401ª		
United Kingdom	-	6 027ª		
Union	_	33 516 ^a		
TAC		33 516ª		Precautionary TAC Article 12(1) of this Regulation applies
a Special condition:	of which up to 10 % may	be fished in 8a, 8b, 8	8d and 8e (ANF/*8ABDI	Ε).
Species:	Anglerfish <i>Loph</i>	niidae	Zone:	8a, 8b, 8d and 8e(ANF/8ABDE.)
Spain		1 368		
France		7 612		
Union		8 980		
TAC		8 980		Precautionary TAC
Species:	Anglerfish <i>Lophiidae</i>		Zone:	8c, 9 and 10; Union waters of CECAF 34.1.1(ANF/8C3411
Spain	ı	3 296		
France		3		
Portugal		656		
Union		3 955		
TAC		3 955		Analytical TAC Article 7(2) of this Regulation

Status: Point in time view as at 01/10/2018.

Changes to legislation: There are currently no known outstanding effects for the Council Regulation (EU) 2018/120. (See end of Document for details)

[F4Species:	Haddock <i>Melanogrammus</i> aeglefinus	Zone:	3a(HAD/03A.)
Belgium	12		
Denmark	2 070		
Germany	132		
The Netherlands	2		
Sweden	245		
Union	2 461		
TAC	2 569		Analytical TAC]

Species:	Haddock <i>Melanog</i> aeglefinus	rammus	Zone:	4; Union waters of 2a(HAD/2AC4.)
Belgium	2	.41		
Denmark	1	657		
Germany	1	054		
France	1	837		
The Netherlands	1	81		
Sweden	1	67		
United Kingdom	2	27 324		
Union	3	2 461		
Norway	9	306		
TAC	4	1 767		Analytical TAC

Special condition:

within the limits of the abovementioned quotas, no more than the quantities given below may be taken in the following zones:

	Norwegian waters of 4 (HAD/*04N-)
Union	24 146

Species:	Haddock <i>Melanogrammus</i> aeglefinus	Zone:	Norwegian waters south of 62° N(HAD/04-N.)
Sweden	707ª		
Union	707		
TAC	Not relevan	nt	Analytical TAC Article 3 of Regulation (EC) No 847/96 shall not apply

a By-catches of cod, pollack, whiting and saithe are to be counted against the quota for those species.

				Article 4 of Regulation (EC) No 847/96 shall not apply
a By-catches of cod,	pollack, whiting and saith	ne are to be counted a	gainst the quota for thos	e species.
Species:	Haddock <i>Meland</i> aeglefinus	ogrammus	Zone:	Union and international waters of 6b, 12 and 14(HAD/6B1214)
Belgium		12		
Germany		40		
France		546		
Ireland		429		
United Kingdom	_	4 136		
Union		5 163		
TAC		5 163		Analytical TAC Article 7(2) of this Regulation applies
Species:	HaddockMelanogrammus aeglefinus		Zone:	Union and international waters of 5b and 6a(HAD/5BC6A.)
Belgium		5ª		
Germany		6ª		
France		257ª		
Ireland		762		
United Kingdom	-	3 624ª		
Union	-	4 654ª		
TAC	-	4 654ª		Analytical TAC
a Not more than 10 %	% of this quota may be fis	hed in 4; Union water	rs of 2a (HAD/*2AC4.).	
Species: HaddockMelanogrammus aeglefinus		Zone:	7b-k, 8,9 and 10; Union waters of CECAF 34.1.1(HAD/7X7A3	
Belgium	,	77		

Status: Point in time view as at 01/10/2018.

Changes to legislation: There are currently no known outstanding effects for the Council Regulation (EU) 2018/120. (See end of Document for details)

Belgium	442			Za(WHG/ZAC4.
Species:	Whiting Merlangi	us merlangus	Zone:	4; Union waters of 2a(WHG/2AC4.
TAC		1 050		Precautionary TAC
Union		1 031		
Sweden		99		
The Netherlands		3		
Denmark		929		
Species:	Whiting Merlangi	us merlangus	Zone:	3a(WHG/03A.)
TAC		3 207		Analytical TAC Article 7(2) of this Regulation applies
Union		3 207		
United Kingdom		1 536		
Ireland		1 388		
France		232		
Belgium		51		
Species:	Haddock <i>Melanog</i> aeglefinus	grammus	Zone:	7a(HAD/07A.)
		0 710		Article 7(2) of this Regulation applies Article 12(1) of this Regulation applies
TAC		6 910		Analytical TAC
Union		6 910		
United Kingdom		691		
France Ireland		4 606 1 536		

Special condition:

within the limits of the abovementioned quotas, no more than the quantities given below may be taken in the following zones:

11011	vegian waters of 4 (WHG/*04N-)
Union 13 99	

Changes to legislation: There are currently no known outstanding effects for the Council Regulation (EU) 2018/120. (See end of Document for details)

-		
Denmark	1 912	
Germany	497	
France	2 873	
The Netherlands	1 105	
Sweden	4	
United Kingdom	13 818	
Union	20 651	
Norway	1 406ª	
TAC	22 057	Analytical TAC Article 7(2) of this Regulation applies

a May be taken in Union waters. Catches taken within this quota are to be deducted from Norway's share of the TAC.

Special condition:

within the limits of the abovementioned quotas, no more than the quantities given below may be taken in the following zones:

	Norwegian waters of 4 (WHG/*04N-)
Union	13 991

Species:	Whiting Merlangius merlangus		Zone:	6; Union and international waters of 5b; international waters of 12 and 14(WHG/56-14)
Germany		1ª		
France		26ª		
Ireland		64ª		
United Kingdom		122ª		
Union		213ª		
TAC		213ª		Analytical TAC

a Exclusively for by-catches. No directed fisheries are permitted under this quota.

Species:	Whiting Merlangius merlangus		Zone:	7a(WHG/07A.)
Belgium		0		
France		3		
Ireland		46		
The Netherlands		0		
United Kingdom		31		

Status: Point in time view as at 01/10/2018.

Changes to legislation: There are currently no known outstanding effects for the Council Regulation (EU) 2018/120. (See end of Document for details)

Union			
TAC	TAC 80		Analytical TAC
Species:	Whiting Merlangius me	erlangus Zone:	7b, 7c, 7d, 7e, 7f, 7g, 7h, 7j and 7k(WHG/7X7A C)
Belgium	217		
France	13 32	8	
Ireland	6 176		
The Netherlands	108		
United Kingdom	2 384		
Union	22 21:	3	
TAC	22 21:	3	Analytical TAC Article 7(2) of this Regulation applies Article 12(1) of this Regulation applies
Species:	Whiting Merlangius me	erlangus Zone:	8(WHG/08.)
Spain	1 016		
France	1 524		
Union	2 540		
TAC	2 540		Precautionary TAC
Species:	Whiting and pollack <i>M</i> merlangus and Pollach pollachius		Norwegian waters south of 62° N(W/ P/04-N.)
Sweden	190ª		
Union	190		
TAC		elevant	Precautionary TAC
a By-catches of cod,	haddock and saithe are to be counted	ed against the quota for those spe	ecies.
[F4Species:	Hake <i>Merluccius merlu</i>	ccius Zone:	3a(HKE/03A.)
	ota may be effected to Union water		, , , ,

Within the following overall TAC for the northern stock of hake: 111 785.]

Changes to legislation: There are currently no known outstanding effects for the Council Regulation (EU) 2018/120. (See end of Document for details)

Denmark	2 890ª	
Sweden	246ª	
Union	3 136	
TAC	3 136 ^b	Analytical TAC Article 7(2) of this Regulation applies

a Transfers of this quota may be effected to Union waters of 2a and 4. However, such transfers shall be notified in advance to the Commission.

b Within the following overall TAC for the northern stock of hake: 111 785.]

Species:	HakeMerluccius merluccius		Zone:	Union waters of 2a and 4(HKE/2AC4- C)
Belgium		52ª		
Denmark		2 112ª		
Germany		242ª		
France		468ª		
The Netherlands		121ª		
United Kingdom		658ª		
Union		3 653ª		
TAC		3 653 ^b		Analytical TAC Article 7(2) of this Regulation applies

a Not more than 10 % of this quota may be used for by-catch in 3a (HKE/*03A.).

b Within the following overall TAC for the northern stock of hake: 111 785.

Status: Point in time view as at 01/10/2018.

Changes to legislation: There are currently no known outstanding effects for the Council Regulation (EU) 2018/120. (See end of Document for details)

Species: HakeMerluccius		decies: HakeMerluccius merluccius	ecies: HakeMerluccius merluccius	Zone:	6 and 7; Union and international waters of 5b; international waters of 12 and 14(HKE/571214)
Belgium		575ª			
Spain		18 434			
France	_	28 468ª			
Ireland		3 449			
The Netherlands		371ª			
United Kingdom		11 239ª			
Union		62 536			
TAC		62 536 ^b		Analytical TAC Article 7(2) of this Regulation applies Article 12(1) of this Regulation applies	

a Transfers of this quota may be effected to Union waters of 2a and 4. However, such transfers shall be notified in advance to the Commission.

Special condition:

within the limits of the abovementioned quotas, no more than the quantities given below may be taken in the following zones:

	8a, 8b, 8d and 8e (HKE/*8ABDE)
Belgium	74
Spain	2 974
France	2 974
Ireland	372
The Netherlands	37
United Kingdom	1 673
Union	8 104

b Within the following overall TAC for the northern stock of hake: 111 785.

Changes to legislation: There are currently no known outstanding effects for the Council Regulation (EU) 2018/120. (See end of Document for details)

Species:	HakeMerluccius merluccius		Zone:	8a, 8b, 8d and 8e(HKE/8ABDE.)
Belgium		19ª		
Spain		13 065		
France		29 338		
The Netherlands		38ª		
Union		42 460		
TAC		42 460 ^b		Analytical TAC Article 7(2) of this Regulation applies

- a Transfers of this quota may be effected to 4 and Union waters of 2a. However, such transfers shall be notified in advance to the Commission.
- **b** Within the following overall TAC for the northern stock of hake: 111 785.

Special condition:

within the limits of the abovementioned quotas, no more than the quantities given below may be taken in the following zones:

	6 and 7; Union and international waters of 5b; international waters of 12 and 14 (HKE/*57-14)
Belgium	4
Spain	3 784
France	6 812
The Netherlands	11
Union	10 611

Species:	HakeMerluccius merluccius	Zone:	8c, 9 and 10; Union waters of CECAF 34.1.1(HKE/8C3411)
Spain	5 924		
France	569		
Portugal	2 765		
Union	9 258		
TAC	9 258		Analytical TAC Article 7(2) of this Regulation applies
C:	Dha sahiting Misasan saisting	7	Normanian

Species:	Blue whiting Micromesistius pout as sou		Zone:	Norwegian waters of 2 and 4(WHB/24-N.)
Denmark		0		
United Kingdom		0		

Status: Point in time view as at 01/10/2018.

Union		0		
TAC		Not relevant		Analytical TAC
[F4Species:	Blue whiting Micromesistius pout assou		Zone:	Union and international waters of 1, 2, 3, 4, 5, 6, 7, 8a, 8b, 8d, 8e, 12 and 14(WHB/1X14)
Denmark	_	61 277ª		
Germany		23 825ª		
Spain		51 949 ^{ab}		
France		42 644ª		
Ireland		47 451ª		
The Netherlands		74 720ª		
Portugal		4 826 ^{ab}		
Sweden		15 158ª		
United Kingdom		79 513ª		
Union		401 363ac		
Norway		110 000		
Faroe Islands		10 000		
TAC		Not relevant		Analytical TAC Article 7(2) of this Regulation applies

a Special condition: within a total access quantity of 21 500 tonnes for the Union, Member States may fish up to the following percentage of their quotas in Faroese waters (WHB/*05-F.): 9,2 %.

c Special condition: from the EU quotas in Union and international waters of 1, 2, 3, 4, 5, 6, 7, 8a, 8b, 8d, 8e, 12 and 14 (WHB/*NZJM1) and in 8c, 9 and 10; Union waters of CECAF 34.1.1 (WHB/*NZJM2), the following quantity may be fished in the Norwegian Economic Zone or in the fishery zone around Jan Mayen: 227 975.]

Species:	Blue whiting Micromesistius pout as sou		Zone:	8c, 9 and 10; Union waters of CECAF 34.1.1(WHB/8C3411)
Spain		42 778		
Portugal	-	10 695		

a Special condition: from the EU quotas in Union and international waters of 1, 2, 3, 4, 5, 6, 7, 8a, 8b, 8d, 8e, 12 and 14 (WHB/*NZJM1) and in 8c, 9 and 10; Union waters of CECAF 34.1.1 (WHB/*NZJM2), the following quantity may be fished in the Norwegian Economic Zone or in the fishery zone around Jan Mayen: 227 975.

b Transfers of this quota may be effected to 8c, 9 and 10; Union waters of CECAF 34.1.1. However, such transfers shall be notified in advance to the Commission.

ANNEX IA
Document Generated: 2023-12-10

Status: Point in time view as at 01/10/2018.

Changes to legislation: There are currently no known outstanding effects for the Council Regulation (EU) 2018/120. (See end of Document for details)

Union	53 473ª	
TAC	Not relevant	Analytical TAC Article 7(2) of this Regulation applies

Special condition: from the EU quotas in Union and international waters of 1, 2, 3, 4, 5, 6, 7, 8a, 8b, 8d, 8e, 12 and 14 (WHB/*NZJM1) and in 8c, 9 and 10; Union waters of CECAF 34.1.1 (WHB/*NZJM2), the following quantity may be fished in the Norwegian Economic Zone or in the fishery zone around Jan Mayen: 227 975.

Species:	ies: Blue whiting Micromesistius pout assou		Zone:	Union waters of 2, 4a, 5, 6 north of 56° 30' N and 7 west of 12° W(WHB/24A567)
Norway		227 975 ^{ab}		
Faroe Islands		21 500 ^{cd}		
TAC		Not relevant		Analytical TAC Article 7(2) of this Regulation applies

- a To be counted against Norway's catch limits established under the Coastal States arrangement.
- b Special condition: the catch in 4a shall be no more than the following amount (WHB/*04A-C): 40 000. This catch limit in 4a amounts to the following percentage of Norway's access quota: 18 %.
- c To be counted against the catch limits of the Faroe Islands.
- d Special conditions: may also be fished in 6b (WHB/*06B-C). The catch in 4a shall be no more than the following amount (WHB/*04A-C): 5 375.

Species:	Species: Lemon sole and w flounder Microston Glyptocephalus cy		Zone:	Union waters of 2a and 4(L/ W/2AC4-C)
Belgium		346		
Denmark		953		
Germany		122		
France		261		
The Netherlands		794		
Sweden		11		
United Kingdom		3 904		
Union		6 391		
TAC		6 391		Precautionary TAC Article 7(2) of this Regulation applies

Status: Point in time view as at 01/10/2018.

Species:	Blue lingMolva dypterygia		Zone:	Union and international waters of 5b, 6, 7(BLI/5B67-)
Germany		110		
Estonia		17		
Spain		347		
France		7 908		
Ireland		30		
Lithuania		7		
Poland	-	3		
United Kingdom		2 011		
Others		30ª		
Union		10 463		
Norway		150 ^b		
Faroe Islands		150°		
TAC		10 763		Analytical TAC Article 7(2) of this Regulation applies Article 12(1) of this Regulation applies

a Exclusively for by-catches. No directed fisheries are permitted under this quota.

c By-catches of roundnose grenadier and black scabbardfish to be counted against this quota. To be fished in Union waters of 6a north of 56° 30′ N and 6b. This provision shall not apply for catches subject to the landing obligation.

Species:	Blue lingMolva dypterygia		Zone:	International waters of 12(BLI/12INT-)
Estonia		1ª		
Spain		273ª		
France		7ª		
Lithuania		2ª		
United Kingdom		2ª		
Others		1ª		
Union		286ª		

a Exclusively for by-catches. No directed fisheries are permitted under this quota.

b To be fished in Union waters of 2a, 4, 5b, 6 and 7 (BLI/*24X7C).

TAC		286ª		Precautionary TAC
a Exclusively for by-	catches. No directed fishe	ries are permitted un	der this quota.	
Species:	Blue ling <i>Molva dypterygia</i>		Zone:	Union and international waters of 2 and 4(BLI/24-)
Denmark		4		
Germany		4		
Ireland		4		
France		23		
United Kingdom		14		
Others		4ª		
Union		53		
TAC		53		Precautionary TAC
a Exclusively for by-	catches. No directed fishe	ries are permitted un	der this quota.	
[F4Species:	Blue ling Molva dypterygia		Zone:	Union and international waters of 3a(BLI/03A-)
Denmark		3		
Germany		2		
Sweden		3		
Union		8		
TAC		8		Precautionary TAC]
Species:	Ling <i>Molva molva</i>		Zone:	Union and international waters of 1 and 2(LIN/1/2.)
Denmark		8		
Germany		8		
France		8		
United Kingdom	-	8		
Others	-	4ª		
a Exclusively for by-	catches. No directed fishe	ries are permitted un	der this quota.	

Status: Point in time view as at 01/10/2018.

Union		36		
TAC		36		Precautionary TAC
a Exclusively for by-	catches. No directed fishe	eries are permitted u	under this quota.	
[F4Species:	Ling <i>Molva molva</i>		Zone:	Union waters of 3a(LIN/03A.)
Belgium		6		
Denmark		50		
Germany		6		
Sweden		19		
United Kingdom		6		
Union		87		
TAC		87		Precautionary TAC]
Species:	Ling <i>Molva molva</i>		Zone:	Union waters of 4(LIN/04-C.)
Belgium		25		,
Denmark		385		
Germany		238		
France		214		
The Netherlands		8		
Sweden		16		
United Kingdom		2 957		
Union		3 843		
TAC		3 843		Precautionary TAC
Species:	Ling <i>Molva molva</i>		Zone:	Union and international waters of 5(LIN/05EI.)
Belgium		9		
Denmark		6		
Germany		6		
France		6		
United Kingdom		6		

[F4Species:	Ling <i>Molva molva</i>	Zone:	Union and international waters of 6, 7,
TAC	33		Precautionary TAC
Union	33		

		waters of 6, 7, 8, 9, 10, 12 and 14(LIN/6X14.)
Belgium	48ª	
Denmark	8ª	
Germany	173ª	
Spain	3 498	
France	3 730ª	
Ireland	935	
Portugal	8	
United Kingdom	4 296ª	
Union	12 696	
Norway	7 500 ^{bcd}	
Faroe Islands	200 ^{ef}	
TAC	20 396	Precautionary TAC Article 12(1) of this Regulation applies

- a Special condition: not more than 15 % of this quota may be fished in Union waters of 4 (LIN/*04-C.).
- b Special condition: of which an incidental catch of other species of 25 % per ship, at any moment, is authorised in 5b, 6 and 7. However, this percentage may be exceeded in the first 24 hours following the beginning of the fishing on a specific ground. The total incidental catch of other species in 5b, 6 and 7 shall not exceed the following amount, in tonnes (OTH/*6X14.): 3 000. By-catch of cod under this provision in area 6a may not be more than 5 %.
- c Including tusk. The quotas for Norway shall only be fished with long-lines in 5b, 6 and 7, and they amount to:

Ling (LIN/*5B67-)	7 500
Tusk (USK/*5B67-)	2 923.

- **d** The ling and tusk quotas for Norway are interchangeable up to the following amount, in tonnes: 2 000.
- e Including tusk. To be fished in 6b and 6a north of 56° 30′ N (LIN/*6BAN.).
- f Special condition: of which an incidental catch of other species of 20 % per ship, at any moment, is authorised in 6a and 6b. However, this percentage may be exceeded in the first 24 hours following the beginning of the fishing on a specific ground. The total incidental catch of other species in 6a and 6b shall not exceed the following amount, in tonnes (OTH/*6AB.): 75.]

Status: Point in time view as at 01/10/2018.

Species:	LingMolva molva		Zone:	Norwegian waters of 4(LIN/04-N.)
Belgium	J	9		, ,
Denmark		1 187		
Germany		33		
France		13		
The Netherlands		2		
United Kingdom		106		
Union		1 350		
TAC		Not relevant		Precautionary TAC Article 3 of Regulation (EC) No 847/96 shall not apply Article 4 of Regulation (EC) No 847/96 shall not apply
[F4Species:	Norway lobster	Nephrops	Zone:	3a(NEP/03A.)
Denmark		8 626		
Germany		25		
Sweden		3 087		
Union		11 738		
TAC		11 738		Analytical TAC Article 7(2) of this Regulation applies]
Species:	Norway lobster norvegicus	Nephrops	Zone:	Union waters of 2a and 4(NEP/2AC4-C)
Belgium		1 282		
Denmark		1 282		
Germany		19		
France	-	38		
The Netherlands		660		
United Kingdom		21 237		

Union		24 518		
TAC		24 518		Analytical TAC
Species: Norway lobster. norvegicus		erNephrops	Zone:	Norwegian waters of 4(NEP/04-N.)
Denmark		758		
Germany	-	0		
United Kingdom		42		
Union		800		
TAC		Not relevant		Analytical TAC Article 3 of Regulation (EC) No 847/96 shall not apply Article 4 of Regulation (EC) No 847/96 shall not apply
Species:	Norway lobsterNephrops norvegicus		Zone:	6; Union and international waters of 5b(NEP/5BC6.)
Spain		25		
France	-	98		
Ireland		164		
United Kingdom		11 842		
Union	_	12 129		
TAC		12 129		Analytical TAC Article 7(2) of this Regulation applies

Status: Point in time view as at 01/10/2018.

Changes to legislation: There are currently no known outstanding effects for the Council Regulation (EU) 2018/120. (See end of Document for details)

Species:	Norway lobster <i>Nephrops</i> norvegicus		Zone:	7(NEP/07.)
Spain		1 745ª		
France		7 074ª		
Ireland		10 729ª		
United Kingdom		9 543ª		
Union	-	29 091ª		
TAC		29 091ª		Analytical TAC Article 12(1) of this Regulation applies

	Functional Unit 16 of ICES Subarea 7 (NEP/*07U16):
Spain	825
France	516
Ireland	992
United Kingdom	401
Union	2 734

Species:	Norway lobster <i>Nephrops</i> norvegicus	Zone:	8a, 8b, 8d and 8e(NEP/8ABDE.)
Spain	217		
France	3 397		
Union	3 614		
TAC	3 614		Analytical TAC

[F2Species:	Norway lobster <i>Nephro</i> norvegicus	ps Zone:	8c(NEP/08C.)
Spain	2ª		
France	0		
Union	2ª		
TAC	2ª		Precautionary TAC

a Exclusively for catches taken as part of a sentinel fishery to collect catch per unit effort (CPUE) data in functional unit 25 during five trips per month in August and September with vessels carrying observers on board.]

Species:	Norway lobsterNephrops norvegicus	Zone:	9 and 10; Union waters of CECAF 34.1.1(NEP/9/3411)
Spain	95ª		
Portugal	286ª		
Union	381 ^{ab}		
TAC	381 ^b		Precautionary TAC

a Of which no more than 6 % may be taken in Functional Units 26 and 27 of ICES division 9a (NEP/*9U267).

b Within the limits of the abovementioned TAC, no more than the following amount may be taken in Functional Unit 30 of ICES division 9a (NEP/*9U30): 100.

[F2Species:	Northern prawn <i>Pandalu</i> borealis	S Zone:	3a(PRA/03A.)
Denmark	2 162		
Sweden	1 165		
Union	3 327		
TAC	6 230		Precautionary TAC Articles 3 and 4 of Regulation (EC) No 847/96 shall not apply in respect of transfers from 2019 to 2018]

Species:	Northern prawnPandalus borealis		Zone:	Union waters of 2a and 4(PRA/2AC4- C)
Denmark		1 453		
The Netherlands		14		
Sweden		59		
United Kingdom		431		
Union		1 957		
TAC		1 957		Precautionary TAC

Species:	Northern prawn <i>Pandalus</i>	Zone:	Norwegian
	borealis		waters

a By-catches of cod, haddock, pollack, whiting and saithe are to be counted against the quotas for those species.

Status: Point in time view as at 01/10/2018.

Changes to legislation: There are currently no known outstanding effects for the Council Regulation (EU) 2018/120. (See end of Document for details)

		south of 62° N(PRA/04-N.)
Denmark	211	
Sweden	123ª	
Union	334	
TAC	Not relevant	Analytical TAC Article 3 of Regulation (EC) No 847/96 shall not apply Article 4 of Regulation (EC) No 847/96 shall not apply

a By-catches of cod, haddock, pollack, whiting and saithe are to be counted against the quotas for those species.

Species:	'Penaeus' shrim	ps <i>Penaeus</i> spp.	Zone:	French Guiana waters(PEN/ FGU.)
France		to be established ^a		
Union		to be established ^{ab}		
TAC		to be established ^{ab}		Precautionary TAC Article 6 of this Regulation applies

- **a** Fishing for shrimps *Penaeus subtilis* and *Penaeus brasiliensis* is prohibited in waters less than 30 metres deep.
- **b** Fixed at the same quantity as the quota of France.

Species:	PlaicePleuronectes platessa	Zone:	Skagerrak(PLE/03AN.)
Belgium	92		
Denmark	11 946		
Germany	61		
The Netherlands	2 297		
Sweden	640		
Union	15 036		
TAC	15 343		Analytical TAC Article 7(2) of this Regulation applies

Species:	Plaice <i>Pleuronectes platessa</i>	Zone:	Kattegat(PLE/03AS.)
----------	-------------------------------------	-------	---------------------

Changes to legislation: There are currently no known outstanding effects for the Council Regulation (EU) 2018/120. (See end of Document for details)

Denmark		1 320		
Germany		15		
Sweden		148		
Union		1 483		
TAC		1 483		Analytical TAC Article 7(2) of this Regulation applies
Species:	PlaicePleuronectes platessa		Zone:	4; Union waters of 2a; that part of 3a not covered by the Skagerrak and the Kattegat(PLE/2A3
Belgium		6 447		8 (
Denmark		20 952		
Germany		6 044		
France		1 209		
The Netherlands		40 290		
United Kingdom		29 816		
Union		104 758		
Norway		7 885		
TAC		112 643		Analytical TAC Article 7(2) of this Regulation applies

Special condition:

	Norwegian waters of 4 (PLE/*04N-)
Union	42 986

Species:	Plaice <i>Pleuronec</i>	tes platessa	Zone:	6; Union and international waters of 5b; international waters of 12 and 14(PLE/56-14)
France		9		
Ireland		261		

Status: Point in time view as at 01/10/2018.

United Kingdom	388		
Union	658		
TAC	658		Precautionary TAC
Species:	Plaice <i>Pleuronectes platessa</i>	Zone:	7a(PLE/07A.)
Belgium	46		
France	20		
Ireland	1 255		
The Netherlands	14		
United Kingdom	458		
Union	1 793		
TAC	1 793		Analytical TAC Article 7(2) of this Regulation applies
Species:	Plaice <i>Pleuronectes platessa</i>	Zone:	7b and 7c(PLE/7BC.)
France	11		
Ireland	63		
Union	74		
TAC	74		Precautionary TAC Article 12(1) of this Regulation applies
Species:	Plaice Pleuronectes platessa	Zone:	7d and 7e(PLE/7DE.)
Belgium	1 695		
France	5 651		
United Kingdom	3 014		
Union	10 360		
TAC	10 360		Analytical TAC Article 7(2) of this Regulation applies
Species:	Plaice <i>Pleuronectes platessa</i>	Zone:	7f and 7g(PLE/7FG.)

				international waters of 5b; international waters of 12 and 14(POL/56-14)
Species:	Pollack <i>Pollach</i>	ius pollachius	Zone:	6; Union and
TAC		395		Precautionary
Union	_	395		
Portugal	_	66		
France		263		
Spain		66		34.1.1(PLE/8/3411)
Species:	Plaice <i>Pleurone</i>	ectes platessa	Zone:	8, 9 and 10; Union waters of CECAF
TAC		128		Precautionary TAC Article 12(1) of this Regulation applies
Union	_	128		
United Kingdom	_	16		
The Netherlands		32		
Ireland	_	56		
France		16		
Belgium	1	8		(
Species:	Plaice <i>Pleurone</i>	ectes platessa	Zone:	7h, 7j and 7k(PLE/7HJK.)
TAC		511		Precautionary TAC Article 7(2) of this Regulation applies
Union	_	511		
United Kingdom	_	77		
Ireland	-	204		
France		148		
Belgium	_	82		

Status: Point in time view as at 01/10/2018.

Changes to legislation: There are currently no known outstanding effects for the Council Regulation (EU) 2018/120. (See end of Document for details)

Cnain		6		
Spain		190		
France				
Ireland		56		
United Kingdom		145		
Union		397		
TAC		397		Precautionary TAC
Species:	Pollack <i>Pollachi</i>	us pollachius	Zone:	7(POL/07.)
Belgium		378ª		
Spain		23ª		
France		8 712ª		
Ireland		929ª		
United Kingdom	-	2 121ª		
Union	-	12 163ª		
TAC		12 163		Precautionary TAC Article 12(1) of this Regulation applies
a Special condition:	of which up to 2 % may b	e fished in: 8a, 8b, 8d a	nd 8e (POL/*8ABDE).
Species:	Pollack <i>Pollachi</i>	us pollachius	Zone:	8a, 8b, 8d and 8e(POL/8ABDE.)
Spain	,	252		
France		1 230		
Union		1 482		
TAC		1 482		Precautionary TAC
Species:	Pollack <i>Pollachi</i>	us pollachius	Zone:	8c(POL/08C.)
Spain		208		
France		23		
Union		231		
TAC		231		Precautionary

TAC

Status: Point in time view as at 01/10/2018.

Species:	Pollack <i>Pollachius pollachius</i>	Zone:	9 and 10; Union waters of CECAF 34.1.1(POL/9/3411)
Spain	273ª		
Portugal	9 ^{ab}		
Union	282ª		
TAC	282 ^b		Precautionary TAC

a Special condition: of which up to 5 % may be fished in Union waters of 8c (POL/*08C.).

b In addition to this TAC, Portugal may fish quantities of pollack not exceeding 98 tonnes (POL/93411P).

Species:	Saithe <i>Pollachiu</i> .	zs virens Zone:		3a and 4; Union waters of 2a(POK/2C3A4)
Belgium		37		
Denmark	_	4 365		
Germany		11 024		
France		25 943		
The Netherlands		110		
Sweden		600		
United Kingdom		8 452		
Union		50 531		
Norway		55 262ª		
TAC		105 793		Analytical TAC Article 7(2) of this Regulation applies

a May only be taken in Union waters of 4 and in 3a (POK/*3A4-C). Catches taken within this quota are to be deducted from Norway's share of the TAC.

Species:	Saithe Pollachius virens		Zone:	6; Union and international waters of 5b, 12 and 14(POK/56-14)
Germany		534		
France	_	5 305		
Ireland		428		

a To be fished north of 56° 30′ N (POK/*5614N).

Status: Point in time view as at 01/10/2018.

France Ireland United Kingdor Union TAC Species:		434 3 176 3 176	Zone:	Precautionary TAC Article 12(1) of this Regulation applies Union waters
France Ireland United Kingdon Union	n	3 176		Precautionary
France Ireland United Kingdor	n			
France Ireland		121		
France		1 491		
		1 245		
Belgium		6		
Species:	Saithe Pollach	ius virens	Zone:	7, 8, 9 and 10; Union waters of CECAF 34.1.1(POK/7/34
	od, haddock, pollack and	whiting are to be counted a	gainst the quota for th	Article 3 of Regulation (EC) No 847/96 shall not apply Article 4 of Regulation (EC) No 847/96 shall not apply
ГАС		Not relevant		Analytical TAC
Sweden Union		880 ^a		
Species:	Saithe Pollach		Zone:	Norwegian waters south of 62° N(POK/04-N.)
To be fished no	rth of 56° 30′ N (POK/*50	614N).		
TAC		10 215		Analytical TAC Article 7(2) of this Regulation applies
		640ª		
Norway		9 575		
Union Norway	n	3 308		

Belgium	521	
Denmark	1 113	
Germany	284	
France	134	
The Netherlands	3 945	
Sweden	8	
United Kingdom	1 097	
Union	7 102	
TAC	7 102	Precautionary TAC Article 7(2) of this Regulation applies

Species:	Skates and raysRajiformes		Zone:	Union waters of 2a and 4(SRX/2AC4- C)
Belgium		278 ^{abcd}		
Denmark		11 ^{abc}		
Germany		14 ^{abc}		
France		44 ^{abcd}		
The Netherlands		237 ^{abcd}		
United Kingdom		1 070 ^{abcd}		
Union		1 654 ^{ac}		
TAC		1 654°		Precautionary TAC

- a Catches of blonde ray (Raja brachyura) in Union waters of 4 (RJH/04-C.), cuckoo ray (Leucoraja naevus) (RJN/2AC4-C), thornback ray (Raja clavata) (RJC/2AC4-C) and spotted ray (Raja montagui) (RJM/2AC4-C) shall be reported separately.
- b By-catch quota. Those species shall not comprise more than 25 % by live weight of the catch retained on board per fishing trip. This condition applies only to vessels over 15 metres' length overall. This provision shall not apply for catches subject to the landing obligation as set out in Article 15(1) of Regulation (EU) No 1380/2013.
- c Shall not apply to blonde ray (Raja brachyura) in Union waters of 2a and small-eyed ray (Raja microocellata) in Union waters of 2a and 4. When accidentally caught, those species shall not be harmed. Specimens shall be promptly released. Fishermen shall be encouraged to develop and use techniques and equipment to facilitate the rapid and safe release of the species.
- d Special condition: of which up to 10 % may be fished in Union waters of 7d (SRX/*07D2.), without prejudice to the prohibitions set out in Articles 13 and 45 of this Regulation for the areas specified therein. Catches of blonde ray (*Raja brachyura*) (RJH/*07D2.), cuckoo ray (*Leucoraja naevus*) (RJN/*07D2.), thornback ray (*Raja clavata*) (RJC/*07D2.) and spotted ray (*Raja montagui*) (RJM/*07D2.) shall be reported separately. This special condition shall not apply to small-eyed ray (*Raja microocellata*) and undulate ray (*Raja undulata*).

Status: Point in time view as at 01/10/2018.

Changes to legislation: There are currently no known outstanding effects for the Council Regulation (EU) 2018/120. (See end of Document for details)

Species:	Skates and rays <i>Rajif</i>	<i>Tormes</i> Zone:	Union waters of 3a(SRX/03A- C.)
Denmark	37ª		
Sweden	10ª		
Union	47ª		
TAC	47		Precautionary TAC

a Catches of cuckoo ray (Leucoraja naevus) (RJN/03A-C.), blonde ray (Raja brachyura) (RJH/03A-C.) and spotted ray (Raja montagui) (RJM/03A-C.) shall be reported separately.

Species:	Skates and raysRajiformes		Zone:	Union waters of 6a, 6b, 7a-c and 7e-k(SRX/67AKXD)
Belgium		876 ^{abcd}		
Estonia		5 ^{abcd}		
France		3 929 ^{abcd}		
Germany		12 ^{abcd}		
Ireland		1 266 ^{abcd}		
Lithuania		20 ^{abcd}		
The Netherlands		4 ^{abcd}		
Portugal		22 ^{abcd}		
Spain		1 058 ^{abcd}		
United Kingdom		2 507 ^{abcd}		
Union		9 699 ^{abed}		
TAC		9 699 ^{ed}		Precautionary TAC Article 12(1) of this Regulation applies

- a Catches of cuckoo ray (*Leucoraja naevus*) (RJN/67AKXD), thornback ray (*Raja clavata*) (RJC/67AKXD), blonde ray (*Raja brachyura*) (RJH/67AKXD), spotted ray (*Raja montagui*) (RJM/67AKXD), sandy ray (*Raja circularis*) (RJI/67AKXD) and shagreen ray (*Raja fullonica*) (RJF/67AKXD) shall be reported separately.
- b Special condition: of which up to 5 % may be fished in Union waters of 7d (SRX/*07D.), without prejudice to the prohibitions set out in Articles 13 and 45 of this Regulation for the areas specified therein. Catches of cuckoo ray (Leucoraja naevus) (RJN/*07D.), thornback ray (Raja clavata) (RJC/*07D.), blonde ray (Raja brachyura) (RJH/*07D.), spotted ray (Raja montagui) (RJM/*07D.), sandy ray (Raja circularis) (RJI/*07D.) and shagreen ray (Raja fullonica) (RJF/*07D.) shall be reported separately. This special condition shall not apply to small-eyed ray (Raja microocellata) and undulate ray (Raja undulata).

c Shall not apply to small-eyed ray (Raja microocellata), except in Union waters of 7f and 7g. When accidentally caught, this species shall not be harmed. Specimens shall be promptly released. Fishermen shall be encouraged to develop and use techniques and equipment to facilitate the rapid and safe release of the species. Within the limits of the abovementioned

ANNEX IA Document Generated: 2023-12-10

Status: Point in time view as at 01/10/2018.

Changes to legislation: There are currently no known outstanding effects for the Council Regulation (EU) 2018/120. (See end of Document for details)

quotas, no more than the quantities of small-eyed ray in Union waters of 7f and 7g [F4(RJE/7FG.)] provided below may be taken:

Species:	Small-eyed rayRaja microocellata		Zone:	Union waters of 7f and 7g(RJE/7FG.)
Belgium		14		
Estonia		0		
France		63		
Germany		0		
Ireland		20		
Lithuania		0		
The Netherlands		0		
Portugal		0		
Spain		17		
United Kingdom		40		
Union		154		
TAC		154		Precautionary TAC

Special condition:

of which up to 5 % may be fished in Union waters of 7d and reported under the following code: (RJE/*07D.). This special condition is without prejudice to the prohibitions set out in Articles 13 and 45 of this Regulation for the areas specified therein.

d Shall not apply to undulate ray (*Raja undulata*). This species shall not be targeted in the areas covered by this TAC. In cases where it is not subject to the landing obligation, by-catch of undulate ray in area 7e may only be landed whole or gutted. The catches shall remain under the quotas shown in the table below. The former provisions are without prejudice to the prohibitions set out in Articles 13 and 45 of this Regulation for the areas specified therein. By-catches of undulate ray shall be reported separately under the following code: (RJU/07E.). Within the limits of the abovementioned quotas, no more than the quantities of undulate ray given below may be taken:

Species:	: Undulate ray <i>Raja undu</i>		Zone:	Union waters of 7e(RJU/07E.)
Belgium		15		
Estonia	-	0		
France	-	65		
Germany		0		
Ireland	-	21		
Lithuania	-	0		
The Netherlands		0		
Portugal	-	0		
Spain		18		
United Kingdom		42		
Union	-	161		
TAC		161		Precautionary TAC

Special condition:

of which up to 5 % may be fished in Union waters of 7d and reported under the following code: (RJU/*07D.). This special condition is without prejudice to the prohibitions set out in Articles 13 and 45 of this Regulation for the areas specified therein.

Status: Point in time view as at 01/10/2018.

Changes to legislation: There are currently no known outstanding effects for the Council Regulation (EU) 2018/120. (See end of Document for details)

Species:	Skates and raysRajiformes		Zone:	Union waters of 7d(SRX/07D.)
Belgium		115 ^{abcd}		
France		963 ^{abcd}		
The Netherlands		6 ^{abcd}		
United Kingdom		192 ^{abcd}		
Union		1 276 ^{abcd}		
TAC		1 276 ^d		Precautionary TAC

- a Catches of cuckoo ray (*Leucoraja naevus*) (RJN/07D.), thornback ray (*Raja clavata*) (RJC/07D.), blonde ray (*Raja brachyura*) (RJH/07D.), spotted ray (*Raja montagui*) (RJM/07D.) and small-eyed ray (*Raja microocellata*) (RJE/07D.) shall be reported separately.
- b Special condition: of which up to 5 % may be fished in Union waters of 6a, 6b, 7a-c and 7e-k (SRX/*67AKD). Catches of cuckoo ray (*Leucoraja naevus*) (RJN/*67AKD), thornback ray (*Raja clavata*) (RJC/*67AKD), blonde ray (*Raja brachyura*) (RJH/*67AKD) and spotted ray (*Raja montagui*) (RJM/*67AKD) shall be reported separately. This special condition shall not apply to small-eyed ray (*Raja* microocellata) and to undulate ray (*Raja undulata*).
- c Special condition: of which up to 10 % may be fished in Union waters of 2a and 4 (SRX/*2AC4C). Catches of blonde ray (Raja brachyura) in Union waters of 4 (RJH/*04-C.), cuckoo ray (Leucoraja naevus) (RJN/*2AC4C), thornback ray (Raja clavata) (RJC/*2AC4C) and spotted ray (Raja montagui) (RJM/*2AC4C) shall be reported separately. This special condition shall not apply to small-eyed ray (Raja microocellata).
- d Shall not apply to undulate ray (*Raja undulata*). This species shall not be targeted in the areas covered by this TAC. In cases where it is not subject to the landing obligation, by-catch of undulate ray in the area covered by this TAC may only be landed whole or gutted. The catches shall remain under the quotas shown in the table below. The former provisions are without prejudice to the prohibitions set out in Articles 13 and 45 of this Regulation for the areas specified therein. By-catches of undulate ray shall be reported separately under the following code: (RJU/07D.). Within the limits of the abovementioned quotas, no more than the quantities of undulate ray given below may be taken:

Species:	Undulate ray <i>Raja undulata</i>		Zone:	Union waters of 7d(RJU/07D.)
Belgium		2		
France		14		
The Netherlands		0		
United Kingdom		3		
Union		19		
TAC	-	19		Precautionary TAC

Special condition:

of which up to 5 % may be fished in Union waters of 7e and reported under the following code: (RJU/*07E.). This special condition is without prejudice to the prohibitions set out in Articles 13 and 45 of this Regulation for the areas specified therein.

Species:	Skates and raysRajiformes		Zone:	Union waters of 8 and 9(SRX/89-C.)
Belgium	_	9 ^{ab}		
France		1 640 ^{ab}		
Portugal		1 330 ^{ab}		

Changes to legislation: There are currently no known outstanding effects for the Council Regulation (EU) 2018/120. (See end of Document for details)

Spain	1 338 ^{ab}	
United Kingdom	9 ^{ab}	
Union	4 326 ^{ab}	
TAC	4 326 ^b	Precautionary TAC

- a Catches of cuckoo ray (*Leucoraja naevus*) (RJN/89-C.), blonde ray (*Raja brachyura*) (RJH/89-C.) and thornback ray (*Raja clavata*) (RJC/89-C.) shall be reported separately.
- b Shall not apply to undulate ray (*Raja undulata*). This species shall not be targeted in the areas covered by this TAC. In cases where it is not subject to the landing obligation, by-catch of undulate ray in subareas 8 and 9 may only be landed whole or gutted. The catches shall remain under the quotas shown in the table below. The above provisions are without prejudice to the prohibitions set out in Articles 13 and 45 of this Regulation for the areas specified therein. By-catches of undulate ray shall be reported separately under the codes indicated in the tables below. Within the limits of the abovementioned quotas, no more than the quantities of undulate ray given below may be taken:

Species:	Undulate ray <i>Raja un</i>	dulata	Zone:	Union waters of 8(RJU/8-C.)
Belgium		0		
France		12		
Portugal		9		
Spain		9		
United Kingdom		0		
Union		30		
TAC		30		Precautionary TAC

Species:	Undulate ray <i>Raja undulata</i>		Zone:	Union waters of 9(RJU/9-C.)
Belgium	()		
France	1	18		
Portugal	1	15		
Spain	1	15		
United Kingdom	()		
Union		18		
TAC		18		Precautionary TAC

Species:	Greenland halibut <i>Reinhardtius</i> hippoglossoides		Zone:	Union waters of 2a and 4; Union and international waters of 5b and 6(GHL/2A-C46)
Denmark		16		
Germany		28		
Estonia		16		

a To be taken in Union waters of 2a and 6. In 6 this quantity may only be fished with long-lines (GHL/*2A6-C).

Status: Point in time view as at 01/10/2018.

Changes to legislation: There are currently no known outstanding effects for the Council Regulation (EU) 2018/120. (See end of Document for details)

Spain	16	
France	259	
Ireland	16	
Lithuania	16	
Poland	16	
United Kingdom	1 017	
Union	1 400	
Norway	1 100°	
TAC	2 500	Analytical TAC

a To be taken in Union waters of 2a and 6. In 6 this quantity may only be fished with long-lines (GHL/*2A6-C).

Species:	MackerelScomber scombrus		Zone:	3a and 4; Union waters of 2a, 3b, 3c and Subdivisions 22-32(MAC/2A34.)
Belgium	5	19 ^{ab}		
Denmark	1	7 836 ^{ab}		
Germany	5	41 ^{ab}		
France	1	635 ^{ab}		
The Netherlands	1	646 ^{ab}		
Sweden	4	991 ^{abc}		
United Kingdom	1	525 ^{ab}		
Union	2	8 693 ^{abc}		
Norway	1	69 248 ^d		
TAC	8	16 797		Analytical TAC Article 7(2) of this Regulation applies

	Norwegian waters of 2a (MAC/*02AN-)	Faroese waters (MAC/*FRO1)
Belgium	70	71
Denmark	2 405	2 456
Germany	73	74
France	221	225
The Netherlands	222	227

Changes to legislation: There are currently no known outstanding effects for the Council Regulation (EU) 2018/120. (See end of Document for details)

Sweden	673	687
United Kingdom	206	210
Union	3 870	3 950

- b May also be taken in Norwegian waters of 4a (MAC/*4AN.).
- Special condition: including the following amount, in tonnes, to be taken in Norwegian waters of 2a and 4a (MAC/ *2A4AN): 354.
 - When fishing under this special condition, by-catches of cod, haddock, pollack and whiting and saithe are to be counted against the quotas for those species.
- To be deducted from Norway's share of the TAC (access quota). This amount includes the following Norwegian share in the North Sea TAC: 49 073.
 This quota may be fished in 4a only (MAC/*04A.), except for the following amount, in tonnes, which may be fished in 3a
 - (MAC/*03A.): 3 000.

Special condition:

	(MAC/*03A.)	3a and 4bc	(MAC/*04B.)	4c (MAC/*04C.)	6, international waters of 2a, from 1 January to 15 February 2018 and from 1 September to 31 December 2018 (MAC/*2A6.)
		*3A4BC)			
Denmark	0	4 130	0	0	10 702
France	0	490	0	0	0
The Netherlands	0	490	0	0	0
Sweden	0	0	390	10	2 782
United Kingdom	0	490	0	0	0
Norway	3 000	0	0	0	0

Species:	MackerelScomber scombrus		Zone:	6, 7, 8a, 8b, 8d and 8e; Union and international waters of 5b; international waters of 2a, 12 and 14(MAC/2CX14-)
Germany		20 743		
Spain	-	22		
Estonia		172		
France	-	13 830		
Ireland		69 141		
Latvia		127		
Lithuania		127		

Status: Point in time view as at 01/10/2018.

Changes to legislation: There are currently no known outstanding effects for the Council Regulation (EU) 2018/120. (See end of Document for details)

The Netherlands	30 249	
Poland	1 460	
United Kingdom	190 143	
Union	326 014	
Norway	14 609 ^{ab}	
Faroe Islands	30 877°	
TAC	816 797	Analytical TAC Article 7(2) of this Regulation applies

- a May be fished in 2a, 6a north of 56° 30′ N, 4a, 7d, 7e, 7f and 7h (MAC/*AX7H).
- b The following additional amount of access quota, in tonnes, may be fished by Norway North of 56° 30′ N and counted against its catch limit (MAC/*N5630): 33 850.
- c This amount shall be deducted from the Faroe Islands' catch limit (access quota). It may be fished only in 6a north of 56° 30′ N (MAC/*6AN56). However, from 1 January to 15 February and from 1 October to 31 December this quota may also be fished in 2a, 4a north of 59° (EU zone) (MAC/*24N59).

Special condition:

within the limits of the abovementioned quotas, no more than the quantities given below may be taken in the following zones and periods:

	Union waters of 2a; Union and Norwegian waters of 4a. During the periods from 1 January to 15 February 2018 and from 1 September to 31 December 2018	Norwegian waters of 2a	Faroese waters
	(MAC/*4A-EN)	(MAC/*2AN-)	(MAC/*FRO2)
Germany	12 518	1 688	1 723
France	8 346	1 124	1 149
Ireland	41 729	5 628	5 744
The Netherlands	18 256	2 461	2 513
United Kingdom	114 759	15 480	15 798
Union	195 608	26 381	26 927

Species:	MackerelScomber scombrus	Zone:	8c, 9 and 10;
_			Union waters

Special condition: quantities subject to exchanges with other Member States may be taken in 8a, 8b and 8d (MAC/ *8ABD.). However, the quantities provided by Spain, Portugal or France for exchange purposes and to be taken in 8a, 8b and 8d shall not exceed 25 % of the quotas of the donor Member State.

Special condition:

	8b (MAC/*08B.)
Spain	2 582
France	17
Portugal	534

ANNEX IA
Document Generated: 2023-12-10

Status: Point in time view as at 01/10/2018.

Changes to legislation: There are currently no known outstanding effects for the Council Regulation (EU) 2018/120. (See end of Document for details)

		of CECAF 34.1.1(MAC/8C3411)
Spain	30 746ª	
France	204ª	
Portugal	6 355ª	
Union	37 305	
TAC	816 797	Analytical TAC Article 7(2) of this Regulation applies

Special condition: quantities subject to exchanges with other Member States may be taken in 8a, 8b and 8d (MAC/ *8ABD.). However, the quantities provided by Spain, Portugal or France for exchange purposes and to be taken in 8a, 8b and 8d shall not exceed 25 % of the quotas of the donor Member State.

Special condition:

	8b (MAC/*08B.)
Spain	2 582
France	17
Portugal	534

Species:	MackerelScomber scombrus		Zone:	Norwegian waters of 2a and 4a(MAC/2A4A- N)
Denmark		12 803		
Union		12 803		
TAC		Not relevant		Analytical TAC

[F4Species:	Common soleSo	Common sole <i>Solea solea</i>		3a; Union waters of Subdivisions 22-24(SOL/3ABC24)
Denmark		376		
Germany		22ª		
The Netherlands		36ª		
Sweden		14		
Union		448		
TAC		448		Analytical TAC

a Quota may be fished in Union waters of 3a, Subdivisions 22-24 only.]

Status: Point in time view as at 01/10/2018.

Species:	Common soleSolea solea	Zone:	Union waters of 2a and 4(SOL/24-C.)
Belgium	1 307		
Denmark	597		
Germany	1 046		
France	261		
The Netherlands	11 801		
United Kingdom	672		
Union	15 684		
Norway	10ª		
TAC	15 694		Analytical TAC Article 7(2) of this Regulation applies
a May be fished only	v in Union waters of 4 (SOL/*04-C.).		
Species:	Common soleSolea solea	Zone:	6; Union and international waters of 5b; international waters of 12 and 14(SOL/56-14)
Ireland	46		
United Kingdom	11		
Union	57		
TAC	57		Precautionary TAC
Species:	Common soleSolea solea	Zone:	7a(SOL/07A.)
Belgium	10ª		
France	0ª		
Ireland	17ª		
The Netherlands	3ª		
United Kingdom	10ª		
Union	40ª		
TAC	40ª		Analytical TAC
a Exclusively for by-	-catches. No directed fisheries are permitted ur	nder this quota.	

Species: Common soleSolea solea Zone: 7b and 7c(SOL/7BC.)	Cualminaly for by	antahas No directed fisher	is are armitted w	Ador this quate	Article 3 of Regulation (EC) No 847/96 shall not apply Article 4 of Regulation (EC) No 847/96 shall not apply
Telance 6	a Exclusively for by-	catches. No directed fisher	ries are permitted ui	nder this quota.	
Teland	Species:	Common soleSo	lea solea	Zone:	
Union	France		6		
TAC	Ireland		36		
Species: Common soleSolea solea Zone: 7d(SOL/07D.)	Union		42		
Belgium 917 France 1 833 United Kingdom 655 Union 3 405 TAC 3 405 Species: Common soleSolea solea Species: Common soleSolea solea France 453 United Kingdom 707 Union 1 202 TAC 1 202 Analytical TAC Article 7(2) of this Regulation applies Species: Common soleSolea solea Species: Zone: 7f and 7g(SOL/7FG.) Belgium 574 France 58	TAC		42		TAC Article 12(1) of this Regulation
France 1 833 United Kingdom 655 Union 3 405 TAC 3 405 Species: Common soleSolea solea Species: Common soleSolea solea France 453 United Kingdom 707 Union 1 202 TAC 1 202 Analytical TAC Article 7(2) of this Regulation applies Species: Common soleSolea solea Species: Common soleSolea solea France 574 France 58	Species:	Common soleSo	lea solea	Zone:	7d(SOL/07D.)
United Kingdom 655 Union 3 405 TAC 3 405 Species: Common soleSolea solea Species: Common soleSolea solea France 453 United Kingdom 707 Union 1 202 TAC 1 202 Analytical TAC Article 7(2) of this Regulation applies Species: Common soleSolea solea Zone: 7f and 7g(SOL/7FG.) Belgium 574 France 58	Belgium		917		
Union 3 405 Analytical TAC Species: Common soleSolea solea Zone: 7e(SOL/07E.) Belgium 42 France 453 United Kingdom 707 Union 1 202 TAC 1 202 Analytical TAC Article 7(2) of this Regulation applies Species: Common soleSolea solea Zone: 7f and 7g(SOL/7FG.) Belgium 574 France 58	France		1 833		
TAC 3 405 Analytical TAC Species: Common soleSolea solea Zone: 7e(SOL/07E.) Belgium 42 ————————————————————————————————————	United Kingdom		655		
Species: Common soleSolea solea Zone: 7e(SOL/07E.) Belgium 42 453 453 453 453 453 453 453 453 453 453 453 453 453 453 453 454	Union		3 405		
Belgium	TAC		3 405		Analytical TAC
Belgium	Species:	Common sole So	lea solea	Zone:	7e(\$OL/07F.)
France 453 United Kingdom 707 Union 1 202 TAC 1 202 Analytical TAC Article 7(2) of this Regulation applies Species: Common soleSolea solea Zone: 7f and 7g(SOL/7FG.) Belgium 574 France 58		Common soleso		Zone.	re(GOE/U/E.)
United Kingdom Union 1 202 TAC 1 202 Analytical TAC Article 7(2) of this Regulation applies Species: Common soleSolea solea Zone: 7f and 7g(SOL/7FG.) Belgium 574 France 58			453		
Union 1 202 TAC 1 202 Analytical TAC Article 7(2) of this Regulation applies Species: Common soleSolea solea Zone: 7f and 7g(SOL/7FG.) Belgium 574 France 58					
TAC 1 202 Analytical TAC Article 7(2) of this Regulation applies Species: Common soleSolea solea Zone: 7f and 7g(SOL/7FG.) Belgium 574 France 58			1 202		
7g(SOL/7FG.) Belgium 574 France 58	TAC		1 202		Article 7(2) of this Regulation
France 58	Species:	Common soleSo	lea solea	Zone:	
	Belgium		574		
Ireland 20	France		58		
Holding 29	Ireland		29		

Status: Point in time view as at 01/10/2018.

United Kingdom		259		
Union		920		
TAC		920		Analytical TAC
Species:	Common soleS	olea solea	Zone:	7h, 7j and 7k(SOL/7HJK.)
Belgium		32		
France	_	64		
Ireland		171		
The Netherlands		51		
United Kingdom		64		
Union		382		
TAC		382		Precautionary TAC Article 7(2) of this Regulation applies Article 12(1) of this Regulation applies
Species:	Common soleS	olea solea	Zone:	8a and 8b(SOL/8AB.)
Belgium	1	45		
Spain		8		
France		3 319		
The Netherlands		249		
Union		3 621		
TAC		3 621		Analytical TAC Article 7(2) of this Regulation applies
Species:	SoleSolea spp.		Zone:	8c, 8d, 8e, 9 and 10; Union waters of CECAF 34.1.1(SOO/8CDE
Spain	-	403		
Portugal		669		
-				

Changes to legislation: There are currently no known outstanding effects for the Council Regulation (EU) 2018/120. (See end of Document for details)

TAC	1 072		Precautionary TAC
Species:	Sprat and associated by- catches Sprattus	Zone:	3a(SPR/03A.)
Denmark	17 840ª		
Germany	37ª		
Sweden	6 750ª		
Union	24 627		
TAC	26 624		Precautionary TAC

up to 5 % of the quota may consist of by-catches of whiting and haddock (OTH/*03A.). By-catches of whiting and haddock counted against the quota pursuant to this provision and by-catches of species counted against the quota pursuant to Article 15(8) of Regulation (EU) No 1380/2013 shall, together, not exceed 9 % of the quota.

[F2Species:	Sprat and associatches Sprattus		Zone:	Union waters of 2a and 4(SPR/2AC4-C)
Belgium		1 911 ^{ab}		
Denmark		151 264 ^{ab}		
Germany		1 911 ^{ab}		
France		1 911 ^{ab}		
The Netherlands		1 911 ^{ab}		
Sweden		1 330 ^{abc}		
United Kingdom		6 307 ^{ab}		
Union		166 545ª		
Norway		10 000°		
Faroe Islands		1 000 ^{ad}		
TAC		177 545ª		Analytical TAC

- a The quota may only be fished from 1 July 2018 to 30 June 2019.
- b Up to 2 % of the quota may consist of by-catches of whiting (OTH/*2AC4C). By-catches of whiting counted against the quota pursuant to this provision and by-catches of species counted against the quota pursuant to Article 15(8) of Regulation (EU) No 1380/2013 shall, together, not exceed 9 % of the quota.
- c Including sandeel.
- d May contain up to 4 % of by-catch of herring.]

Species:	SpratSprattus sprattus		Zone:	7d and 7e(SPR/7DE.)
Belgium		16		

Article 4 of Regulation (EC) No 847/96 shall not apply Article 12(1) of this Regulation

applies

Document Generated: 2023-12-10

Status: Point in time view as at 01/10/2018.

Denmark		1 071		
Germany	Germany			
France		231		
The Netherlands		231		
United Kingdom		1 731		
Union		3 296		
TAC		3 296		Precautionary TAC
Species:	Picked dogfishSo	qualus acanthias	Zone:	Union and international waters of 1, 5, 6, 7, 8, 12 and 14(DGS/15X14)
Belgium		20ª		
Germany		4ª		
Spain		10ª		
France		83ª		
Ireland		53ª		
The Netherlands		0ª		
Portugal		0ª		
United Kingdom		100ª		
Union		270ª		
TAC		270ª		Precautionary TAC Article 3 of Regulation (EC) No 847/96 shall not apply

a Picked dogfish shall not be targeted in the areas covered by this TAC. When accidentally caught in fisheries where picked dogfish is not subject to the landing obligation, specimens shall not be harmed and shall be released immediately, as required by Articles 13 and 45 of this Regulation. By derogation from Article 13, a vessel engaged in the by-catch avoidance programme that has been positively assessed by the STECF may land not more than 2 tonnes per month of picked dogfish that is dead at the moment when the fishing gear is hauled on board. Member States participating in the by-catch avoidance programme shall ensure that the total annual landings of picked dogfish on the basis of this derogation do not exceed the above amounts. They shall communicate the list of participating vessels to the Commission before allowing any landings. Member States shall exchange information about avoidance areas.

Horse mackerel by-catches Trach			Zone:	Union waters of 4b, 4c and 7d(JAX/4BC7D)
Belgium	14ª			
Denmark	5 9	85ª		
Germany	529) ^{ab}		
Spain	111	a		
France	497	7ab		
Ireland	376	j ^a		
The Netherlands	3 6	04 ^{ab}		
Portugal	13ª			
Sweden	75ª			
United Kingdom	1 4	25 ^{ab}		
Union	12	629		
Norway	2.5	50°		
TAC	15	179		Precautionary TAC

- a Up to 5 % of the quota may consist of by-catches of boarfish, haddock, whiting and mackerel (OTH/*4BC7D). By-catches of boarfish, haddock, whiting and mackerel counted against the quota pursuant to this provision and by-catches of species counted against the quota pursuant to Article 15(8) of Regulation (EU) No 1380/2013 shall, together, not exceed 9 % of the quota.
- b Special condition: up to 5 % of this quota fished in division 7d may be accounted for as fished under the quota concerning the following zone: Union waters of 2a, 4a, 6, 7a-c, 7e-k, 8a, 8b, 8d and 8e; Union and international waters of 5b; international waters of 12 and 14 (JAX/*2A-14).
- c May be fished in Union waters of 4a but may not be fished in Union waters of 7d (JAX/*04-C.).]

Species:	Horse mackerel and associated by-catches <i>Trachurus</i> spp.		Zone:	Union waters of 2a, 4a; 6, 7a-c,7e-k, 8a, 8b, 8d and 8e; Union and international waters of 5b; international waters of 12 and 14(JAX/2A-14)
Denmark		9 861 ^{ac}		
Germany		7 694 ^{abc}		
Spain	10 494 ^{ce}			
France		3 960 ^{abce}		

Status: Point in time view as at 01/10/2018.

Changes to legislation: There are currently no known outstanding effects for the Council Regulation (EU) 2018/120. (See end of Document for details)

Ireland	2:	5 625 ^{ac}	
The Netherlands	30	0 871 ^{abc}	
Portugal	1	011 ^{ce}	
Sweden	6′	75 ^{ac}	
United Kingdom	9	279 ^{abc}	
Union	99	9 470	
Faroe Islands	1	600 ^d	
TAC	10	01 070	Analytical TAC

- a Special condition: up to 5 % of this quota fished in Union waters of 2a or 4a before 30 June 2018 may be accounted for as fished under the quota concerning the zone of Union waters of 4b, 4c and 7d (JAX/*4BC7D).
- b Special condition: up to 5 % of this quota may be fished in 7d (JAX/*07D.). Under this special condition, and in accordance with footnote (3), by-catches of boarfish and whiting shall be reported separately under the following code: (OTH/*07D.).
- c Up to 5 % of the quota may consist of by-catches of boarfish, haddock, whiting and mackerel (OTH/*2A-14). By-catches of boarfish, haddock, whiting and mackerel counted against the quota pursuant to this provision and by-catches of species counted against the quota pursuant to Article 15(8) of Regulation (EU) No 1380/2013 shall, together, not exceed 9 % of the quota.
- d Limited to 4a, 6a (north of 56° 30' N only), 7e, 7f, 7h.
- e Special condition: up to 50 % of this quota may be fished in 8c (JAX/*08C2). Under this special condition, and in accordance with footnote (3), by-catches of boarfish and whiting shall be reported separately under the following code: (OTH/*08C2).

Species:	Horse mackerel	Trachurus spp.	Zone:	8c(JAX/08C.)
Spain		14 335ª		
France		248		
Portugal		1 417ª		
Union	-	16 000		
TAC		16 000		Analytical TAC

a Special condition: up to 5 % of this quota may be fished in 9 (JAX/*09.).

Species:	Horse mackerel Trachurus spp.	Zone:	9(JAX/09.)
Spain	14 373ª		
Portugal	41 182ª		
Union	55 555		
TAC	55 555		Analytical TAC Article 7(2) of this Regulation applies

a Special condition: up to 5 % of this quota may be fished in 8c (JAX/*08C).

Species:	Horse mackerel Trachurus spp.	Zone:	10; Union waters of CECAF ^a (JAX/ X34PRT)
Portugal	To be established		
Union	To be established ^b		
TAC	To be established ^b		Precautionary TAC Article 6 of this Regulation applies

- a Waters adjacent to the Azores.
- **b** Fixed at the same quantity as the quota of Portugal.

Species:	Horse mackerel <i>Trachurus</i> spp.		Zone:	Union waters of CECAF ^a (JAX/341PRT)
Portugal		To be established		
Union		To be established ^b		
TAC		To be established ^b		Precautionary TAC Article 6 of this Regulation applies

- a Waters adjacent to Madeira.
- **b** Fixed at the same quantity as the quota of Portugal.

Species:	Horse mackerel Trachurus spp.		Zone:	Union waters of CECAF ^a (JAX/341SPN)
Spain		To be established		
Union		To be established ^b		
TAC		To be established ^b		Precautionary TAC Article 6 of this Regulation applies

- **a** Waters adjacent to the Canary Islands.
- **b** Fixed at the same quantity as the quota of Spain.

Status: Point in time view as at 01/10/2018.

[F2Species:	Norway pout and associated by- catches Trisopterus esmarkii		Zone:	3a; Union waters of 2a and 4(NOP/2A3A4.)
Denmark		85 186ª		
Germany		16 ^{ab}		
The Netherlands		63 ^{ab}		
Union	_	85 265 ^{ac}		
Norway	_	15 000 ^d		
Faroe Islands	-	6 000°		
TAC		not relevant		Analytical TAC Article 3 of Regulation (EC) No 847/96 shall not apply Article 4 of Regulation (EC) No 847/96 shall not apply

- a Up to 5 % of the quota may consist of by-catches of haddock and whiting (OT2/*2A3A4). By-catches of haddock and whiting counted against the quota pursuant to this provision and by-catches of species counted against the quota pursuant to Article 15(8) of Regulation (EU) No 1380/2013 shall, together, not exceed 9 % of the quota.
- **b** Quota may be fished in Union waters of ICES zones 2a, 3a and 4 only.
- c Union quota may only be fished from 1 November 2017 to 31 October 2018.
- d A sorting grid shall be used.
- ${f e}$ A sorting grid shall be used. Includes a maximum of 15 % of unavoidable by-catches (NOP/*2A3A4), to be counted against this quota.]

Species:	Norway pout and associ catches Trisopterus esma		Norwegian waters of 4(NOP/04-N.)
Denmark	0		
United Kingdom	0		
Union	0		
TAC	Not rele	evant	Analytical TAC Article 3 of Regulation (EC) No 847/96 shall not apply Article 4 of Regulation (EC) No 847/96 shall not apply

Species:	Industrial fish		Zone:	Norwegian waters of 4(I/F/04-N.)
Sweden		800 ^{ab}		
Union		800		
TAC	_	Not relevant		Precautionary TAC
a By-catches of cod,	, haddock, pollack, whiting	g and saithe to be counted	ed against the quotas f	for those species.
b Special condition:	of which no more than the	e following amount of h	orse mackerel (JAX/*	604-N.): 400
Species:	Other species		Zone:	Union waters of 5b, 6 and 7(OTH/5B67-C)
Union		Not relevant		
Norway		250ª		
TAC	_	Not relevant		Precautionary TAC
a Taken with long-li	nes only.			
Species:	Other species		Zone:	Norwegian waters of 4(OTH/04-N.)
Belgium	J	55		
Denmark		4 999		
Germany		564		
France	_	232		
The Netherlands		400		
Sweden	_	Not relevant ^a		
United Kingdom	_	3 750		
Union	_	10 000 ^b		
TAC		Not relevant		Precautionary TAC
a Quota allocated by	Norway to Sweden of 'o	ther species' at a tradition	onal level.	
b Including fisheries	not specifically mentione	d. Exceptions may be in	ntroduced after consul	tations, as appropriate.
Species:	Other species		Zone:	Union waters of 2a, 4 and

- a Limited to 2a and 4 (OTH/*2A4-C).
- $\boldsymbol{b} \qquad \text{Including fisheries not specifically mentioned. Exceptions may be introduced after consultations, as appropriate.} \\$
- c To be fished in 4 and 6a north of 56° 30′ N (OTH/*46AN).

Status: Point in time view as at 01/10/2018.

Changes to legislation: There are currently no known outstanding effects for the Council Regulation (EU) 2018/120. (See end of Document for details)

		6a north of 56° 30' N(OTH/2A46AN)
Union	Not relevant	
Norway	5 750 ^{ab}	
Faroe Islands	150°	
TAC	Not relevant	Precautionary TAC
a Limited to 2a and 4 (OTH/*2A	14-C).	

- Including fisheries not specifically mentioned. Exceptions may be introduced after consultations, as appropriate.
- To be fished in 4 and 6a north of 56° 30' N (OTH/*46AN). c

ANNEX IB U.K.

NORTH EAST ATLANTIC AND GREENLAND, ICES SUBAREAS 1, 2, 5, 12 AND 14 AND GREENLAND WATERS OF NAFO 1

Sp	Species: Herring Clupea harengus		Zone:	Union, Faroese,
a	When reporting catches to the Commission the quantities fished in each of the following areas shall also be reported: NEAFC Regulatory Area and Union waters.			
b	May be fished in Union waters north of 62° N.			
с	To be counted against the catch limits of the Faroe Islands.			
d	To be counted against the catch limits of Norway.			

Special condition:

Norwegian waters north of 62° N and the fishery zone around Jan Mayen (HER/*2AJMN)
25 487
2, 5b north of 62° N (Faroese waters) (HER/*25B-F)
1
1 371
240
5
59
355
490
69
5
21
508
876

Changes to legislation: There are currently no known outstanding effects for the Council Regulation (EU) 2018/120. (See end of Document for details)

		Norwegian and international waters of 1 and 2(HER/1/2-)
Belgium	10 ^a	
Denmark	9 704ª	
Germany	1 699ª	
Spain	32ª	
France	419ª	
Ireland	2 512ª	
The Netherlands	3 472ª	
Poland	491ª	
Portugal	32ª	
Finland	150ª	
Sweden	3 595ª	

- a When reporting catches to the Commission the quantities fished in each of the following areas shall also be reported: NEAFC Regulatory Area and Union waters.
- **b** May be fished in Union waters north of 62° N.
- c To be counted against the catch limits of the Faroe Islands.
- **d** To be counted against the catch limits of Norway.

Special condition:

	Norwegian waters north of 62° N and the fishery zone around Jan Mayen (HER/*2AJMN)
	25 487
	2, 5b north of 62° N (Faroese waters) (HER/*25B-F)
Belgium	1
Denmark	1 371
Germany	240
Spain	5
France	59
Ireland	355
The Netherlands	490
Poland	69
Portugal	5
Finland	21
Sweden	508
United Kingdom	876

Status: Point in time view as at 01/10/2018.

Changes to legislation: There are currently no known outstanding effects for the Council Regulation (EU) 2018/120. (See end of Document for details)

United Kingdom	6 203ª	
Union	28 319ª	
Faroe Islands	4 000 ^{bc}	
Norway	25 487 ^{bd}	
TAC	435 000	Analytical TAC

- a When reporting catches to the Commission the quantities fished in each of the following areas shall also be reported: NEAFC Regulatory Area and Union waters.
- **b** May be fished in Union waters north of 62° N.
- c To be counted against the catch limits of the Faroe Islands.
- **d** To be counted against the catch limits of Norway.

Special condition:

	Norwegian waters north of 62° N and the fishery zone around Jan Mayen (HER/*2AJMN)
	25 487
	2, 5b north of 62° N (Faroese waters) (HER/*25B-F)
Belgium	1
Denmark	1 371
Germany	240
Spain	5
France	59
Ireland	355
The Netherlands	490
Poland	69
Portugal	5
Finland	21
Sweden	508
United Kingdom	876

Species:	Cod Gadus morhua		Zone:	Norwegian waters of 1 and 2(COD/1N2AB.)
Germany		2 780		
Greece		345		
Spain	_	3 101		
Ireland		345		
France		2 552		
Portugal	_	3 101		
United Kingdom		10 784		

Union		23 008		
TAC		Not relevant		Analytical TAC Article 3 of Regulation (EC) No 847/96 shall not apply Article 4 of Regulation (EC) No 847/96 shall not apply Greenland waters of NAFO 1F and Greenland waters of 5, 12 and 14(COD/ N1GL14)
Species:	Cod <i>Gadus morh</i>	Gadus morhua		
Germany		1 718ª		
United Kingdom		382ª		
Union		2 100ª		
TAC		Not relevant		Analytical TAC Article 3 of Regulation (EC) No 847/96 shall not apply Article 4 of Regulation (EC) No 847/96 shall not apply

- Except for by-catches, the following conditions shall apply to those quotas:

 1. they may not be fished between 1 April and 31 May 2018;

 2. Union vessels may choose to fish in either or both of the following areas:

Reporting code	Geographical limits
COD/GRL1	The part of the Greenlandic fishing zone that lies within NAFO sub-area 1F West of 44° 00′ W and South of 60° 45′ N, that portion of NAFO subarea 1 lying south of the parallel of 60° 45′ north latitude (Cape Desolation) and the part of the Greenlandic fishing zone within ICES division 14b that lies East of 44° 00′ W and South of 62° 30′ N.
COD/GRL2	The part of the Greenlandic fishing area that lies within ICES division 14b North of 62° 30′ N.

Status: Point in time view as at 01/10/2018.

[F4Species:	CodGadus mork	nua	Zone:	1 and 2b(COD/1/2B.)
Germany		5 409°		
Spain		12 047°		
France		2 461°		
Poland		2 359°		
Portugal		2 472°		
United Kingdom		3 552°		
Other Member St	ates	390 ^{ac}		
Union		28 690 ^b		
TAC		Not relevant		Analytical TAC Article 3 of Regulation (EC) No 847/96 shall not apply Article 4 of Regulation (EC) No 847/96 shall not apply

- a Except Germany, Spain, France, Poland, Portugal and the United Kingdom.
- b The allocation of the share of the cod stock available to the Union in the zone Spitzbergen and Bear Island and the associated by-catches of haddock are entirely without prejudice to the rights and obligations deriving from the 1920 Treaty of Paris.
- c By-catches of haddock may represent up to 14 % per haul. The by-catch quantities of haddock are in addition to the quota for cod.]

Species:	Cod and haddock Gadus morhua and Melanogrammus aeglefinus		Zone: Faroese wate of 5b(C/ H/05B-F.)	
Germany	1	9		
France	1	14		
United Kingdom	8	17		
Union	9	50		
TAC	N	lot relevant		Analytical TAC Article 3 of Regulation (EC) No 847/96 shall not apply Article 4 of Regulation (EC) No 847/96 shall not apply

Status: Point in time view as at 01/10/2018.

Species:	Grenadiers <i>Macroi</i>	sMacrourus spp. Zo		Greenland waters of 5 and 14(GRV/514GRN)
Union	80	O^a		
TAC	N	ot relevant ^b		Analytical TAC Article 3 of Regulation (EC) No 847/96 shall not apply Article 4 of Regulation (EC) No 847/96 shall not apply

- a Special condition: roundnose grenadier (*Coryphaenoides rupestris*) (RNG/514GRN) and roughhead grenadier (*Macrourus berglax*) (RHG/514GRN) shall not be targeted. They shall only be taken as by-catch and shall be reported separately.
- b The amount below, in tonnes, is allocated to Norway and can be fished in either this TAC zone or Greenland waters of NAFO 1 (GRV/514N1G). Special condition for that amount: roundnose grenadier (*Coryphaenoides rupestris*) (RNG/514N1G) and roughhead grenadier (*Macrourus berglax*) (RHG/514N1G) shall not be targeted. They shall only be taken as by-catch and shall be reported separately.
 20.

Species:	Grenadiers <i>Macrourus</i> spp.		Zone:	Greenland waters of NAFO 1(GRV/ N1GRN.)
Union		20ª		
TAC		Not relevant ^b		Analytical TAC Article 3 of Regulation (EC) No 847/96 shall not apply Article 4 of Regulation (EC) No 847/96 shall not apply

- a Special condition: roundnose grenadier (*Coryphaenoides rupestris*) (RNG/N1GRN.) and roughhead grenadier (*Macrourus berglax*) (RHG/N1GRN.) shall not be targeted. They shall only be taken as by-catch and shall be reported separately.
- b The amount below, in tonnes, is allocated to Norway and can be fished in either this TAC zone or Greenland waters of 5 and 14 (GRV/514N1G). Special condition for that amount: roundnose grenadier (*Coryphaenoides rupestris*) (RNG/514N1G) and roughhead grenadier (*Macrourus berglax*) (RHG/514N1G) shall not be targeted. They shall only be taken as by-catch and shall be reported separately.
 80

Species:	Capelin Mallotus villosus		Zone:	2b(CAP/02B.)
Union		0		
TAC		0		Analytical TAC

Status: Point in time view as at 01/10/2018.

Changes to legislation: There are currently no known outstanding effects for the Council Regulation (EU) 2018/120. (See end of Document for details)

Species: Capelin Mallotus		elin <i>Mallotus villosus</i>		Greenland waters of 5 and 14(CAP/514GRN)
Denmark		0		
Germany		0		
Sweden		0		
United Kingdom		0		
All Member State	S	0ª		
Union		О _р		
Norway		16 016 ^b		
TAC		Not relevant		Analytical TAC Article 3 of Regulation (EC) No 847/96 shall not apply Article 4 of Regulation (EC) No 847/96 shall not apply

a Denmark, Germany, Sweden and the United Kingdom may access the 'All Member States' quota only once they have exhausted their own quota. However, Member States with more than 10 % of the Union quota shall not access the 'All Member States' quota at all.

b For a fishing period from 20 June 2017 to 30 April 2018.

Species:	HaddockMeland aeglefinus	ogrammus	Zone:	Norwegian waters of 1 and 2(HAD/1N2AB.)
Germany		257		
France	-	154		
United Kingdom	_	789		
Union	-	1 200		
TAC		Not relevant		Analytical TAC Article 3 of Regulation (EC) No 847/96 shall not apply Article 4 of Regulation (EC) No 847/96 shall not apply

Status: Point in time view as at 01/10/2018.

Changes to legislation: There are currently no known outstanding effects for the Council Regulation (EU) 2018/120. (See end of Document for details)

Species:	Blue whiting Micromesistius pout as sou		Zone:	Faroese waters(WHB/2A4AX)	
Denmark		1 100			
Germany		75			
France		120			
The Netherlands		105			
United Kingdom		1 100			
Union		2 500°			
TAC		Not relevant		Analytical TAC Article 3 of Regulation (EC) No 847/96 shall not apply Article 4 of Regulation (EC) No 847/96 shall not apply	

a Catches of blue whiting may include unavoidable by-catches of greater silver smelt.

Species:	Ling and blue ling <i>Molva molva</i> and <i>Molva dypterygia</i>		Zone:	Faroese waters of 5b(B/L/05B- F.)
Germany	586			
France	1	300		
United Kingdom	1	.14		
Union	2	2 000°		
TAC	1	Not relevant		Analytical TAC Article 3 of Regulation (EC) No 847/96 shall not apply Article 4 of Regulation (EC) No 847/96 shall not apply

a By-catches of roundnose grenadier and black scabbardfish may be counted against this quota, up to the following limit (OTH/*05B-F): 665.

Species:	Northern prawnPandalus borealis		Zone:	Greenland waters of 5 and 14(PRA/514GRN)
Denmark		525		
France		525		

Status: Point in time view as at 01/10/2018.

		7		
Union	_	1 050		
Norway		1 500		
Faroe Islands		1 200		
TAC		Not relevant		Analytical TAC Article 3 of Regulation (EC) No 847/96 shall not apply Article 4 of Regulation (EC) No 847/96 shall not apply
Species:	Northern prawn <i>Pandalus</i> borealis		Zone:	Greenland waters of NAFO 1(PRA/ N1GRN.)
Denmark		1 300		
France		1 300		
Union		2 600		
TAC		Not relevant		Analytical TAC Article 3 of Regulation (EC) No 847/96 shall not apply Article 4 of Regulation (EC) No 847/96 shall not apply
Species:	Saithe Pollachius	s virens	Zone:	Norwegian waters of 1 and 2(POK/1N2AB.)
Germany		2 040		
France		328		
United Kingdom		182		
Union		2 550		
TAC		Not relevant		Analytical TAC Article 3 of Regulation (EC) No 847/96 shall not apply Article 4 of Regulation (EC)

				No 847/96 shall not apply
Species:	Saithe Pollachius	s virens	Zone:	International waters of 1 and 2(POK/1/2INT)
Union		0		
TAC		Not relevant		Analytical TAC
Species:	Saithe Pollachius virens		Zone:	Faroese waters of 5b(POK/05B- F.)
Belgium		56		
Germany		347		
France		1 691		
The Netherlands		56		
United Kingdom		650		
Union		2 800		
TAC		Not relevant		Analytical TAC Article 3 of Regulation (EC) No 847/96 shall not apply Article 4 of Regulation (EC) No 847/96 shall not apply
Species:	Greenland halib hippoglossoides	ut <i>Reinhardtius</i>	Zone:	Norwegian waters of 1 and 2(GHL/1N2AB.)
Germany		25ª		
United Kingdom		25ª		
Union		50ª		
TAC	catches. No directed fishe	Not relevant		Analytical TAC Article 3 of Regulation (EC) No 847/96 shall not apply Article 4 of Regulation (EC)

Status: Point in time view as at 01/10/2018.

				No 847/96 shall not apply
a Exclusively for by	-catches. No directed fisher	ries are permitted under	his quota.	
Species:	Greenland halibut Reinhardtius hippoglossoides		Zone:	International waters of 1 and 2(GHL/1/2INT)
Union		900ª		
TAC		Not relevant		Precautionary TAC
a Exclusively for by	-catches. No directed fisher	ries are permitted under	his quota.	
Species:	Greenland halibutRei hippoglossoides		Zone:	Greenland waters of NAFO 1(GHL/ N1GRN.)
Germany		1 925ª		
Union		1 925ª		
Norway		575ª		
TAC		Not relevant		Analytical TAC Article 3 of Regulation (EC) No 847/96 shall not apply Article 4 of Regulation (EC) No 847/96 shall not apply
a To be fished south	of 68° N.			
Species:	Greenland halibut <i>Reinhardtius</i> hippoglossoides		Zone:	Greenland waters of 5,12 and 14(GHL/5-14GL)
Germany		4 289		
United Kingdom		226		
Union		4 515ª		
Norway		575		
Faroe Islands		110		
TAC		Not relevant		Analytical TAC

Changes to legislation: There are currently no known outstanding effects for the Council Regulation (EU) 2018/120. (See end of Document for details)

	Article 3 of Regulation (EC) No 847/96 shall not apply Article 4 of Regulation (EC) No 847/96 shall not apply
--	--

a To be fished by no more than six vessels at the same time.

Species:	Redfish (shallow pelagic). Sebastes spp) .	Zone:	Union and international waters of 5; international waters of 12 and 14(RED/51214S)
Estonia	0			
Germany	0			
Spain	0			
France	0			
Ireland	0			
Latvia	0			
The Netherlands	0			
Poland	0			
Portugal	0			
United Kingdom	0			
Union	0			
TAC	0			Analytical TAC Article 3 of Regulation (EC) No 847/96 shall not apply Article 4 of Regulation (EC) No 847/96 shall not apply

Status: Point in time view as at 01/10/2018.

Changes to legislation: There are currently no known outstanding effects for the Council Regulation (EU) 2018/120. (See end of Document for details)

Species:	Redfish (deep p spp.	elagic) <i>Sebastes</i>	Zone:	Union and international waters of 5; international waters of 12 and 14(RED/51214D)
Estonia		30 ^{ab}		
Germany		613 ^{ab}		
Spain		108 ^{ab}		
France	_	57 ^{ab}		
Ireland	_	Oap		
Latvia	-	11 ^{ab}		
The Netherlands	-	O _{ap}		
Poland	-	55 ^{ab}		
Portugal		129 ^{ab}		
United Kingdom		1 ab		
Union		1 004 ^{ab}		
TAC		6 500 ^{ab}		Analytical TAC Article 3 of Regulation (EC) No 847/96 shall not apply Article 4 of Regulation (EC) No 847/96 shall not apply

a May only be taken within the area bounded by the lines joining the following coordinates:

Point	Latitude	Longitude	
1	64° 45′ N	28° 30′ W	
2	62° 50′ N	25° 45′ W	
3	61° 55′ N	26° 45′ W	
4	61° 00′ N	26° 30′ W	
5	59° 00′ N	30° 00′ W	
6	59° 00′ N	34° 00′ W	
7	61° 30′ N	34° 00′ W	
8	62° 50′ N	36° 00′ W	
9	64° 45′ N	28° 30′ W	

b May only be taken from 10 May to 31 December.

Species:	RedfishSebastes	spp.	Zone:	Norwegian waters of 1 and 2(RED/1N2AB.)
Germany	766			
Spain		95		
France		84		
Portugal		405		
United Kingdom		150		
Union		1 500		
TAC		Not relevant		Analytical TAC Article 3 of Regulation (EC) No 847/96 shall not apply Article 4 of Regulation (EC) No 847/96 shall not apply
Species:	RedfishSebastes	RedfishSebastes spp.		International waters of 1 and 2(RED/1/2INT)
Union		to be established ^{ab}		
TAC		8 000°		Analytical TAC Article 3 of Regulation (EC) No 847/96 shall not apply Article 4 of Regulation (EC) No 847/96 shall not apply

a The fishery will be closed when the TAC is fully utilised by NEAFC Contracting Parties. From the closure date, Member States shall prohibit directed fishery for redfish by vessels flying their flag.

b Vessels shall limit their by-catches of redfish in other fisheries to a maximum of 1 % of the total catch retained on board.

c Provisional catch limit to cover catches of all NEAFC Contracting Parties.

Status: Point in time view as at 01/10/2018.

Changes to legislation: There are currently no known outstanding effects for the Council Regulation (EU) 2018/120. (See end of Document for details)

[F4Species: Redfish (pelagi		e)Sebastes spp.	Zone:	Greenland waters of NAFO 1F and Greenland waters of 5, 12 and 14(RED/ N1G14P)
Germany		858 ^{abc}		
France		4 ^{abc}		
United Kingdom		6 ^{abc}		
Union	-	868 ^{abc}		
Norway	-	628 ^{ab}		
Faroe Islands	-	O ^{abd}		
TAC		Not relevant		Analytical TAC Article 3 of Regulation (EC) No 847/96 shall not apply Article 4 of Regulation (EC) No 847/96 shall not apply

a May only be fished from 10 May to 31 December.

b May only be fished in Greenland waters within the Redfish Conservation Area bounded by the lines joining the following coordinates:

Point	Latitude	Longitude
1	64° 45′ N	28° 30′ W
2	62° 50′ N	25° 45′ W
3	61° 55′ N	26° 45′ W
4	61° 00′ N	26° 30′ W
5	59° 00′ N	30° 00′ W
6	59° 00′ N	34° 00′ W
7	61° 30′ N	34° 00′ W
8	62° 50′ N	36° 00′ W
9	64° 45′ N	28° 30′ W

c Special condition: this quota may also be fished in international waters of the Redfish Conservation Area mentioned above (RED/*5-14P).

d May only be fished in Greenland Waters of 5 and 14 (RED/*514GN).]

Changes to legislation: There are currently no known outstanding effects for the Council Regulation (EU) 2018/120. (See end of Document for details)

Species:	Redfish (demers	al) <i>Sebastes</i> spp.	Zone:	Greenland waters of NAFO 1F and Greenland waters of 5 and 14(RED/ N1G14D)
Germany		1 630 ^a		
France		8ª		
United Kingdom		12ª		
Union		1 650ª		
TAC		Not relevant		Analytical TAC Article 3 of Regulation (EC) No 847/96 shall not apply Article 4 of Regulation (EC) No 847/96 shall not apply

a May only be fished by trawl, and only North and West of the line defined by the following coordinates:

Point	Latitude	Longitude	
1	59° 15′ N	54° 26′ W	
2	59° 15′ N	44° 00′ W	
3	59° 30′ N	42° 45′ W	
4	60° 00′ N	42° 00′ W	
5	62° 00′ N	40° 30′ W	
6	62° 00′ N	40° 00′ W	
7	62° 40′ N	40° 15′ W	
8	63° 09′ N	39° 40′ W	
9	63° 30′ N	37° 15′ W	
10	64° 20′ N	35° 00′ W	
11	65° 15′ N	32° 30′ W	
12	65° 15′ N	29° 50′ W	

Species:	Redfish <i>Sebastes</i>	spp.	Zone:	Faroese waters of 5b(RED/05B- F.)
Belgium		1		
Germany		92		
France		6		
United Kingdom		1		

Status: Point in time view as at 01/10/2018.

Union		100		
TAC		Not relevant		Analytical TAC Article 3 of Regulation (EC) No 847/96 shall not apply Article 4 of Regulation (EC) No 847/96 shall not apply
Species:	Other species		Zone:	Norwegian waters of 1 and 2(OTH/1N2AB.)
Germany		117ª		
France		47ª		
United Kingdom		186ª		
Union		350ª		
TAC		Not relevant		Analytical TAC Article 3 of Regulation (EC) No 847/96 shall not apply Article 4 of Regulation (EC) No 847/96 shall not apply
a Exclusively for by-	-catches. No directed fishe	eries are permitted unde	er this quota.	
Species:	Other species ^a		Zone:	Faroese waters of

Species:	Other species ^a		Zone:	Faroese waters of 5b(OTH/05B- F.)
Germany		281		
France		253		
United Kingdom	_	166		
Union		700		
TAC		Not relevant		Analytical TAC Article 3 of Regulation (EC) No 847/96 shall not apply

a Excluding fish species of no commercial value.

Status: Point in time view as at 01/10/2018.

Changes to legislation: There are currently no known outstanding effects for the Council Regulation (EU) 2018/120. (See end of Document for details)

				Article 4 of Regulation (EC) No 847/96 shall not apply
a Excluding fish spe	ecies of no commercial	value.		
Species:	Flatfish		Zone:	Faroese waters of 5b(FLX/05B- F.)
Germany		9		
France		7		
United Kingdom		34		
Union		50		
TAC		Not relevant		Analytical TAC Article 3 of Regulation (EC) No 847/96 shall not apply Article 4 of Regulation (EC) No 847/96 shall not apply
Species:	By-catches ^a		Zone:	Greenland waters(B-C/ GRL)
Union		750		
TAC		Not relevant		Precautionary TAC Article 3 of Regulation (EC) No 847/96 shall not apply Article 4 of Regulation (EC) No 847/96 shall not apply

By-catches of grenadiers (*Macrourus* spp.) shall be reported in line with the following fishing opportunities tables: grenadiers in Greenland waters of 5 and 14 (GRV/514GRN) and grenadiers in Greenland waters of NAFO 1 (GRV/N1GRN.).

ANNEX IC U.K.

Status: Point in time view as at 01/10/2018.

Changes to legislation: There are currently no known outstanding effects for the Council Regulation (EU) 2018/120. (See end of Document for details)

Species:	Cod Gadus morhua		Zone:	NAFO 2J3KL(COD/ N2J3KL)
Union		0ª		
TAC		O ^a		Analytical TAC Article 3 of Regulation (EC) No 847/96 shall not apply Article 4 of Regulation (EC) No 847/96 shall not apply

a No directed fisheries are permitted under this quota. This species shall only be taken as by-catch within the following limits: a maximum of 1 250 kg or 5 %, whichever is greater.

Species:	CodGadus morhu	ıa	Zone:	NAFO 3NO(COD/ N3NO.)
Union		0^{a}		
TAC		O ^a		Analytical TAC Article 3 of Regulation (EC) No 847/96 shall not apply Article 4 of Regulation (EC) No 847/96 shall not apply

a No directed fisheries are permitted under this quota. This species shall only be taken as by-catch within the limits of a maximum of 1 000 kg or 4 %, whichever is greater.

Species:	CodGadus morh	иа	Zone:	NAFO 3M(COD/ N3M.)
Estonia	,	124		
Germany		519		
Latvia		124		
Lithuania		124		
Poland	-	423		
Spain		1 594		
France		222		
Portugal	-	2 187		
United Kingdom		1 038		
Union		6 356		

Status: Point in time view as at 01/10/2018.

TAC	1	145		Analytical TAC Article 3 of Regulation (EC) No 847/96 shall not apply Article 4 of Regulation (EC) No 847/96 shall not apply
Species:	Witch flounder Gly cynoglossus	ptocephalus	Zone:	NAFO 3L(WIT/N3L.)
Union	0,			
TAC	0,			Analytical TAC Article 3 of Regulation (EC) No 847/96 shall not apply Article 4 of Regulation (EC) No 847/96 shall not apply

Species:	Witch flounder Glypt cynoglossus	docephalus Zone:	NAFO 3NO(WIT/ N3NO.)
Estonia	49		
Latvia	49		
Lithuania	49		
Union	148	}	
TAC	1 1	16	Analytical TAC Article 3 of Regulation (EC) No 847/96 shall not apply Article 4 of Regulation (EC) No 847/96 shall not apply
Species:	American plaiceHipp platessoides	poglossoides Zone:	NAFO 3M(PLA/ N3M.)

No directed fisheries are permitted under this quota. This species shall only be taken as by-catch within the following limits: a maximum of 1 250 kg or 5 %, whichever is greater.

Status: Point in time view as at 01/10/2018.

Changes to legislation: There are currently no known outstanding effects for the Council Regulation (EU) 2018/120. (See end of Document for details)

Union	O ^a	
TAC	Oª	Analytical TAC Article 3 of Regulation (EC) No 847/96 shall not apply Article 4 of Regulation (EC) No 847/96 shall not apply

a No directed fisheries are permitted under this quota. This species shall only be taken as by-catch within the following limits: a maximum of 1 250 kg or 5 %, whichever is greater.

Species:	American plaice <i>H</i> platessoides	Iippoglossoides	Zone:	NAFO 3LNO(PLA/ N3LNO.)
Union	0) ^a		
TAC	() a		Analytical TAC Article 3 of Regulation (EC) No 847/96 shall not apply Article 4 of Regulation (EC) No 847/96 shall not apply

a No directed fisheries are permitted under this quota. This species shall only be taken as by-catch within the following limits: a maximum of 1 250 kg or 5 %, whichever is greater.

Species:	Shortfin squid <i>Illex illecebro</i>	sus Zone:	NAFO Subareas 3 and 4(SQI/ N34.)
Estonia	128ª		
Latvia	128ª		
Lithuania	128ª		
Poland	227ª		
Union	Not relevan	t ^{ab}	
TAC	34 000		Analytical TAC Article 3 of Regulation (EC) No 847/96 shall not apply

a To be fished between 1 July and 31 December 2018.

b No specified Union's share. The amount specified below, in tonnes, is available to Canada and the Member States of the Union except Estonia, Latvia, Lithuania and Poland: 29 467

Changes to legislation: There are currently no known outstanding effects for the Council Regulation (EU) 2018/120. (See end of Document for details)

	Article 4 of Regulation (EC) No 847/96 shall not apply
	not appry

a To be fished between 1 July and 31 December 2018.

b No specified Union's share. The amount specified below, in tonnes, is available to Canada and the Member States of the Union except Estonia, Latvia, Lithuania and Poland: 29 467

Species:	Yellowtail flounder <i>Limanda</i> ferruginea	Zone:	NAFO 3LNO(YEL/ N3LNO.)
Union	0_{a}		
TAC			Analytical TAC Article 3 of Regulation (EC) No 847/96 shall not apply Article 4 of Regulation (EC) No 847/96 shall not apply

a No directed fisheries are permitted under this quota. This species shall only be taken as by-catch within the following limits: a maximum of 2 500 kg or 10 %, whichever is greater. However, when the yellowtail flounder quota assigned by NAFO to Contracting Parties without a specific share of the stock is exhausted, by-catch limits shall be: a maximum of 1 250 kg or 5 %, whichever is greater.

Species:	CapelinMallotus villosus	Zone:	NAFO 3NO(CAP/ N3NO.)
Union	nion 0ª		
TAC	Oª		Analytical TAC Article 3 of Regulation (EC) No 847/96 shall not apply Article 4 of Regulation (EC) No 847/96 shall not apply

a No directed fisheries are permitted under this quota. This species shall only be taken as by-catch within the following limits: a maximum of 1 250 kg or 5 %, whichever is greater.

Status: Point in time view as at 01/10/2018.

Changes to legislation: There are currently no known outstanding effects for the Council Regulation (EU) 2018/120. (See end of Document for details)

Species:	Northern prawnPandal borealis	Zone:	NAFO 3LNO ^{ab} (PRA/ N3LNO.)
Estonia	0°		
Latvia	0°		
Lithuania	0°		
Poland	0°		
Spain	0°		
Portugal	0°		
Union	0°		
TAC	0^{c}		Analytical TAC Article 3 of Regulation (EC) No 847/96 shall not apply Article 4 of Regulation (EC) No 847/96 shall not apply

a Not including the box bounded by the following coordinates:

Point No	Latitude N	Longitude W
1	47° 20′ 0	46° 40′ 0
2	47° 20′ 0	46° 30′ 0
3	46° 00′ 0	46° 30′ 0
4	46° 00′ 0	46° 40′ 0

b Fishing is prohibited at a depth less than 200 metres in the area West of a line bound by the following coordinates:

Point No	Latitude N	Longitude W
1	46° 00′ 0	47° 49′ 0
2	46° 25′ 0	47° 27′ 0
3	46 ° 42′ 0	47° 25′ 0
4	46° 48′ 0	47° 25′ 50
5	47° 16′ 50	47° 43′ 50

c No directed fisheries are permitted under this quota. This species shall only be taken as by-catch within the following limits: a maximum of 1 250 kg or 5 %, whichever is greater.

Changes to legislation: There are currently no known outstanding effects for the Council Regulation (EU) 2018/120. (See end of Document for details)

Species:	Northern prawn <i>Pandalus</i> borealis		Zone:	NAFO 3M ^a (PRA/ *N3M.)
TAC	1	Not relevant ^b		Analytical TAC

a Vessels may also fish this stock in Division 3L in the box bounded by the following coordinates:

Point No	Latitude N	Longitude W
1	47° 20′ 0	46° 40′ 0
2	47° 20′ 0	46° 30′ 0
3	46° 00′ 0	46° 30′ 0
4	46° 00′ 0	46° 40′ 0

Moreover, fishing for shrimp is prohibited from 1 June to 31 December 2018 in the area bounded by the following coordinates:

Point No	Latitude N	Longitude W
1	47° 55′ 0	45° 00′ 0
2	47° 30′ 0	44° 15′ 0
3	46° 55′ 0	44° 15′ 0
4	46° 35′ 0	44° 30′ 0
5	46° 35′ 0	45° 40′ 0
6	47° 30′ 0	45° 40′ 0
7	47° 55′ 0	45° 00′ 0

b Not relevant. Fishery managed by limitations in fishing effort. The Member States concerned shall issue fishing authorisations for their fishing vessels engaging in this fishery and shall notify those authorisations to the Commission prior to the commencement of the vessel's activity, in accordance with Regulation (EC) No 1224/2009.

Member State	Maximum number of vessels	Maximum number of fishing days
Denmark	0	0
Estonia	0	0
Spain	0	0
Latvia	0	0
Lithuania	0	0
Poland	0	0
Portugal	0	0

Species:	Greenland halibut Reinhardtius hippoglossoides		Zone:	NAFO 3LMNO(GHL/ N3LMNO)
Estonia		331		
Germany		338		
Latvia	-	47		
Lithuania		24		
Spain		4 534		

Status: Point in time view as at 01/10/2018.

				· · · · · · · · · · · · · · · · · · ·
Portugal		1 895		
Union		7 169		
TAC		12 227		Analytical TAC Article 3 of Regulation (EC) No 847/96 shall not apply Article 4 of Regulation (EC) No 847/96 shall not apply
Species: SkateRajidae			Zone:	NAFO 3LNO(SKA/ N3LNO.)
Estonia		283		
Lithuania		62		
Spain		3 403		
Portugal		660		
Union		4 408		
TAC		7 000		Analytical TAC Article 3 of Regulation (EC) No 847/96 shall not apply Article 4 of Regulation (EC) No 847/96 shall not apply
Species:	RedfishSebaste	s spp.	Zone:	NAFO 3LN(RED/ N3LN.)
Estonia	,	702		
Germany		483		
Latvia		702		
Lithuania		702		
Union		2 589		
TAC		14 200		Analytical TAC Article 3 of Regulation (EC) No 847/96 shall not apply Article 4 of Regulation (EC)

				No 847/96 shall not apply
Species:	RedfishSebastes	spp.	Zone:	NAFO 3M(RED/ N3M.)
Estonia		1 571ª		
Germany		513ª		
Latvia		1 571ª		
Lithuania		1 571ª		
Spain		233ª		
Portugal		2 354ª		
Union		7 813ª		
TAC		10 500°		Analytical TAC Article 3 of Regulation (EC) No 847/96 shall not apply Article 4 of Regulation (EC) No 847/96 shall not apply

a This quota is subject to compliance with the TAC as shown, which is established for this stock for all NAFO Contracting Parties. Within that TAC, no more than the following mid-term limit may be fished before 1 July 2018: 5 250

Species:	Redfish Sebastes spp.		Zone:	NAFO 3O(RED/ N3O.)
Spain	1 771			
Portugal		5 229		
Union		7 000		
TAC		20 000		Analytical TAC Article 3 of Regulation (EC) No 847/96 shall not apply Article 4 of Regulation (EC) No 847/96 shall not apply
Species:	RedfishSebastes	spp.	Zone:	NAFO Subarea 2,

a No directed fisheries are permitted under this quota. This species shall only be taken as by-catch within the following limits: a maximum of 1 250 kg or 5 %, whichever is greater.

Status: Point in time view as at 01/10/2018.

Changes to legislation: There are currently no known outstanding effects for the Council Regulation (EU) 2018/120. (See end of Document for details)

		Divisions 1F and 3K(RED/ N1F3K.)
Latvia	O^a	
Lithuania	O*	
Union	O*	
TAC	0*	Analytical TAC Article 3 of Regulation (EC) No 847/96 shall not apply Article 4 of Regulation (EC) No 847/96 shall not apply

a No directed fisheries are permitted under this quota. This species shall only be taken as by-catch within the following limits: a maximum of 1 250 kg or 5 %, whichever is greater.

Species:	White hake Urophycis tenuis	Zone:	NAFO 3NO(HKW/ N3NO.)
Spain	255		
Portugal	333		
Union	588ª		
TAC	1 000		Analytical TAC Article 3 of Regulation (EC) No 847/96 shall not apply Article 4 of Regulation (EC) No 847/96 shall not apply

a Where, in accordance with Annex IA of the NAFO Conservation and Enforcement Measures, a positive vote by the Contracting Parties confirms the TAC to be 2 000 tonnes, the corresponding Union and Member State quotas shall be deemed to be as below:

Spain	509
Portugal	667
Union	1 176.

Changes to legislation: There are currently no known outstanding effects for the Council Regulation (EU) 2018/120. (See end of Document for details)

ANNEX ID U.K.

ICCAT CONVENTION AREA

Species:	Bluefin tuna Thunnus thynnus		Zone:	Atlantic Ocean, east of 45° W, and Mediterranean(BFT/ AE45WM)
Cyprus		138,65 ^d		
Greece		257,70		
Spain		5 000,28 ^{bd}		
France		4 933,97 ^{bcd}		
Croatia		779,84 ^f		
Italy		3 894,13 ^{de}		
Malta		319,49 ^d		
Portugal		470,19		
Other Member S	tates	55,76ª		
Union		15 850 ^{bcde}		
TAC		28 200		Analytical TAC Article 3 of Regulation (EC) No 847/96 shall not apply Article 4 of Regulation (EC) No 847/96 shall not apply

a Except Cyprus, Greece, Spain, France, Croatia, Italy, Malta and Portugal, and exclusively as by-catch.

b Special condition: within this TAC, the following catch limits and allocation between Member States shall apply to catches of bluefin tuna between 8 kg/75 cm and 30 kg/115 cm by the vessels referred to in point 1 of Annex IV (BFT/*8301):

Spain	757,57
France	351,93
Union	1 109,5.

c Special condition: within this TAC, the following catch limits and allocation between Member States shall apply to catches of bluefin tuna weighing no less than 6,4 kg or measuring no less than 70 cm by the vessels referred to in point 1 of Annex IV (BFT/*641):

France	100
Union	100.

d Special condition: within this TAC, the following catch limits and allocations between Member States shall apply to catches of bluefin tuna between and 8 kg/75 cm and 30 kg/115 cm by the vessels referred to in point 2 of Annex IV (BFT/*8302):

Status: Point in time view as at 01/10/2018.

Changes to legislation: There are currently no known outstanding effects for the Council Regulation (EU) 2018/120. (See end of Document for details)

Spain	100,01
France	98,68
Italy	77,88
Cyprus	6,39
Malta	9,40
Union	292,36.

e Special condition: within this TAC, the following catch limits and allocations between Member States shall apply to catches of bluefin tuna between and 8 kg/75 cm and 30 kg/115 cm by the vessels referred to in point 3 of Annex IV (BFT/*643):

Italy	77,88
Union	77,88.

f Special Condition: within this TAC, the following catch limits and allocations between Member States shall apply to catches of bluefin tuna between 8 kg/75 cm and 30 kg/115 cm by the vessels referred to in point 3 of Annex IV for farming purposes (BFT/*8303F):

Croatia	701,84
Union	701,84.

Species:	Swordfish Xiphias gladius		Zone:	Atlantic Ocean, North of 5° N(SWO/ AN05N)
Spain		6 598,43 ^b		
Portugal		978,81 ^b		
Other Member St	ates	108,47 ^{ab}		
Union		7 685,7		
TAC		13 200		Analytical TAC Article 3 of Regulation (EC) No 847/96 shall not apply Article 4 of Regulation (EC) No 847/96 shall not apply

- a Except Spain and Portugal, and exclusively as by-catch.
- b Special condition: up to 2,39 % of this amount may be fished in the Atlantic Ocean, South of 5° N (SWO/*AS05N).

Species:	Swordfish Xiphias gladius	Zone:	Atlantic
-			Ocean, South
			of 5° N(SWO/
			AS05N)

Special condition: up to 3,51 % of this amount may be fished in the Atlantic Ocean, North of 5° N (SWO/*AN05N).

Changes to legislation: There are currently no known outstanding effects for the Council Regulation (EU) 2018/120. (See end of Document for details)

Spain	4 546,08ª	
Portugal	417,45ª	
Union	4 963,53	
TAC	14 000	Analytical TAC Article 3 of Regulation (EC) No 847/96 shall not apply Article 4 of Regulation (EC) No 847/96 shall not apply

a Special condition: up to 3,51 % of this amount may be fished in the Atlantic Ocean, North of 5° N (SWO/*AN05N).

Species	SwordfishXiphias gladius	Zone:	Mediterranean Sea(SWO/ MED)
Croatia	15,52ª		
Cyprus	57,23ª		
Spain	1 767,82ª		
France	123,21ª		
Greece	1 170,26ª		
Italy	3 624,17ª		
Malta	429,96ª		
Union	7 188,17ª		
TAC	10 185		Analytical TAC Article 3 of Regulation (EC) No 847/96 shall not apply. Article 4 of Regulation (EC) No 847/96 shall not apply.

a This quota may only be fished from 1 April 2018 to 31 December 2018.

Species:	Northern albacore Thunnus	Zone:	Atlantic
_	alalunga		Ocean, north

a The number of Union fishing vessels fishing for northern albacore as a target species, in accordance with Article 12 of Council Regulation (EC) No 520/2007 [1], shall be as follows: 1 253.

^[1] Council Regulation (EC) No 520/2007 of 7 May 2007 laying down technical measures for the conservation of certain stocks of highly migratory species and repealing Regulation (EC) No 973/2001 (OJ L 123, 12.5.2007, p. 3).

Status: Point in time view as at 01/10/2018.

Changes to legislation: There are currently no known outstanding effects for the Council Regulation (EU) 2018/120. (See end of Document for details)

		of 5° N(ALB/ AN05N)
Ireland	2 845,21	
Spain	15 015,58	
France	5 871,12	
United Kingdom	239,48	
Portugal	2 123,27	
Union	26 094,65ª	
TAC	33 600	Analytical TAC Article 3 of Regulation (EC) No 847/96 shall not apply Article 4 of Regulation (EC) No 847/96 shall not apply

a The number of Union fishing vessels fishing for northern albacore as a target species, in accordance with Article 12 of Council Regulation (EC) No 520/2007 [1], shall be as follows: 1 253.

[1] Council Regulation (EC) No 520/2007 of 7 May 2007 laying down technical measures for the conservation of certain stocks of highly migratory species and repealing Regulation (EC) No 973/2001 (OJ L 123, 12.5.2007, p. 3).

Species:	Southern albacoreTh alalunga	unnus Zone:	Atlantic Ocean, south of 5° N(ALB/ AS05N)
Spain	905,	86	
France	297,	70	
Portugal	633,	94	
Union	1 83	7,5	
TAC	24 0	00	Analytical TAC Article 3 of Regulation (EC) No 847/96 shall not apply Article 4 of Regulation (EC) No 847/96 shall not apply
Species:	Bigeye tuna Thunnus	obesus Zone:	Atlantic Ocean(BET/ ATLANT)
Spain	9 79	1,92	

France	1	159,18		
Portugal		717,47		
Union		7 668,56		
TAC		7 850		Analytical TAC Article 3 of Regulation (EC) No 847/96 shall not apply Article 4 of Regulation (EC) No 847/96 shall not apply
Species:	Blue marlin <i>Makai</i>	ra nigricans	Zone:	Atlantic Ocean(BUM/ ATLANT)
Spain	0			
France	30	64,31		
Portugal	50	0,44		
Union	4	14,75		
TAC	1	985		Analytical TAC Article 3 of Regulation (EC) No 847/96 shall not apply Article 4 of Regulation (EC) No 847/96 shall not apply
Species:	White marlin Tetra	pturus albidus	Zone:	Atlantic Ocean(WHM/ ATLANT)
Spain	0			
Portugal	0			
Union	0			
TAC	3.	55		Analytical TAC Article 3 of Regulation (EC) No 847/96 shall not apply Article 4 of Regulation (EC) No 847/96 shall not apply

Status: Point in time view as at 01/10/2018.

Species:	Yellowfin tuna Thunnus albacares	Zone:	Atlantic Ocean,(YFT/ ATLANT)
TAC	111 000		Analytical TAC Article 3 of Regulation (EC) No 847/96 shall not apply Article 4 of Regulation (EC) No 847/96 shall not apply
Species:	Sailfish Istiophorus albicans	Zone:	Atlantic Ocean, east of 45° W(SAI/ AE45W)
TAC	1 271		Analytical TAC Article 3 of Regulation (EC) No 847/96 shall not apply Article 4 of Regulation (EC) No 847/96 shall not apply
Species:	Sailfish Istiophorus albicans	Zone:	Atlantic Ocean, west of 45° W(SAI/ AW45W)
TAC	1 030		Analytical TAC Article 3 of Regulation (EC) No 847/96 shall not apply Article 4 of Regulation (EC) No 847/96 shall not apply
Species:	Blue shark <i>Prionace glauca</i>	Zone:	Atlantic Ocean, north of 5° N(BSH/ AN05N)
TAC	39 102ª		Analytical TAC Article 3 of Regulation (EC)

a The time period and the calculation method used by ICCAT to set the catch limit for North Atlantic blue shark shall not prejudge the time period and the calculation method used to define any future allocation key at Union level.

ANNEX IE Document Generated: 2023-12-10

Status: Point in time view as at 01/10/2018.

Changes to legislation: There are currently no known outstanding effects for the Council Regulation (EU) 2018/120. (See end of Document for details)

No 847/96 shall
not apply
Article 4 of
Regulation (EC)
No 847/96 shall
not apply

The time period and the calculation method used by ICCAT to set the catch limit for North Atlantic blue shark shall not prejudge the time period and the calculation method used to define any future allocation key at Union level.

ANNEX IE U.K.

ANTARCTIC CCAMLR CONVENTION AREA

Those TACs, adopted by CCAMLR, are not allocated to the members of CCAMLR and hence the Union's share is undetermined. Catches are monitored by the Secretariat of CCAMLR, which will communicate when fishing shall cease due to TAC exhaustion.

Unless specified otherwise, those TACs are applicable for the period from 1 December 2017 to 30 November 2018.

Species:	Mackerel icefish Champsocephalus gunnari	Zone:	FAO 48.3 Antarctic(ANI/ F483.)
TAC	4 733		Analytical TAC Article 3 of Regulation (EC) No 847/96 shall not apply Article 4 of Regulation (EC) No 847/96 shall not apply

Species:	Mackerel icefish <i>Champsocephalus gunnari</i>	Zone:	FAO 58.5.2 Antarctic ^a (ANI/ F5852.)
TAC	526		Analytical TAC Article 3 of Regulation (EC)

- **a** For the purpose of this TAC, the area open to the fishery is specified as that portion of FAO statistical division 58.5.2 that lies within the area enclosed by a line:
 - starting at the point where the meridian of longitude 72° 15' E intersects the Australia-France Maritime Delimitation
 Agreement Boundary then south along the meridian to its intersection with the parallel of latitude 53° 25' S,
 - then east along that parallel to its intersection with the meridian of longitude 74° E,
 - then northeasterly along the geodesic to the intersection of the parallel of latitude 52° 40′ S and the meridian of longitude 76° E,
 - then north along the meridian to its intersection with the parallel of latitude 52° S,
 - then northwesterly along the geodesic to the intersection of the parallel of latitude 51° S with the meridian of longitude 74° 30′ E, and
 - then southwesterly along the geodesic to the point of commencement.

Status: Point in time view as at 01/10/2018.

Changes to legislation: There are currently no known outstanding effects for the Council Regulation (EU) 2018/120. (See end of Document for details)

	No 847/96 shall not apply Article 4 of Regulation (EC) No 847/96 shall not apply
	not apply

- **a** For the purpose of this TAC, the area open to the fishery is specified as that portion of FAO statistical division 58.5.2 that lies within the area enclosed by a line:
 - starting at the point where the meridian of longitude 72° 15' E intersects the Australia-France Maritime Delimitation Agreement Boundary then south along the meridian to its intersection with the parallel of latitude 53° 25' S,
 - then east along that parallel to its intersection with the meridian of longitude 74° E,
 - then northeasterly along the geodesic to the intersection of the parallel of latitude 52° 40′ S and the meridian of longitude 76° E,
 - then north along the meridian to its intersection with the parallel of latitude 52° S,
 - then northwesterly along the geodesic to the intersection of the parallel of latitude 51° S with the meridian of longitude 74° 30′ E, and
 - then southwesterly along the geodesic to the point of commencement.

Species:	Blackfin icefish <i>Chaenocephalus</i> aceratus	Zone:	FAO 48.3 Antarctic(SSI/ F483.)
TAC	2 200ª		Analytical TAC Article 3 of Regulation (EC) No 847/96 shall not apply Article 4 of Regulation (EC) No 847/96 shall not apply

a Exclusively for by-catches. No directed fisheries are permitted under this TAC.

Species:	Unicorn icefish <i>Channichthys</i> rhinoceratus	Zone:	FAO 58.5.2 Antarctic(LIC/ F5852.)	
TAC	1 663ª		Analytical TAC Article 3 of Regulation (EC) No 847/96 shall not apply Article 4 of Regulation (EC) No 847/96 shall not apply	

a Exclusively for by-catches. No directed fisheries are permitted under this TAC.

Changes to legislation: There are currently no known outstanding effects for the Council Regulation (EU) 2018/120. (See end of Document for details)

Species:	Patagonian toothfish Dissostichus eleginoides	Zone:	FAO 48.3 Antarctic(TOP/ F483.)
TAC	2 600°a		Analytical TAC Article 3 of Regulation (EC) No 847/96 shall not apply Article 4 of Regulation (EC) No 847/96 shall not apply

a This TAC is applicable for longline fishery for the period from 16 April to 14 September 2018 and for pot fishery for the period from 1 December 2017 to 30 November 2018.

Special condition:

Within the limits of the abovementioned quota, no more than the quantities given below may be taken in the Subareas specified:

Management Area A: 48° W to 43° 30′ W — 52° 30′ S to 56° S (TOP/*F483A):	0
Management Area B: 43° 30′ W to 40° W — 52° 30′ S to 56° S (TOP/*F483B):	780
Management Area C: 40° W to 33° 30′ W — 52° 30′ S to 56° S (TOP/*F483C):	1 820

Species:	Patagonian toothfish Dissostichus eleginoides	Zone:	FAO 48.4 Antarctic North(TOP/ F484N.)
TAC	26ª		Analytical TAC Article 3 of Regulation (EC) No 847/96 shall not apply Article 4 of Regulation (EC) No 847/96 shall not apply

a This TAC is applicable within the area bounded by latitudes 55° 30' S and 57° 20' S and by longitudes 25° 30' W and 29° 30' W.

Species:	Patagonian toothfish Dissostichus eleginoides	Zone:	FAO 58.5.2 Antarctic(TOP/ F5852.)
TAC	3 525ª		Analytical TAC Article 3 of Regulation (EC) No 847/96 shall not apply Article 4 of Regulation (EC)

a This TAC is applicable for west of 79° 20' E only. Fishing east of this meridian within this zone is prohibited.

Status: Point in time view as at 01/10/2018.

				No 847/96 shall not apply	
a This TAC is ap	plicable for west of 79° 20' E	only. Fishing eas	t of this meridian within thi		
Species:	Antarctic tooth	fish <i>Dissostic</i>	hus Zone:	FAO 48.4 Antarctic South(TOA/ F484S.)	
	plicable within the area boun	37ª ded by latitudes 5	7° 20′ S and 60° 00′ S and b	Analytical TAC Article 3 of Regulation (EC) No 847/96 shall not apply Article 4 of Regulation (EC) No 847/96 shall not apply	
00′ W.					
Species:	KrillEuphausia	superba	Zone:	FAO 48(KRI/ F48.)	
TAC		5 610 000		Analytical TAC Article 3 of Regulation (EC) No 847/96 shall not apply Article 4 of Regulation (EC) No 847/96 shall not apply	
Special condition: Within the limits of a subareas specified:	total combined catch of 620	000 tonnes, no m	ore than the quantities give	n below may be taken in the	
Division 48.1 (KR	I/*F481.):	15.	5 000		
Division 48.2 (KR	I/*F482.):	279	279 000		
Division 48.3 (KR	I/*F483.):	279	279 000		
Division 48.4 (KR	I/*F484.):	93	000		
Species:	Krill <i>Euphausia</i>	superba	Zone:	FAO 58.4.1 Antarctic(KRI F5841.)	
TAC		440 000		Analytical TAC	
Special condition: Within the limits of t	he abovementioned quota, no	o more than the qu	antities given below may b	e taken in the subareas specified	
Division 58.4.1 we	st of 115° E (KRI/*F-41W):	: 27	7 000		
Division 58.4.1 east of 115° E (KRI/*F-41E):			163 000		

ANNEX IE
Document Generated: 2023-12-10

Regulation (EC) No 847/96 shall

not apply

Status: Point in time view as at 01/10/2018.

Special condition: Within the limits of	the abovementioned quota, no	more than the	quantities given belov]] 1]]	Article 3 of Regulation (EC) No 847/96 shall not apply Article 4 of Regulation (EC) No 847/96 shall not apply
	vest of 115° E (KRI/*F-41W):				
	ast of 115° E (KRI/*F-41E):		277 000 163 000		
		<u> </u>	103 000		
Species:	KrillEuphausia	superba	Zone		FAO 58.4.2 Antarctic(KRI/ F5842.)
TAC Special condition:		2 645 000]] 1 2 1	Analytical TAC Article 3 of Regulation (EC) No 847/96 shall not apply Article 4 of Regulation (EC) No 847/96 shall not apply
	the abovementioned quota, no rest of 55° E (KRI/*F-42W):	more than the	quantities given below	v may be taken in	the subareas specified:
	ast of 55° E (KRI/*F-42E):		192 000		
			192 000	-	
Species:	Bigeye grenadie scaled rattailMa holotrachys and carinatus	crourus			FAO 58.5.2 Antarctic(GR1/ F5852.)
TAC		360ª]	Analytical TAC Article 3 of Regulation (EC) No 847/96 shall not apply Article 4 of

a Exclusively for by-catches. No directed fisheries are permitted under this TAC.

Status: Point in time view as at 01/10/2018.

Species:	Caml grenadier and Whi grenadier Macrourus cam Macrourus whitsoni		FAO 58.5.2 Antarctic(GR2/ F5852.)
TAC	409ª		Analytical TAC Article 3 of Regulation (EC) No 847/96 shall not apply Article 4 of Regulation (EC) No 847/96 shall not apply
a Exclusively for	or by-catches. No directed fisheries are permi	itted under this TAC.	
Species:	Grenadiers <i>Macrourus</i> sp	p. Zone:	FAO 48.3 Antarctic(GRV F483.)
TAC	130ª		Analytical TAC Article 3 of Regulation (EC) No 847/96 shall not apply Article 4 of Regulation (EC) No 847/96 shall not apply
a Exclusively fo	or by-catches. No directed fisheries are permi	itted under this TAC.	
Species:	Grenadiers <i>Macrourus</i> sp	p. Zone:	FAO 48.4 Antarctic(GRV/ F484.)
TAC	10,1ª		Analytical TAC Article 3 of Regulation (EC) No 847/96 shall
			not apply Article 4 of Regulation (EC) No 847/96 shall not apply
a Exclusively fo	or by-catches. No directed fisheries are permi	itted under this TAC.	Article 4 of Regulation (EC) No 847/96 shall
a Exclusively fo	Humped rockcod Gobiono gibberifrons		Article 4 of Regulation (EC) No 847/96 shall

Status: Point in time view as at 01/10/2018.

			No 847/96 shall not apply Article 4 of Regulation (EC) No 847/96 shall not apply
a Exclusively for	by-catches. No directed fisheries are	permitted under this TAC.	
Species:	Marbled rockcod <i>Note</i> rossii	othenia Zone:	FAO 48.3 Antarctic(NOR/ F483.)
TAC	300ª		Analytical TAC Article 3 of Regulation (EC) No 847/96 shall not apply Article 4 of Regulation (EC) No 847/96 shall not apply
a Exclusively for	by-catches. No directed fisheries are	permitted under this TAC.	
Species:	Grey rockcodLepidon squamifrons	zotothen Zone:	FAO 48.3 Antarctic(NOS/ F483.)
TAC	300ª		Analytical TAC Article 3 of Regulation (EC) No 847/96 shall not apply Article 4 of Regulation (EC) No 847/96 shall not apply
a Exclusively for	by-catches. No directed fisheries are	permitted under this TAC.	
Species:	Grey rockcodLepidon squamifrons	zotothen Zone:	FAO 58.5.2 Antarctic(NOS/ F5852.)
TAC	80ª		Analytical TAC Article 3 of Regulation (EC) No 847/96 shall not apply Article 4 of Regulation (EC) No 847/96 shall not apply
a Exclusively for	by-catches. No directed fisheries are	permitted under tills TAC.	

Status: Point in time view as at 01/10/2018.

Changes to legislation: There are currently no known outstanding effects for the Council Regulation (EU) 2018/120. (See end of Document for details)

Species:	Crabs <i>Paralomis</i> spp.	Zone:	FAO 48.3 Antarctic(PAI/ F483.)
TAC	0		Analytical TAC Article 3 of Regulation (EC) No 847/96 shall not apply Article 4 of Regulation (EC) No 847/96 shall not apply
Species:	South Georgia	Zone:	FAO 48.3
species.	icefishPseudochaenichthys georgianus	Zone.	Antarctic(SGI/ F483.)
TAC	300°a		Analytical TAC Article 3 of Regulation (EC) No 847/96 shall not apply Article 4 of Regulation (EC) No 847/96 shall not apply
a Exclusively for	or by-catches. No directed fisheries are permitted un	der this TAC.	
Species:	Skates and raysRajiformes	Zone:	FAO 48.3 Antarctic(SRX/ F483.)
TAC	130 ^a		Analytical TAC Article 3 of Regulation (EC) No 847/96 shall not apply Article 4 of Regulation (EC) No 847/96 shall not apply
a Exclusively for	or by-catches. No directed fisheries are permitted un	der this TAC.	
Species:	Skates and raysRajiformes	Zone:	FAO 48.4 Antarctic(SRX/ F484.)
TAC	3,2ª		Analytical TAC Article 3 of Regulation (EC) No 847/96 shall not apply

Exclusively for by-catches. No directed fisheries are permitted under this TAC.

Status: Point in time view as at 01/10/2018.

Changes to legislation: There are currently no known outstanding effects for the Council Regulation (EU) 2018/120. (See end of Document for details)

				Article 4 of Regulation (EC) No 847/96 shall not apply
a Exclusively for	or by-catches. No directed fisheries a	are permitted unde	r this TAC.	
Species:	Skates and raysRaja	iformes	Zone:	FAO 58.5.2 Antarctic(SRX/ F5852.)
TAC	or by-catches. No directed fisheries a		r this TAC	Analytical TAC Article 3 of Regulation (EC) No 847/96 shall not apply Article 4 of Regulation (EC) No 847/96 shall not apply
a Exclusively for	of by-catches. No directed fisheries a	are permitted unde	Tulis IAC.	
Species:	Other species		Zone:	FAO 58.5.2 Antarctic(OTH/ F5852.)
TAC	50	a		Analytical TAC Article 3 of Regulation (EC) No 847/96 shall not apply Article 4 of Regulation (EC) No 847/96 shall not apply
a Exclusively for	or by-catches. No directed fisheries a	are permitted unde	r this TAC.	

ANNEX IF U.K.

SOUTH-EAST ATLANTIC OCEAN SEAFO CONVENTION AREA

Those TACs are not allocated to the members of SEAFO and hence the Union's share is undetermined. Catches are monitored by the Secretariat of SEAFO, which will communicate when fishing shall cease due to a TAC exhaustion.

Species:	Alfonsinos Beryx spp.	Zone:	SEAFO(ALF/ SEAFO)
TAC	200ª		Precautionary TAC
a No more than 132	tonnes may be taken in Division B1 (AI	.F/*F47NA).	·

Species:	Deep-sea red crab <i>Chaceon</i> spp	Zone:	SEAFO Sub- Division B1 ^a (GER/ F47NAM)
TAC	180ª		Precautionary TAC
its westeits northeits southe	be of this TAC, the area open to the fishery is define rn boundary on the longitude 0° E; ern boundary on the latitude 20° S; ern boundary on the latitude 28° S, and rn boundary outer limits of the Namibian EEZ.	d as having:	
Species:	Deep-sea red crab <i>Chaceon</i> spp	Zone:	SEAFO, excluding Sub-Division B1(GER/ F47X)
TAC	200		Precautionary TAC
Species:	Patagonian toothfish Dissostichus eleginoid	Zone:	SEAFO Sub- Area D(TOP/ F47D)
ТАС	266		Precautionary TAC
Species:	Patagonian toothfish Dissostichus eleginoid	Zone:	SEAFO, excluding Sub Area D(TOP/ F47-D)
ТАС	0		Precautionary TAC
Species:	Orange roughy Hoplostethus atlanticus	Zone:	SEAFO Sub- Division B1 ^a (ORY/ F47NAM)
TAC	Op		Precautionary TAC
its westeits northeits souththe easte	the of this Annex, the area open to the fishery is definent boundary on the longitude 0° E; the pern boundary on the latitude 20° S; the boundary on the latitude 28° S, and the boundary outer limits of the Namibian EEZ.	ned as having:	1
b Except for a by	y-catch allowance of 4 tonnes (ORY/*F47NA).		
Species:	Orange roughy Hoplostethus atlanticus	Zone:	SEAFO, excluding Sub-Division

Status: Point in time view as at 01/10/2018.

Changes to legislation: There are currently no known outstanding effects for the Council Regulation (EU) 2018/120. (See end of Document for details)

			B1(ORY/ F47X)
TAC	50		Precautionary TAC
Species:	Pelagic armourhead Pseudopentac spp.	Zone:	SEAFO(EDW/ SEAFO)
TAC	135		Precautionary TAC

ANNEX IG U.K.

SOUTHERN BLUEFIN TUNA — AREAS OF DISTRIBUTION

Species:	Southern bluefin tuna? maccoyii	Thunnus Zone:	All areas of distribution(SBF, F41-81)
Union	11ª		
TAC	17 647	7	Analytical TAC Article 3 of Regulation (EC) No 847/96 shall not apply. Article 4 of Regulation (EC) No 847/96 shall not apply.

a Exclusively for by-catches. No directed fisheries are permitted under this quota.

ANNEX IH U.K.

WCPFC CONVENTION AREA

Species:	SwordfishXiphias gladius	Zone:	WCPFC Convention Area south of 20° S(SWO/ F7120S)
Union	3 170,36		
TAC	Not relevan	t	Precautionary TAC

Status: Point in time view as at 01/10/2018.

Changes to legislation: There are currently no known outstanding effects for the Council Regulation (EU) 2018/120. (See end of Document for details)

ANNEX IJ U.K.

SPRFMO CONVENTION AREA

[F2Species:	Jack mackerel7 murphyi	rachurus	Zone:	SPRFMO Convention Area(CJM/ SPRFMO)
Germany		8 849,28		
The Netherlands		9 591,7		
Lithuania		6 157,56		
Poland	-	10 587,46		
Union	_	35 186		
TAC		Not relevant		Analytical TAC Article 3 of Regulation (EC) No 847/96 shall not apply Article 4 of Regulation (EC) No 847/96 shall not apply]

ANNEX IK U.K.

IOTC AREA OF COMPETENCE

Catches of yellowfin tuna by Union vessels fishing with purse seiners shall not exceed the catch limits set out in this Annex.

Species:	Yellowfin tuna albacares	Thunnus	Zone:	IOTC Area of Competence(YFT/ IOTC)
France		29 501		
Italy		2 515		
Spain		45 682		
Union		77 698		
TAC		Not relevant		Analytical TAC Article 3 of Regulation (EC) No 847/96 shall not apply Article 4 of Regulation (EC)

ANNEX IIA Document Generated: 2023-12-10

Status: Point in time view as at 01/10/2018.

Changes to legislation: There are currently no known outstanding effects for the Council Regulation (EU) 2018/120. (See end of Document for details)

No 847/96 shall not apply

ANNEX IL U.K.

GFCM AGREEMENT AREA

Species:	Small pelagic species (A and Sardine) Engraulis encrasicolus and Sardin pilchardus	•	Union and International waters of GFCM-GSAs 17 and 18(SP1/ GF1718)
Union	112 70)0 ^{ab}	
TAC	Not re	elevant	Maximum level of catches Article 3 of Regulation (EC) No 847/96 shall not apply Article 4 of Regulation (EC) No 847/96 shall not apply

- a Concerning Slovenia, the quantities are based on the level of catches exerted in 2014, up to an amount which should not exceed 300 tonnes.
- **b** Limited to Croatia, Italy and Slovenia.

ANNEX IIA U.K.

FISHING EFFORT FOR VESSELS IN ICES SUBAREA 4

- 1. Scope U.K.
- 1.1. This Annex shall apply to Union fishing vessels carrying on board or deploying any of the gears referred to in Article 10 of Regulation (EC) No 1342/2008⁽³³⁾ and present in any of the geographical areas specified in that regulation.
- 1.2. This Annex shall not apply to vessels of less than 10 metres' length overall. Those vessels shall not be required to carry fishing authorisations issued in accordance with Article 7 of Regulation (EC) No 1224/2009. Member States concerned shall assess the fishing effort of those vessels, using appropriate sampling methods.
- 2. **Authorisations U.K.**

If a Member State deems it appropriate in order to reinforce the sustainable implementation of this effort regime, it may introduce a prohibition to fish with regulated gear in any of the geographical areas to which this Annex applies by any of vessels flying its flag which has no

Status: Point in time view as at 01/10/2018.

Changes to legislation: There are currently no known outstanding effects for the Council Regulation (EU) 2018/120. (See end of Document for details)

record of such fishing activity, unless it ensures that equivalent capacity, measured in kilowatts, is prevented from fishing in that area.

3. Maximum allowable fishing effort U.K.

The maximum allowable effort referred to in Article 9(2) of Regulation (EC) No 676/2007 for the management period specified in Article 1(2)(b) of this Regulation shall be as follows:

Regulated gear: BT1 + BT2: beam trawls (TBB) of mesh equal to or larger than 80 mm

Maximum allowable fishing effort in kilowatt days in ICES subarea 4:

Regulated gear	BE	DK	DE	NL	UK
BT1 + BT2	5 693 620	1 432 092	1 972 158	39 475 162	10 568 178

4. **Management U.K.**

- 4.1. Member States shall manage the maximum allowable effort in accordance with the conditions laid down in Article 9 of Regulation (EC) No 676/2007 and Articles 26 to 35 of Regulation (EC) No 1224/2009.
- 4.2. A Member State may establish management periods for allocating all or parts of the maximum allowable effort to individual vessels or groups of vessels. In such case, the number of days or hours for which a vessel may be present within the area during a management period shall be fixed at the discretion of the Member State concerned. During any such management periods, the Member State concerned may reallocate effort between individual vessels or groups of vessels.
- 4.3. If a Member State authorises vessels flying its flag to be present within an area by hours, it shall continue measuring the consumption of days in accordance with the conditions referred to in point 4.1. Upon request by the Commission, the Member State concerned shall demonstrate its precautionary measures taken to avoid an excessive consumption of effort within the area due to a vessel terminating presences in the area before the end of a 24-hour period.

5. **Fishing effort report** U.K.

Article 28 of Regulation (EC) No 1224/2009 shall apply to vessels falling under the scope of this Annex. The geographical area referred to in that Article shall be understood as ICES subarea 4.

6. Communication of relevant data U.K.

Member States shall transmit to the Commission the data on fishing effort deployed by their fishing vessels in accordance with Articles 33 and 34 of Regulation (EC) No 1224/2009.

Changes to legislation: There are currently no known outstanding effects for the Council Regulation (EU) 2018/120. (See end of Document for details)

ANNEX IIB U.K.

FISHING EFFORT FOR VESSELS IN THE CONTEXT OF THE RECOVERY OF CERTAIN SOUTHERN HAKE AND NORWAY LOBSTER STOCKS IN ICES DIVISIONS 8c AND 9a EXCLUDING THE GULF OF CÁDIZ

CHAPTER I U.K.

General Provisions

1. Scope U.K.

This Annex shall apply to Union fishing vessels of 10 metres' length overall or more carrying on board or deploying trawls, Danish seines or similar gears of mesh size equal to or larger than 32 mm and gillnets of mesh size equal to or larger than 60 mm or bottom longlines in accordance with Regulation (EC) No 2166/2005, and present in ICES divisions 8c and 9a excluding the Gulf of Cádiz.

2. **Definitions** U.K.

For the purposes of this Annex:

- (a) 'gear grouping' means the grouping consisting of the following two gear categories:
 - (i) trawls, Danish seines or similar gears of mesh size equal to or larger than 32 mm, and
 - (ii) gillnets of mesh size equal to or larger than 60 mm and bottom longlines;
- (b) 'regulated gear' means any of the two gear categories belonging to the gear grouping;
- (c) 'area' means ICES divisions 8c and 9a excluding the Gulf of Cádiz;
- (d) 'current management period' means the period specified in Article 1(2)(b) of this Regulation;
- (e) 'special conditions' means the special conditions set out in point 6.1.

3. Limitation in activity U.K.

Without prejudice to Article 29 of Regulation (EC) No 1224/2009, each Member State shall ensure that, when carrying on board any regulated gear, Union fishing vessels flying its flag shall be present within the area for no more than the number of days specified in Chapter III of this Annex.

CHAPTER II U.K.

Authorisations

4. **Authorised vessels U.K.**

4.1. A Member State shall not authorise fishing with regulated gear in the area by any vessel flying its flag which has no record of such fishing activity in the area in the period from 2002 to 2017, excluding the record of fishing activities as a result of transfer of days between fishing vessels, unless it ensures that equivalent capacity, measured in kilowatts, is prevented from fishing in the area.

Status: Point in time view as at 01/10/2018.

Changes to legislation: There are currently no known outstanding effects for the Council Regulation (EU) 2018/120. (See end of Document for details)

4.2. A vessel flying the flag of a Member State having no quotas in the area shall not be authorised to fish in the area with regulated gear, unless the vessel is allocated a quota after a transfer as permitted in accordance with Article 16(8) of Regulation (EU) No 1380/2013 and is allocated days at sea in accordance with point 11 or 12 of this Annex.

CHAPTER III U.K.

Number of days present within the area allocated to Union fishing vessels

- 5. **Maximum number of days** U.K.
- 5.1. During the current management period, the maximum number of days at sea for which a Member State may authorise a vessel flying its flag to be present within the area having carried on board any regulated gear is shown in Table I.
- 5.2. If a vessel is able to demonstrate that its hake catches represent less than 8 % of the total live weight of fish caught in a given fishing trip, the flag Member State of the vessel shall be allowed not to count the days at sea associated with that fishing trip against the applicable maximum number of days at sea as set out in Table I.
- 6. Special conditions for the allocation of days U.K.
- 6.1. For the purposes of fixing the maximum number of days at sea that a Union fishing vessel may be authorised by its flag Member State to be present within the area, the following special conditions shall apply in accordance with Table I: U.K.
- (a) the total landings of hake in each of the two calendar years 2015 and 2016 made by the vessel concerned shall represent less than 5 tonnes according to the landings in live weight; and
- (b) the total landings of Norway lobster in the years specified in point (a) above made by the vessel concerned shall represent less than 2,5 tonnes according to the landings in live weight.
- 6.2. If a vessel benefits from an unlimited number of days as a result of its compliance with the special conditions, the vessel's landings in the current management period shall not exceed 5 tonnes of the total landings in live weight of hake and 2,5 tonnes of the total landings in live weight of Norway lobster.
- 6.3. When either of the special conditions is not met by a vessel, that vessel shall, with immediate effect, no longer be entitled to the allocation of days corresponding to the given special condition.
- 6.4. The application of the special conditions referred to in point 6.1. may be transferred from one vessel to one or more other vessels which replace that vessel in the fleet, provided that the replacing vessel uses similar gear and does not have in any year of its operation a record of landings of hake and Norway lobster higher than the quantities specified in point 6.1. U.K.

Changes to legislation: There are currently no known outstanding effects for the Council Regulation (EU) 2018/120. (See end of Document for details)

Table I

Maximum number of days a vessel may be present within the area by fishing gear per year

Special condition	Regulated gear	Maximum number o	f days
	Trawls, Danish seines	ES	126
	and similar gears of mesh size \geq 32 mm,	FR	109
	I	PT	113
6.1.(a) and 6.1.(b)	Trawls, Danish seines and similar gears of mesh size ≥ 32 mm, gillnets of mesh size ≥ 60 mm and bottom longlines	Unlimited	

7. Kilowatt day system U.K.

- 7.1. A Member State may manage its fishing effort allocations in accordance with a kilowatt days system. Through that system it may authorise any vessel concerned by any regulated gear and special conditions as set out in Table I to be present within the area for a maximum number of days which is different from that set out in that Table, provided that the overall amount of kilowatt days corresponding to the regulated gear and to the special conditions is respected.
- 7.2. This overall amount of kilowatt days shall be the sum of all individual fishing efforts allocated to the vessels flying the flag of that Member State and qualified for the regulated gear and, where applicable, the special conditions. Such individual fishing efforts shall be calculated in kilowatt days by multiplying the engine power of each vessel by the number of days at sea it would benefit from, according to Table I, if point 7.1. were not applied. For as long as the number of days is unlimited according to Table I, the relevant number of days the vessel would benefit from is 360.
- 7.3. A Member State wishing to benefit from the system referred to in point 7.1. shall submit a request to the Commission, for the regulated gear and special conditions as laid down in Table I, with reports in electronic format containing the details of the calculation based on: U.K.
- (a) the list of vessels authorised to fish by indicating their Union fishing fleet register number (CFR) and their engine power;
- (b) the track record of the years specified in point 6.1.(a) for such vessels reflecting the catch composition defined in the special condition referred to in point 6.1.(a) or (b), if those vessels are qualified for such special conditions;
- (c) the number of days at sea for which each vessel would have initially been authorised to fish according to Table I and the number of days at sea which each vessel would benefit from in application of point 7.1.

Status: Point in time view as at 01/10/2018.

- 7.4. On the basis of that request, the Commission shall assess whether the conditions referred to in point 7 are complied with and, where applicable, may authorise that Member State to benefit from the system referred to in point 7.1.
- 8. Allocation of additional days for permanent cessation of fishing activities U.K.
- 8.1. An additional number of days at sea on which a vessel may be authorised by its flag Member State to be present within the area when carrying on board any regulated gear may be allocated to a Member State by the Commission on the basis of permanent cessations of fishing activities that have taken place during the preceding management period, either in accordance with Article 23 of Council Regulation (EC) No 1198/2006⁽³⁴⁾ or Council Regulation (EC) No 744/2008⁽³⁵⁾. Permanent cessations resulting from any other circumstances may be considered by the Commission on a case-by-case basis, following a written and duly motivated request from the Member State concerned. Such written request shall identify the vessels concerned and confirm, for each of them, that they shall never return to fishing activities.
- 8.2. The effort expended in 2003 measured in kilowatt days of the withdrawn vessels using the regulated gear shall be divided by the effort expended by all vessels using that gear during 2003. The additional number of days at sea shall be then calculated by multiplying the ratio so obtained by the number of days that would have been allocated according to Table I. Any part of a day resulting from that calculation shall be rounded to the nearest whole day.
- 8.3. Points 8.1. and 8.2. shall not apply where a vessel has been replaced in accordance with point 3 or 6.4., or when the withdrawal has already been used in previous years to obtain additional days at sea.
- 8.4. A Member State wishing to benefit from the allocations referred to in point 8.1. shall submit a request to the Commission, by 15 June of the current management period, with reports in electronic format containing, for the gear grouping and special conditions as laid down in Table I, the details of the calculation based on: U.K.
- (a) lists of withdrawn vessels with their Union fishing fleet register number (CFR) and their engine power;
- (b) the fishing activity deployed by such vessels in 2003 calculated in days at sea according to the grouping of fishing gears and, if necessary, special conditions.
- 8.5. On the basis of such a request by a Member State the Commission may, by means of implementing acts, allocate that Member State a number of days additional to that referred to in point 5.1. for that Member State. Those implementing acts shall be adopted in accordance with the examination procedure referred to in Article 42(2).
- 8.6. During the current management period, a Member State may re-allocate those additional days at sea to all or part of the vessels remaining in fleet and qualified for the regulated gears. Additional days stemming from a withdrawn vessel that benefited from a special condition referred to in point 6.1.(a) or (b) may not be allocated to a vessel remaining active that does not benefit from a special condition.
- 8.7. When the Commission allocates additional days at sea due to a permanent cessation of fishing activities during the preceding management period, the maximum number of days per Member State and gear shown in Table I shall be adjusted accordingly for the current management period.
- 9. Allocation of additional days for enhanced scientific observer coverage U.K.

Status: Point in time view as at 01/10/2018.

Changes to legislation: There are currently no known outstanding effects for the Council Regulation (EU) 2018/120. (See end of Document for details)

- 9.1. Three additional days on which a vessel may be present within the area when carrying on board any regulated gear may be allocated to a Member State by the Commission on the basis of an enhanced programme of scientific observer coverage in partnership between scientists and the fishing industry. Such a programme shall focus in particular on levels of discarding and on catch composition and shall go beyond the requirements on data collection, as laid down in Council Regulation (EC) No 199/2008⁽³⁶⁾ and its implementing rules for national programmes.
- 9.2. Scientific observers shall be independent from the owner, the master of the vessel and any crew member.
- 9.3. A Member State wishing to benefit from the allocations referred to in point 9.1. shall submit a description of its enhanced scientific observer coverage programme to the Commission for approval.
- 9.4. On the basis of that description, and after consultation with STECF, the Commission may, by means of implementing acts, allocate the Member State concerned a number of days additional to that referred to in point 5.1. for that Member State and for the vessels, the area and gear concerned by the enhanced programme of scientific observers. Those implementing acts shall be adopted in accordance with the examination procedure referred to in Article 42(2).
- 9.5. If an enhanced scientific observer coverage programme submitted by a Member State has been approved by the Commission in the past and the Member State concerned wishes to continue its application without changes, it shall inform the Commission of the continuation of that programme four weeks before the beginning of the period for which the programme applies.

CHAPTER IV U.K.

Management

10. **General obligation U.K.**

Member States shall manage the maximum allowable effort in accordance with the conditions laid down in Article 8 of Regulation (EC) No 2166/2005 and Articles 26 to 35 of Regulation (EC) No 1224/2009.

- 11. **Management periods** U.K.
- 11.1. A Member State may divide the days present within the area set out in Table I into management periods of durations of one or more calendar months.
- 11.2. The number of days or hours for which a vessel may be present within the area during a management period shall be fixed by the Member State concerned.
- 11.3. Where a Member State authorises vessels flying its flag to be present within the area by hours, the Member State shall continue measuring the consumption of days as specified in point 10. Upon request by the Commission, the Member State shall demonstrate its precautionary measures taken to avoid an excessive consumption of days within the area due to a vessel terminating presences in the area before the end of a 24-hour period.

Status: Point in time view as at 01/10/2018.

Changes to legislation: There are currently no known outstanding effects for the Council Regulation (EU) 2018/120. (See end of Document for details)

CHAPTER V U.K.

Exchanges of fishing effort allocations

12. Transfer of days between fishing vessels flying the flag of a Member State U.K.

- 12.1. A Member State may permit any fishing vessel flying its flag to transfer days present within the area for which it has been authorised to another vessel flying its flag within the area, provided that the product of the days received by a vessel multiplied by its engine power in kilowatts (kilowatt days) is equal to or less than the product of the days transferred by the donor vessel and the engine power in kilowatts of that vessel. The engine power in kilowatts of the vessels shall be that recorded for each vessel in the Union fishing fleet register.
- 12.2. The total number of days present within the area transferred in accordance with point 12.1., multiplied by the engine power in kilowatts of the donor vessel, shall not be higher than the donor vessel's average annual days track record in the area as verified by the fishing logbook in the years specified in point 6.1.(a) multiplied by the engine power in kilowatts of that vessel.
- 12.3. The transfer of days as described in point 12.1. shall be permitted between vessels operating with any regulated gear and during the same management period.
- 12.4. The transfer of days is only permitted for vessels benefiting from an allocation of fishing days without special conditions.
- 12.5. On request from the Commission, Member States shall provide information on the transfers that have taken place. The format of spreadsheets for the collection and transmission of information referred to in this point may be established by the Commission, by means of implementing acts. Those implementing acts shall be adopted in accordance with the examination procedure referred to in Article 42(2).
- 13. Transfer of days between fishing vessels flying the flag of different Member States U.K.

Member States may permit the transfer of days present within the area for the same management period and within the area between any fishing vessels flying their flags provided that points 4.1. and 4.2. and 12 apply *mutatis mutandis*. Where Member States decide to authorise such a transfer, they shall notify the Commission, before the transfer takes place, of the details of the transfer, including the number of days to be transferred, the fishing effort and, where applicable, the fishing quotas relating thereto.

CHAPTER VI U.K.

Reporting obligations

14. **Fishing effort report** U.K.

Article 28 of Regulation (EC) No 1224/2009 shall apply to vessels falling under the scope of this Annex. The geographical area referred to in that Article shall be understood as the area specified in point 2 of this Annex.

15. Collection of relevant data U.K.

Member States shall collect on a quarterly basis the information about total fishing effort deployed within the area for towed gears and static gears, effort deployed by vessels using

Status: Point in time view as at 01/10/2018.

Changes to legislation: There are currently no known outstanding effects for the Council Regulation (EU) 2018/120. (See end of Document for details)

different types of gear in the area, and the engine power of those vessels in kilowatt days, on the basis of information used for the management of fishing days present within the area as set out in this Annex.

16. Communication of relevant data U.K.

Upon request from the Commission, Member States shall make available to the Commission a spreadsheet with data specified in point 15 in the format specified in Tables II and III by sending it to the appropriate electronic mailbox address, which shall be communicated to the Member States by the Commission. Member States shall, upon the Commission's request, send detailed information to the Commission on effort allocated and consumed covering all or parts of the current and the precedent management periods, using the data format specified in Tables IV and V.

TABLE II

Reporting format kW-day information by management period

Member State	Gear	Management period	Cumulative effort declaration	
(1)	(2)	(3)	(4)	

TABLE III

Data format kW-day information by management period

Data IC	vata format kw-day information by management period									
Name	e of field	Maximum number of characters/digits	Alignment ^a L(eft)/ R(ight)	Definition and comments						
(1)	Member State	3		Member State (Alpha-3 ISO code) in which the vessel is registered						
(2)	Gear	2		One of the following gear types: TR = trawls, Danish seines and similar gear ≥ 32 mm GN = gillnets ≥ 60 mm LL = bottom longlines						
(3)	Management period	4		One management period in the period from the 2006 management period to the current management period						

a Information relevant for transmission of data by fixed-length formatting.

Status: Point in time view as at 01/10/2018.

Changes to legislation: There are currently no known outstanding effects for the Council Regulation (EU) 2018/120. (See end of Document for details)

ef	umulative fort eclaration	7	R	Cumulative amount of fishing effort expressed in kilowatt days deployed from 1 February until 31 January of the relevant management period
----	---------------------------------	---	---	--

a Information relevant for transmission of data by fixed-length formatting.

TABLE IV

Reporting format for vessel-related information

Me Sta			rkfr ma	a kfb ig inag riod			ed	con ap	ecial nditi plyin notif ar(s)	on 1g fied		usi		ligib otifi		wit		pent otifie		Tra of day	nsfer s
				No 1	No 2	No 3	•••	No 1	No 2	No 3	•••	No 1	No 2	No 3	•••	No 1	No 2	No 3	•••		
(1)	(2)	(3)	(4)	(5)	(5)	(5)	(5)	(6)	(6)	(6)	(6)	(7)	(7)	(7)	(7)	(8)	(8)	(8)	(8)	(9)	

TABLE V

Data format for vessel-related information

Nam	e of field	Maximum number of characters/digits	Alignment ^a L(eft)/ R(ight)	Definition and comments
(1)	Member State	3		Member State (Alpha-3 ISO code) in which vessel is registered
(2)	CFR	12		Union fishing fleet register number (CFR) Unique identification number of a fishing vessel Member State (Alpha-3 ISO code) followed by an identifying series (9 characters). Where a series has fewer than 9 characters, additional zeros shall

a Information relevant for transmission of data by fixed-length formatting.

b Commission Implementing Regulation (EU) No 404/2011 of 8 April 2011 laying down detailed rules for the implementation of Council Regulation (EC) No 1224/2009 establishing a Community control system for ensuring compliance with the rules of the Common Fisheries Policy (OJ L 112, 30.4.2011, p. 1).

				be inserted on the left hand side		
(3)	External marking	14	L	Under Commission Implementing Regulation (EU) No 404/2011 ^b		
(4)	Length of management period	2	L	Length of the management period measured in months		
(5)	Gears notified	2	L	One of the following gear types: TR = trawls Danish seines and similar gear ≥ 32 mm GN = gillnets ≥ 60 mm LL = bottom longlines		
(6)	Special condition applying to notified gear(s)	2	L	Indication of which, if any, of the special condition referred to in point 6.1.(a) or (b) of Annex IIB that apply		
(7)	Days eligible using notified gear(s)	3	L	Number of days for which the vessel is eligible under Annex IIB for the choice of gears and length of management period notified		
(8)	Days spent with notified gear(s)	3	L	Number of days the vessel actually spent present within the area and using gear corresponding to gear notified during the notified management period		

a Information relevant for transmission of data by fixed-length formatting.

b Commission Implementing Regulation (EU) No 404/2011 of 8 April 2011 laying down detailed rules for the implementation of Council Regulation (EC) No 1224/2009 establishing a Community control system for ensuring compliance with the rules of the Common Fisheries Policy (OJ L 112, 30.4.2011, p. 1).

Status: Point in time view as at 01/10/2018.

Changes to legislation: There are currently no known outstanding effects for the Council Regulation (EU) 2018/120. (See end of Document for details)

(9)	Transfers of days	4	L	For days transferred indicate '– number of days transferred' and for days received indicate '+ number of days transferred'
				days transferred

- a Information relevant for transmission of data by fixed-length formatting.
- b Commission Implementing Regulation (EU) No 404/2011 of 8 April 2011 laying down detailed rules for the implementation of Council Regulation (EC) No 1224/2009 establishing a Community control system for ensuring compliance with the rules of the Common Fisheries Policy (OJ L 112, 30.4.2011, p. 1).

ANNEX IIC U.K.

FISHING EFFORT FOR VESSELS IN THE CONTEXT OF THE MANAGEMENT OF WESTERN CHANNEL SOLE STOCKS IN ICES DIVISION 7e

CHAPTER I U.K.

General provisions

- 1. Scope U.K.
- 1.1. This Annex shall apply to Union fishing vessels of 10 metres length overall or more carrying on board or deploying beam trawls of mesh size equal to or greater than 80 mm and static nets including gillnets, trammel-nets and tangle-nets with mesh size equal to or less than 220 mm in accordance with Regulation (EC) No 509/2007, and present in ICES division 7e.
- 1.2. Vessels fishing with static nets with mesh size equal to or larger than 120 mm and with track records of less than 300 kg live weight of sole per year during the three previous years, according to their fishing records, shall be exempt from the application of this Annex subject to the following conditions: U.K.
- (a) such vessels caught less than 300 kg live weight of sole during the 2017 management period;
- (b) such vessels do not tranship any fish at sea to another vessel;
- (c) by 31 July 2018 and 31 January 2019 each Member State concerned makes a report to the Commission on those vessels' catch records for sole in the three previous years as well as on catches of sole in 2018.

Where any of those conditions is not met, the vessels concerned shall cease to be exempt from the application of this Annex, with immediate effect.

2. **Definitions** U.K.

For the purposes of this Annex, the following definitions apply:

- (a) 'gear grouping' means the grouping consisting of the following two gear categories:
 - (i) beam trawls of mesh size equal to or greater than 80 mm, and

Changes to legislation: There are currently no known outstanding effects for the Council Regulation (EU) 2018/120. (See end of Document for details)

- (ii) static nets, including gillnets, trammel nets and tangle-nets, with mesh size equal to or less than 220 mm;
- (b) 'regulated gear' means any of the two gear categories belonging to the gear grouping;
- (c) 'area' means ICES division 7e;
- (d) 'current management period' means the period from 1 February 2018 to 31 January 2019.

3. Limitation in activity U.K.

Without prejudice to Article 29 of Regulation (EC) No 1224/2009, each Member State shall ensure that, when carrying on board any regulated gear, Union fishing vessels flying its flag and registered in the Union shall be present within the area for no more than the number of days set out in Chapter III of this Annex.

CHAPTER II U.K.

Authorisations

- 4. **Authorised vessels** U.K.
- 4.1 A Member State shall not authorise fishing with regulated gear in the area by any vessel flying its flag which has no record of such fishing activity in the area in the period from 2002 to 2017, excluding the record of fishing activities as a result of transfer of days between fishing vessels, unless it ensures that equivalent capacity, measured in kilowatts, is prevented from fishing in the area.
- However, a vessel with a track record of using a regulated gear may be authorised to use a different fishing gear, provided that the number of days allocated to this latter gear is greater than or equal to the number of days allocated to the regulated gear.
- 4.3 A vessel flying the flag of a Member State having no quotas in the area shall not be authorised to fish in the area with regulated gear, unless the vessel is allocated a quota after a transfer as permitted in accordance with Article 16(8) of Regulation (EU) No 1380/2013 and is allocated days at sea in accordance with point 10 or 11 of this Annex.

CHAPTER III U.K.

Number of days present within the area allocated to Union fishing vessels

5. **Maximum number of days** U.K.

During the current management period, the maximum number of days at sea for which a Member State may authorise a vessel flying its flag to be present within the area having carried on board any regulated gear is shown in Table I.

TABLE I

Maximum number of days a vessel may be present within the area by category of regulated gear per year

Regulated gear Maximum number of days

Status: Point in time view as at 01/10/2018.

Changes to legislation: There are currently no known outstanding effects for the Council Regulation (EU) 2018/120. (See end of Document for details)

Beam trawls of mesh size ≥	BE	176
80 mm	FR	188
	UK	222
Static nets with mesh size ≤	BE	176
220 mm	FR	191
	UK	176

6. Kilowatt day system U.K.

- 6.1. During the current management period, a Member State may manage its fishing effort allocations in accordance with a kilowatt days system. Through that system it may authorise any vessel concerned by any regulated gear as set out in Table I to be present within the area for a maximum number of days which is different from that set out in that Table, provided that the overall amount of kilowatt days corresponding to the regulated gear is respected.
- 6.2. This overall amount of kilowatt days shall be the sum of all individual fishing efforts allocated to the vessels flying the flag of that Member State and qualified for the regulated gear. Such individual fishing efforts shall be calculated in kilowatt days by multiplying the engine power of each vessel by the number of days at sea it would benefit from, according to Table I, if point 6.1. were not applied.
- 6.3. A Member State wishing to benefit from the system referred to in point 6.1. shall submit a request to the Commission, for the regulated gear as laid down in Table I, with reports in electronic format containing the details of the calculation based on: U.K.
- (a) the list of vessels authorised to fish by indicating their Union fishing fleet register number (CFR) and their engine power;
- (b) the number of days at sea for which each vessel would have initially been authorised to fish according to Table I and the number of days at sea which each vessel would benefit from in application of point 6.1.
- 6.4. On the basis of that request, the Commission shall assess whether the conditions referred to in point 6 are complied with and, where applicable, may authorise that Member State to benefit from the system referred to in point 6.1.

7. Allocation of additional days for permanent cessation of fishing activities U.K.

- 7.1. An additional number of days at sea on which a vessel may be authorised by its flag Member State to be present within the area when carrying on board any regulated gear may be allocated to a Member State by the Commission on the basis of permanent cessations of fishing activities that have taken place during the preceding management period either in accordance with Article 23 of Regulation (EC) No 1198/2006 or with Regulation (EC) No 744/2008. Permanent cessations resulting from any other circumstances may be considered by the Commission on a case-by-case basis, following a written and duly motivated request from the Member State concerned. Such written request shall identify the vessels concerned and confirm, for each of them, that they shall never return to fishing activities.
- 7.2. The effort expended in 2003 measured in kilowatt days of the withdrawn vessels using a given gear grouping shall be divided by the effort expended by all vessels using

Changes to legislation: There are currently no known outstanding effects for the Council Regulation (EU) 2018/120. (See end of Document for details)

that gear grouping during 2003. The additional number of days at sea shall be then calculated by multiplying the ratio so obtained by the number of days that would have been allocated according to Table I. Any part of a day resulting from that calculation shall be rounded to the nearest whole day.

- 7.3. Points 7.1.and 7.2. shall not apply where a vessel has been replaced in accordance with point 4.2., or when the withdrawal has already been used in previous years to obtain additional days at sea.
- 7.4. A Member State wishing to benefit from the allocations referred to in point 7.1. shall submit a request to the Commission, by 15 June of the current management period, with reports in electronic format containing for the gear grouping as laid down in Table I, the details of the calculation based on: U.K.
- (a) lists of withdrawn vessels with their Union fishing fleet register number (CFR) and their engine power;
- (b) the fishing activity deployed by such vessels in 2003 calculated in days at sea according to the grouping of fishing gears.
- 7.5. On the basis of such a request by a Member State the Commission may, by means of implementing acts, allocate that Member State a number of days additional to that referred to in point 5 for that Member State. Those implementing acts shall be adopted in accordance with the examination procedure referred to in Article 42(2).
- 7.6. During the current management period, a Member State may re-allocate those additional days at sea to all or part of the vessels remaining in fleet and qualified for the regulated gears.
- 7.7. When the Commission allocates additional days at sea due to a permanent cessation of fishing activities during the preceding management period the maximum number of days per Member State and gear shown in Table I shall be adjusted accordingly for the current management period.
- 8. Allocation of additional days for enhanced scientific observer coverage U.K.
- 8.1. Three additional days on which a vessel may be present within the area when carrying on board any regulated gear may be allocated between 1 February 2018 and 31 January 2019 to a Member State by the Commission on the basis of an enhanced programme of scientific observer coverage in partnership between scientists and the fishing industry. Such a programme shall focus in particular on levels of discarding and on catch composition and go beyond the requirements on data collection, as laid down in Regulation (EC) No 199/2008 and its implementing rules for national programmes.
- 8.2. Scientific observers shall be independent from the owner, the master of the fishing vessel and any crew member.
- 8.3. A Member State wishing to benefit from the allocations referred to in point 8.1. shall submit a description of its enhanced scientific observer coverage programme to the Commission for approval.
- 8.4. On the basis of that description, and after consultation with STECF, the Commission may, by means of implementing acts, allocate the Member State concerned a number of days additional to that referred to in point 5 for that Member State and for the vessels, the area and gear concerned by the enhanced programme of scientific observers. Those implementing acts shall be adopted in accordance with the examination procedure referred to in Article 42(2).

Status: Point in time view as at 01/10/2018.

Changes to legislation: There are currently no known outstanding effects for the Council Regulation (EU) 2018/120. (See end of Document for details)

8.5. If an enhanced scientific observer coverage programme submitted by a Member State has been approved by the Commission in the past and the Member State concerned wishes to continue its application without changes, it shall inform the Commission of the continuation of that programme four weeks before the beginning of the period for which the programme applies.

CHAPTER IV U.K.

Management

9. **General obligation** U.K.

Member States shall manage the maximum allowable effort in accordance with Articles 26 to 35 of Regulation (EC) No 1224/2009.

- 10. **Management periods U.K.**
- 10.1. A Member State may divide the days present within the area set out in Table I into management periods of durations of one or more calendar months.
- 10.2. The number of days or hours for which a vessel may be present within the area during a management period shall be fixed by the Member State concerned.
- 10.3. Where a Member State authorises vessels flying its flag to be present within the area by hours, the Member State shall continue measuring the consumption of days as specified in point 9. Upon request by the Commission, the Member State shall demonstrate its precautionary measures taken to avoid an excessive consumption of days within the area due to a vessel terminating presences in the area before the end of a 24-hour period.

CHAPTER V U.K.

Exchanges of fishing effort allocations

- 11. Transfer of days between fishing vessels flying the flag of a Member State U.K.
- 11.1. A Member State may permit any fishing vessel flying its flag to transfer days present within the area for which it has been authorised to another vessel flying its flag within the area, provided that the product of the days received by a vessel multiplied by its engine power in kilowatts (kilowatt days) is equal to or less than the product of the days transferred by the donor vessel and the engine power in kilowatts of that vessel. The engine power in kilowatts of the vessels shall be that recorded for each vessel in the Union fishing fleet register.
- 11.2. The total number of days present within the area transferred in accordance with point 11.1., multiplied by the engine power in kilowatts of the donor vessel, shall not be higher than the donor vessel's average annual days track record in the area as verified by the fishing logbook in the years 2001, 2002, 2003, 2004 and 2005 multiplied by the engine power in kilowatts of that vessel.
- 11.3. The transfer of days as described in point 11.1. shall be permitted between vessels operating with any regulated gear and during the same management period.

Status: Point in time view as at 01/10/2018.

Changes to legislation: There are currently no known outstanding effects for the Council Regulation (EU) 2018/120. (See end of Document for details)

11.4. On request from the Commission, Member States shall provide information on the transfers that have taken place. Formats of spreadsheet for the collection and transmission of information referred to in this point may be established by the Commission, by means of implementing acts. Those implementing acts shall be adopted in accordance with the examination procedure referred to in Article 42(2).

12. Transfer of days between fishing vessels flying the flag of different member states U.K.

Member States may permit transfer of days present within the area for the same management period and within the area between any fishing vessels flying their flags provided that points 4.2., 4.4., 5, 6 and 10 apply *mutatis mutandis*. Where Member States decide to authorise such a transfer, they shall notify the Commission before the transfer takes place, the details of the transfer, including the number of days to be transferred, the fishing effort and, where applicable, the fishing quotas relating thereto.

CHAPTER VI U.K.

Reporting obligations

13. **Fishing effort report** U.K.

Article 28 of Regulation (EC) No 1224/2009 shall apply to vessels falling under the scope of this Annex. The geographical area referred to in that Article shall be understood as the area specified in point 2 of this Annex.

14. Collection of relevant data U.K.

Member States shall collect on a quarterly basis the information about total fishing effort deployed within the area for towed gears and static gears, effort deployed by vessels using different types of gear in the area, and the engine power of those vessels in kilowatt days, on the basis of information used for the management of fishing days present within the area as set out in this Annex.

15. Communication of relevant data U.K.

Upon request from the Commission, Member States shall make available to the Commission a spreadsheet with data specified in point 14 in the format specified in Tables II and III by sending it to the appropriate electronic mailbox address, which shall be communicated to the Member States by the Commission. Member States shall, upon the Commission's request, send detailed information to the Commission on effort allocated and consumed covering all or parts of the 2016 and 2017 management periods, using the data format specified in Tables IV and V.

TABLE II

Reporting format kW-day information by management period

Member State	Gear	Management period	Cumulative effort declaration
(1)	(2)	(3)	(4)

TABLE III

Changes to legislation: There are currently no known outstanding effects for the Council Regulation (EU) 2018/120. (See end of Document for details)

Name	of field	Maximum number of characters/digits	Alignment ^a L(eft)/ R(ight)	Definition and comments
(1)	Member State	3		Member State (Alpha-3 ISO code) in which the vessel is registered
(2)	Gear	2		One of the following gear types: $BT = beam$ $trawls \ge 80$ mm $GN =$ $gillnet <$ 220 mm $TN =$ $trammel$ $net \text{ or}$ $entangling$ $net < 220$ mm
(3)	Management period	4		One year in the period from the 2006 management period to the current management period
(4)	Cumulative effort declaration	7	R	Cumulative amount of fishing effort expressed in kilowatt days deployed from 1 February until 31 January of the relevant management period

Information relevant for transmission of data by fixed-length formatting.

TABLE IV

Reporting format for vessel-related information

Mei Stat			rk óf ig		using notified no ment gear(s)			Days spent with notified gear(s)			Transfer of days					
			per	oNo 1	No 2	No 3	•••	No 1	No 2	No 3	•••	No 1	No 2	No 3	•••	
(1)	(2)	(3)	(4)	(5)	(5)	(5)	(5)	(6)	(6)	(6)	(6)	(7)	(7)	(7)	(7)	(8)

TABLE V

Data format for vessel-related information

Name	of field	Maximum number of characters/digits	Alignment ^a L(eft)/ R(ight)	Definition and comments		
(1)	Member State	3		Member State (Alpha-3 ISO code) in which vessel is registered		
(2)	CFR	12		Union fishing fleet register number (CFR) Unique identification number of a fishing vessel Member State (Alpha-3 ISO code) followed by an identifying series (9 characters). Where a series has fewer than 9 characters, additional zeros shall be inserted on the left hand side		
(3)	External marking	14	L	Under Implementing Regulation (EU) No 404/2011		
(4)	Length of management period	2	L	Length of the management period measured in months		
(5)	Gears notified	2	L	One of the following gear types: $BT = beam \\ trawls \ge 80 \\ mm \\ GN = \\ gillnet < \\ 220 \text{ mm} \\ TN = \\ trammel \\ net \text{ or } \\ entangling \\ net < 220 \\ mm$		
(6)	Special condition applying to notified gear(s)	3	L	Number of days for which the vessel is eligible under Annex IIC for the choice of gears and length of		

a Information relevant for transmission of data by fixed-length formatting.

Status: Point in time view as at 01/10/2018.

Changes to legislation: There are currently no known outstanding effects for the Council Regulation (EU) 2018/120. (See end of Document for details)

				management period notified
(7)	Days spent with notified gear(s)	3	L	Number of days the vessel actually spent present within the area and using a gear corresponding to gear notified during the notified management period
(8)	Transfers of days	4	L	For days transferred indicate '– number of days transferred' and for days received indicate '+ number of days transferred'

a Information relevant for transmission of data by fixed-length formatting.

ANNEX IID U.K.

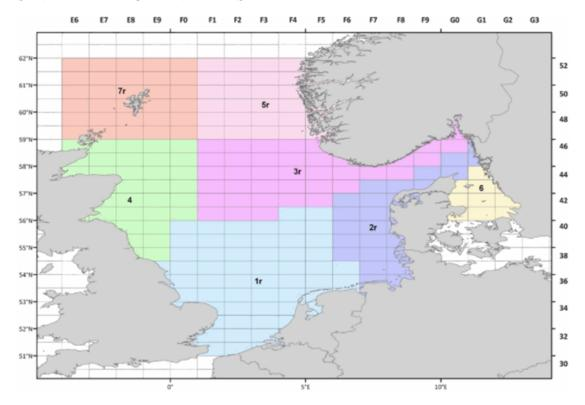
MANAGEMENT AREAS FOR SANDEEL IN ICES DIVISIONS 2a, 3a AND ICES SUBAREA 4

For the purposes of the management of the fishing opportunities of sandeel in ICES divisions 2a, 3a and ICES subarea 4 fixed in Annex IA, the management areas within which specific catch limits apply are defined as shown below and in the Appendix to this Annex:

Sandeel management area	ICES statistical rectangles
1r	31–33 E9–F4; 33 F5; 34–37 E9–F6; 38–40 F0–F5; 41 F4–F5
2r	35 F7–F8; 36 F7–F9; 37 F7–F8; 38-41 F6–F8; 42 F6–F9; 43 F7–F9; 44 F9–G0; 45 G0–G1; 46 G1
3r	41–46 F1–F3; 42–46 F4–F5; 43–46 F6; 44– 46 F7–F8; 45–46 F9; 46–47 G0; 47 G1 and 48 G0
4	38–40 E7–E9 and 41–46 E6–F0
5r	47–52 F1–F5
6	41–43 G0–G3; 44 G1
7r	47–52 E6–F0

Changes to legislation: There are currently no known outstanding effects for the Council Regulation (EU) 2018/120. (See end of Document for details)

Appendix 1 to Annex IID U.K. SANDEEL MANAGEMENT AREAS



ANNEX III U.K.

MAXIMUM NUMBER OF FISHING AUTHORISATIONS FOR UNION FISHING VESSELS FISHING IN THIRD-COUNTRY WATERS

Area of fishing			Allocation of ri sattibus isation Member Stat	Maximum number of vessels present at any time	
Norwegian	Herring,	77	DK	25	57
	north of 62° 00′ N		DE	5	
around Jan Mayen			FR	1	

- a Without prejudice to additional licences granted to Sweden by Norway in accordance with established practice.
- **b** Those figures are included in the figures for all trawl fisheries with vessels of not more than 180 feet in the zone between 12 and 21 miles from the Faroese baselines.
- c Those figures refer to the maximum number of vessels present at any time.
- **d** Those figures are included in the figures for 'Trawl fisheries outside 21 miles from the Faroese baselines'.
- e The allocation of fishing opportunities available to the Union in the zone of Svalbard is without prejudice to the rights and obligations deriving from the Treaty of Paris of 1920.

Status: Point in time view as at 01/10/2018.

			IE	8	
			NL	9	
			PL	1	
			SV	10	
			UK	18	
	Demersal	80	DE	16	50
	species, north of 62° 00′ N		IE	1	
	01 02 00 1		ES	20	
			FR	18	
			PT	9	
			UK	14	
			Unallocated	2	
	Mackerela	Not relevant	Not relevant		70
	Industrial	480	DK	450	150
	species, south of 62° 00′ N		UK	30	
Faroese	All trawl fisheries with vessels of not more	26	BE	0	13
waters			DE	4	
			FR	4	
	than 180 feet in the zone between 12 and 21 miles from the Faroese baselines		UK	18	
	Directed fisheries for cod and haddock with a minimum mesh of 135 mm, restricted to the area	8 ^b	Not relevant		4

- a Without prejudice to additional licences granted to Sweden by Norway in accordance with established practice.
- **b** Those figures are included in the figures for all trawl fisheries with vessels of not more than 180 feet in the zone between 12 and 21 miles from the Faroese baselines.
- c Those figures refer to the maximum number of vessels present at any time.
- **d** Those figures are included in the figures for 'Trawl fisheries outside 21 miles from the Faroese baselines'.
- e The allocation of fishing opportunities available to the Union in the zone of Svalbard is without prejudice to the rights and obligations deriving from the Treaty of Paris of 1920.

Status: Point in time view as at 01/10/2018.

south of 62° 28' N and east of 6° 30' W				
Trawl	70	BE	0	26
fisheries outside 21		DE	10	
miles from		FR	40	•
miles from the Faroese baseline. In the periods from 1 March to 31 May and from 1 October to 31 December, those vessels may operate in the area between 61° 20′ N and 62° 00′ N and between 12 and 21 miles from the baselines		UK	20	
Trawl	70	DE°	8	20 ^d
fisheries for blue ling with a minimum mesh of 100 mm in the area south of 61° 30′ N and west of 9° 00′ W and in the area between 7° 00′ W and 9° 00′ W south of 60° 30′ N and in the area southwest of a line between		FR°	12	

- a Without prejudice to additional licences granted to Sweden by Norway in accordance with established practice.
- **b** Those figures are included in the figures for all trawl fisheries with vessels of not more than 180 feet in the zone between 12 and 21 miles from the Faroese baselines.
- c Those figures refer to the maximum number of vessels present at any time.
- **d** Those figures are included in the figures for 'Trawl fisheries outside 21 miles from the Faroese baselines'.
- e The allocation of fishing opportunities available to the Union in the zone of Svalbard is without prejudice to the rights and obligations deriving from the Treaty of Paris of 1920.

Status: Point in time view as at 01/10/2018.

60° 30′ N, 7° 00′ W and 60° 00′ N, 6° 00′ W				
Directed trawl fisheries for saithe with a minimum mesh size of 120 mm and with the possibility to use roundstraps around the codend	70	Not relevant		22 ^d
Fisheries	34	DE	2	20
for blue whiting. The total number of fishing authorisations may be		DK	5	
		FR	4	
		NL	6	
		UK	7	
increased by four vessels		SE	1	
to form pairs, should the		ES	4	
Faroese		IE	4	
authorities introduce special rules of access to an area called 'main fishing area of blue whiting'		PT	1	
Line fisheries	10	UK	10	6
Mackerel	12	DK	1	12
		BE	0	
		DE	1	
		FR	1	

- a Without prejudice to additional licences granted to Sweden by Norway in accordance with established practice.
- **b** Those figures are included in the figures for all trawl fisheries with vessels of not more than 180 feet in the zone between 12 and 21 miles from the Faroese baselines.
- c Those figures refer to the maximum number of vessels present at any time.
- d Those figures are included in the figures for 'Trawl fisheries outside 21 miles from the Faroese baselines'.
- e The allocation of fishing opportunities available to the Union in the zone of Svalbard is without prejudice to the rights and obligations deriving from the Treaty of Paris of 1920.

Changes to legislation: There are currently no known outstanding effects for the Council Regulation (EU) 2018/120. (See end of Document for details)

			IE	2	
			NL	1	
			SE	1	
			UK	5	
	Herring,	20	DK	5	20
	north of 62° 00′ N		DE	2	
			IE	2	
			FR	1	
			NL	2	
			PL	1	
			SE	3	
			UK	4	
1, 2b ^e	Fishery for	20	EE	1	Not
	snow crab with pots		ES	1	applicable
			LV	11	
			LT	4	
			PL	3	

- a Without prejudice to additional licences granted to Sweden by Norway in accordance with established practice.
- **b** Those figures are included in the figures for all trawl fisheries with vessels of not more than 180 feet in the zone between 12 and 21 miles from the Faroese baselines.
- c Those figures refer to the maximum number of vessels present at any time.
- d Those figures are included in the figures for 'Trawl fisheries outside 21 miles from the Faroese baselines'.
- e The allocation of fishing opportunities available to the Union in the zone of Svalbard is without prejudice to the rights and obligations deriving from the Treaty of Paris of 1920.

ANNEX IV U.K.

ICCAT CONVENTION AREA (37)

1. Maximum number of Union bait boats and trolling boats authorised to fish actively for bluefin tuna between 8 kg/75 cm and 30 kg/115 cm in the Eastern Atlantic U.K.

Spain	60
France	37
Union	97

2. Maximum number of Union coastal artisanal fishing vessels authorised to fish actively for bluefin tuna between 8 kg/75 cm and 30 kg/115 cm in the Mediterranean U.K.

Status: Point in time view as at 01/10/2018.

Changes to legislation: There are currently no known outstanding effects for the Council Regulation (EU) 2018/120. (See end of Document for details)

Spain	119
France	118
Italy	30
Cyprus	20ª
Malta	54ª
Union	341

a This number may increase if a purse seine vessel is replaced by 10 longline vessels in accordance with footnote 4 or footnote 6 of table A in point 4 of this Annex.

3. Maximum number of Union fishing vessels authorised to fish actively for bluefin tuna between 8 kg/75 cm and 30 kg/115 cm in the Adriatic Sea for farming purposes U.K.

Croatia	16
Italy	12
Union	28

4. Maximum number and total capacity in gross tonnage of fishing vessels of each Member State that may be authorised to fish for, retain on board, tranship, transport, or land bluefin tuna in the eastern Atlantic and Mediterranean U.K.

[F2Number of fishing vesselsa							
	Cyprusb	Greecec	Croatia	Italy	France	Spain	Maltad
Purse Seiners	1	1	16	15	20	6	1
Longliner	\$20°	0	0	35	8	54	54
Baitboat	0	0	0	0	37	60	0
Handline	0	0	12	0	33 ^f	2	0
Trawler	0	0	0	0	57	0	0
Other artisanal ^g	0	52	0	0	118	545	0

a The numbers in this table may be further increased, provided that the international obligations of the Union are complied with.

- **b** One medium size purse seiner may be replaced by no more than 10 longline vessels or one small purse seiner and no more than three longline vessels.
- c One medium size purse seiner may be replaced by no more than 10 longline vessels or one small size purse seine vessel and three other artisanal vessels.
- **d** One medium size purse seiner may be replaced by no more than 10 longline vessels.
- e Polyvalent vessels, using multi-gear equipment.
- f Line vessels operating in the Atlantic
- **g** Polyvalent vessels, using multi-gear equipment (longline, handline, trolling line).]

Changes to legislation: There are currently no known outstanding effects for the Council Regulation (EU) 2018/120. (See end of Document for details)

TABLE B

Total capacity in gross tonnage							
	Cyprus	Croatia	Greece	Italy	France	Spain	Malta
Purse Seiners	To be established						
Longliners		To be established					
Baitboats	To be established						
Handlines	To be established						
Trawlers	To be established						
Other artisanal	To be established						

5. Maximum number of traps engaged in the eastern Atlantic and Mediterranean bluefin tuna fishery authorised by each Member State U.K.

Member State	Number of traps ^a
Spain	5
Italy	6
Portugal	3

a This number may be further increased, provided that the international obligations of the Union are complied with.

6. Maximum bluefin tuna farming capacity and fattening capacity for each Member State and maximum input of wild caught bluefin tuna that each Member State may allocate to its farms in the eastern Atlantic and Mediterranean U.K.

TABLE A

Maximum tuna farming capacity and fattening capacity			
	Number of farms	Capacity (in tonnes)	
Spain	14	11 852	
Italy	15	13 000	
Greece	2	2 100	
Cyprus	3	3 000	
Croatia	4	7 880	
Malta	8	12 300	

Status: Point in time view as at 01/10/2018.

Changes to legislation: There are currently no known outstanding effects for the Council Regulation (EU) 2018/120. (See end of Document for details)

$TABLE B^0$

Maximum input of wild caught bluefin tuna (in tonnes)			
Spain	5 855		
Italy	3 764		
Greece	785		
Cyprus	2 195		
Croatia	2 947		
Malta	8 768		
Portugal	500		

a The farming capacity of Portugal of 500 tonnes is covered by the unused capacity of the Union set out in table A.

7. The distribution between the Member States of the maximum number of fishing vessels flying the flag of a Member State authorised to fish for northern albacore as a target species in accordance with Article 12 of Regulation (EC) No 520/2007 shall be as follows: U.K.

Member State	Maximum number of vessels
Ireland	50
Spain	730
France	151
United Kingdom	12
Portugal	310

8. Maximum number of Union fishing vessels of at least 20 meters length that fish for bigeye tuna in the ICCAT Convention Area shall be as follows: U.K.

Member State	Maximum number of vessels with purse seines	Maximum number of vessels with longlines
Spain	23	190
France	11	_
Portugal	_	79
Union	34	269

Changes to legislation: There are currently no known outstanding effects for the Council Regulation (EU) 2018/120. (See end of Document for details)

ANNEX V U.K.

CCAMLR CONVENTION AREA

PART A U.K.

PROHIBITION OF DIRECTED FISHING IN CCAMLR CONVENTION AREA

Target species	Zone	Period of prohibition			
Sharks (all species)	Convention Area	From 1 January to 31 December 2018			
Notothenia rossii	FAO 48.1. Antarctic, in the Peninsula Area FAO 48.2. Antarctic, around the South Orkneys FAO 48.3. Antarctic, around South Georgia	From 1 January to 31 December 2018			
Finfish	FAO 48.1. Antarctic ^a FAO 48.2. Antarctic ^a	From 1 January to 31 December 2018			
Gobionotothen gibberifrons Chaenocephalus aceratus Pseudochaenichthys georgianus Lepidonotothen squamifrons Patagonotothen guntheri Electrona carlsbergi*	FAO 48.3.	From 1 January to 31 December 2018			
Dissostichus spp.	FAO 48.5. Antarctic	From 1 December 2017 to 30 November 2018			
Dissostichus spp.	FAO 88.3. Antarctic ^a FAO 58.5.1. Antarctic ^{ab} FAO 58.5.2. Antarctic east of 79° 20′ E and outside the EEZ to the west of 79° 20′ E ^a FAO 58.4.4. Antarctic ^{ab} FAO 58.6. Antarctic ^{ab} FAO 58.7. Antarctic ^a	From 1 January to 31 December 2018			
Lepidonotothen squamifrons	FAO 58.4.4. ^{ab}	From 1 January to 31 December 2018			
All species except Champsocephalus gunnari and Dissostichus eleginoides	FAO 58.5.2. Antarctic	From 1 December 2017 to 30 November 2018			
Dissostichus mawsoni	FAO 48.4. Antarctic ^a within the area bounded by latitudes	From 1 January to 31 December 2018			
a Except for scientific research purposes.					

b Excluding waters subject to national jurisdiction (EEZs).

Status: Point in time view as at 01/10/2018.

Changes to legislation: There are currently no known outstanding effects for the Council Regulation (EU) 2018/120. (See end of Document for details)

55° 30′ S and 57° 20′ S and by longitudes 25° 30′ W and 29° 30′ W

- a Except for scientific research purposes.
- **b** Excluding waters subject to national jurisdiction (EEZs).

PART B U.K.

TACs AND BY-CATCH LIMITS FOR EXPLORATORY FISHERIES IN THE CCAMLR CONVENTION AREA IN 2016/2017

Subarea/Regi Division		Season SSRU		Dissosti mawsor			By-catch catch limit (in tonnes)		imit (in
			SSRU	Limit	catch limit (in tonnes)		Skates and rays	Macrou spp.	r © ther species
58.4.1.	Whole Division	1 December	A, B, eD, F, H	0	545	5841-1	5	15	15
		2017 to 30 Nove	G	202		5841-2	5	16	16
		2017 to General Construction of the Constructi	58.4.1_1 58.4.			5841-3	9	30	30
						5841-4	1	3	3
					5841-5	2	7	7	
			(includin 58.4.1_5	,		5841-6	5	17	17
58.4.2.	Division De 20 30	Decembe	A, B, e€, D	0	42		2	7	7
		2017 to 30 November 2018 (included) 58.4.	E mber (includin 58.4.2_1	42 ng)					
58.4.3a.		1 5139 e4c 8 m be	l r		38		2	6	6

- a Including for 88.2 A and B outside the Ross Sea region marine protected area and north of 70° S.
- **b** Including 45 tonnes for Ross Sea survey.
- c Including for 88.2 A and B outside the Ross sea marine protected area.
- d Including for 88.2 A and B outside the Ross Sea region marine protected area and south of 70° S.
- e Including for 88.2 A within the Special Research Zone of the Ross Sea region marine protected area.
- f Excluding 88.2 A and B which are included in 88.1.
- g Overall limit with no more than 200 tonnes in each research block.

Status: Point in time view as at 01/10/2018.

Changes to legislation: There are currently no known outstanding effects for the Council Regulation (EU) 2018/120. (See end of Document for details)

		2017 to 30 Nove 2018	Not mbervant						
88.1.	Subarea Decem	Decembe	A, B, e€, G	591ª	3 157 ^{bc}	A, B, C, G ^a	30	96	30
		31 Augu	G, H, I, J, K	2 054 ^d		G, H, I, J, K ^d	104	317	104
			Special Research Zone of the Ross Sea Region marine protected area			Special Research Zone of the Ross Sea Region marine protected area ^e		72	23
		December 2017 to		419 ^g	619	C, D, E, F, G, H, I	10	32	32
		31 Augu 2018	st H	200					
		Ι	0						

- a Including for 88.2 A and B outside the Ross Sea region marine protected area and north of 70° S.
- **b** Including 45 tonnes for Ross Sea survey.
- c Including for 88.2 A and B outside the Ross sea marine protected area.
- d Including for 88.2 A and B outside the Ross Sea region marine protected area and south of 70° S.
- e Including for 88.2 A within the Special Research Zone of the Ross Sea region marine protected area.
- **f** Excluding 88.2 A and B which are included in 88.1.
- g Overall limit with no more than 200 tonnes in each research block.

Appendix to Annex V, Part B

LIST OF SMALL-SCALE RESEARCH UNITS (SSRUs)

Region	SSRU	Boundary line
48.6	A	From 50° S 20° W, due east to 1°30′ E, due south to 60° S, due west to 20° W, due north to 50° S.
	В	From 60° S 20° W, due east to 10° W, due south to coast, westward along coast to 20° W, due north to 60° S.
	С	From 60° S 10° W, due east to 0° longitude, due south to

		coast, westward along coast to 10° W, due north to 60° S.
	D	From 60° S 0° longitude, due east to 10° E, due south to coast, westward along coast to 0° longitude, due north to 60° S.
	E	From 60° S 10° E, due east to 20° E, due south to coast, westward along coast to 10° E, due north to 60° S.
	F	From 60° S 20° E, due east to 30° E, due south to coast, westward along coast to 20° E, due north to 60° S.
	G	From 50° S 1° 30′ E, due east to 30° E, due south to 60° S, due west to 1° 30′ E, due north to 50° S.
58.4.1	A	From 55° S 86° E, due east to 150° E, due south to 60° S, due west to 86° E, due north to 55° S.
	В	From 60° S 86° E, due east to 90° E, due south to coast, westward along coast to 80° E, due north to 64° S, due east to 86° E, due north to 60° S.
	С	From 60° S 90° E, due east to 100° E, due south to coast, westward along coast to 90° E, due north to 60° S.
	D	From 60° S 100° E, due east to 110° E, due south to coast, westward along coast to 100° E, due north to 60° S.
	Е	From 60° S 110° E, due east to 120° E, due south to coast, westward along coast to 110° E, due north to 60° S.
	F	From 60° S 120° E, due east to 130° E, due south to coast, westward along coast to 120° E, due north to 60° S.
	G	From 60° S 130° E, due east to 140° E, due south to coast,

		westward along coast to 130° E, due north to 60° S.		
	Н	From 60° S 140° E, due east to 150° E, due south to coast, westward along coast to 140° E, due north to 60° S.		
58.4.2	A	From 62° S 30° E, due east to 40° E, due south to coast, westward along coast to 30° E, due north to 62° S.		
	В	From 62° S 40° E, due east to 50° E, due south to coast, westward along coast to 40° E, due north to 62° S.		
	С	From 62° S 50° E, due east to 60° E, due south to coast, westward along coast to 50° E, due north to 62° S.		
	D	From 62° S 60° E, due east to 70° E, due south to coast, westward along coast to 60° E, due north to 62° S.		
	Е	From 62° S 70° E, due east to 73° 10′ E, due south to 64° S, due east to 80° E, due south to coast, westward along coast to 70° E, due north to 62° S.		
58.4.3a	A	Whole division, from 56° S 60° E, due east to 73°10′ E, due south to 62° S, due west to 60° E, due north to 56° S.		
58.4.3b	A	From 56° S 73° 10′ E, due east to 79° E, south to 59° S, due west to 73°10′ E, due north to 56° S.		
	В	From 60° S 73° 10′ E, due east to 86° E, south to 64° S, due west to 73°10′ E, due north to 60° S.		
	С	From 59° S 73° 10′ E, due east to 79° E, south to 60° S, due west to 73°10′ E, due north to 59° S.		
	D	From 59° S 79° E, due east to 86° E, south to 60° S, due		

		west to 79° E, due north to 59° S.
	Е	From 56° S 79° E, due east to 80° E, due north to 55° S, due east to 86° E, south to 59° S, due west to 79° E, due north to 56°S.
58.4.4	A	From 51° S 40° E, due east to 42° E, due south to 54° S, due west to 40° E, due north to 51° S.
	В	From 51° S 42° E, due east to 46° E, due south to 54° S, due west to 42° E, due north to 51° S.
	С	From 51° S 46° E, due east to 50° E, due south to 54° S, due west to 46° E, due north to 51° S.
	D	Whole division excluding SSRUs A, B, C, and with outer boundary from 50° S 30° E, due east to 60° E, due south to 62° S, due west to 30° E, due north to 50° S.
58.6	A	From 45° S 40° E, due east to 44° E, due south to 48° S, due west to 40° E, due north to 45° S.
	В	From 45° S 44° E, due east to 48° E, due south to 48° S, due west to 44° E, due north to 45° S.
	С	From 45° S 48° E, due east to 51° E, due south to 48° S, due west to 48° E, due north to 45° S.
	D	From 45° S 51° E, due east to 54° E, due south to 48° S, due west to 51° E, due north to 45° S.
58.7	A	From 45° S 37° E, due east to 40° E, due south to 48° S, due west to 37° E, due north to 45° S.
88.1	A	From 60° S 150° E, due east to 170° E, due south to 65° S,

	due west to 150° E, due north to 60° S.
В	From 60° S 170° E, due east to 179° E, due south to 66°40′ S, due west to 170° E, due north to 60° S.
С	From 60° S 179° E, due east to 170° W, due south to 70° S, due west to 178° W, due north to 66° 40′ S, due west to 179° E, due north to 60° S.
D	From 65° S 150° E, due east to 160° E, due south to coast, westward along coast to 150° E, due north to 65° S.
Е	From 65° S 160° E, due east to 170° E, due south to 68° 30′ S, due west to 160° E, due north to 65° S.
F	From 68° 30′ S 160° E, due east to 170° E, due south to coast, westward along coast to 160° E, due north to 68° 30′ S.
G	From 66° 40′ S 170° E, due east to 178° W, due south to 70° S, due west to 178° 50′ E, due south to 70° 50′ S, due west to 170° E, due north to 66°40′ S.
Н	From 70° 50′ S 170° E, due east to 178° 50′ E, due south to 73° S, due west to coast, northward along coast to 170° E, due north to 70° 50′ S.
I	From 70° S 178° 50′ E, due east to 170° W, due south to 73° S, due west to 178° 50′ E, due north to 70° S.
J	From 73° S at coast near 170° E, due east to 178° 50′ E, due south to 80° S, due west to 170° E, northward along coast to 73° S.
K	From 73° S 178° 50′ E, due east to 170° W, due south to

		76° S, due west to 178° 50′ E, due north to 73° S.
	L	From 76° S 178° 50′ E, due east to 170° W, due south to 80° S, due west to 178° 50′ E, due north to 76° S.
	M	From 73° S at coast near 169° 30′ E, due east to 170° E, due south to 80° S, due west to coast, northward along coast to 73° S.
88.2	A	From 60° S 170° W, due east to 160° W, due south to coast, westward along coast to 170° W, due north to 60° S.
	В	From 60° S 160° W, due east to 150° W, due south to coast, westward along coast to 160° W, due north to 60° S.
	С	From 70° 50′ S 150° W, due east to 140° W, due south to coast, westward along coast to 150° W, due north to 70° 50′ S.
	D	From 70° 50′ S 140° W, due east to 130° W, due south to coast, westward along coast to 140° W, due north to 70° 50′ S.
	Е	From 70° 50′ S 130° W, due east to 120° W, due south to coast, westward along coast to 130° W, due north to 70° 50′ S.
	F	From 70° 50′ S 120° W, due east to 110° W, due south to coast, westward along coast to 120° W, due north to 70° 50′ S.
	G	From 70°50′ S 110° W, due east to 105° W, due south to coast, westward along coast to 110° W, due north to 70° 50′ S.
	Н	From 65° S 150° W, due east to 105° W, due south to 70°

Status: Point in time view as at 01/10/2018.

Changes to legislation: There are currently no known outstanding effects for the Council Regulation (EU) 2018/120. (See end of Document for details)

		50' S, due west to 150° W, due north to 65° S.
	I	From 60° S 150° W, due east to 105° W, due south to 65° S, due west to 150° W, due north to 60° S.
88.3	A	From 60° S 105° W, due east to 95° W, due south to coast, westward along coast to 105° W, due north to 60° S.
	В	From 60° S 95° W, due east to 85° W, due south to coast, westward along coast to 95° W, due north to 60° S.
	С	From 60° S 85° W, due east to 75° W, due south to coast, westward along coast to 85° W, due north to 60° S.
	D	From 60° S 75° W, due east to 70° W, due south to coast, westward along coast to 75° W, due north to 60° S.

PART C ANNEX 21-03/ANOTIFICATION OF INTENT TO PARTICIPATE IN A FISHERY FOR EUPHAUSIA SUPERBAGeneral information

1/	am	her.	
IVI	-111	nei	

Fishing season: ...

Name of vessel: ...

Expected level of catch (tonne): ...

Vessel's daily processing capacity (tonnes in green weight): ... Intended fishing subareas and divisions

This conservation measure applies to notifications of intentions to fish for krill in Subareas 48.1, 48.2, 48.3 and 48.4 and Divisions 58.4.1 and 58.4.2. Intentions to fish for krill in other subareas and divisions must be notified under Conservation Measure 21-02.

Subarea/Division	Tick the appropriate boxes
48.1	
48.2	
48.3	
48.4	
58.4.1	

Status: Point in time view as at 01/10/2018.

Changes to legislation: There are currently no known outstanding effects for the Council Regulation (EU) 2018/120. (See end of Document for details)

58.4.2			
Fishing technique:		Tick	the appropriate boxes
			Conventional trawl
			Continuous fishing system
			Pumping to clear codend
			Other method: Please special
Product type	es and methods for dire	ect estimation	of green weight of krill caught
Product ty	ype	gree	hod for direct estimation of n weight of krill caught, where vant (refer to Annex 21-03/B) ^a
Whole froz	zen		,
Boiled			
Meal			
Oil			
OII			
	uct, please specify		
Other prod	uct, please specify hod is not listed in Annex 21-0	3/B, then please de	scribe in detail
Other prod a If the met	hod is not listed in Annex 21-0	3/B, then please de	scribe in detail
Other prod	ration Net 1	Net 2	Other net(s)
Other prod a If the met Net configu Net	ration Net 1	-	
Other prod a If the met Net configu Net measuren Net opening	ration Net 1	-	
Other prod a If the met Net configu Net measuren Net opening (mouth) Maximum vertical opening	ration Net 1	-	

Inside measurement of stretched mesh based on the procedure in Conservation Measure 22-01.

Status: Point in time view as at 01/10/2018.

Changes to legislation: There are currently no known outstanding effects for the Council Regulation (EU) 2018/120. (See end of Document for details)

Mouth area (m ²)						
Panel average mesh size ^c (mm)	Outer ^b	Inner ^b	Outer ^b	Inner ^b	Outer ^b	Inner ^b
1st panel						
2nd panel						
3rd panel						
Final panel (Codend)						

- a Expected in operational conditions.
- **b** Size of outer mesh, and inner mesh where a liner is used.
- c Inside measurement of stretched mesh based on the procedure in Conservation Measure 22-01.

Net diagram(s): ...

For each net used, or any change in net configuration, refer to the relevant net diagram in the CCAMLR fishing gear library if available (www.ccamlr.org/node/74407), or submit a detailed diagram and description to the forthcoming meeting of WG-EMM. Net diagrams must include:

- 1. Length and width of each trawl panel (in sufficient detail to allow calculation of the angle of each panel with respect to water flow.)
- 2. Mesh size (inside measurement of stretched mesh based on the procedure in Conservation Measure 22-01), shape (e.g. diamond shape) and material (e.g. polypropylene).
- 3. Mesh construction (e.g. knotted, fused).
- 4. Details of streamers used inside the trawl (design, location on panels, indicate 'nil' if streamers are not in use); streamers prevent krill fouling the mesh or escaping.

Marine mammal exclusion device

Device diagram(s): ...

For each type of device used, or any change in device configuration, refer to the relevant diagram in the CCAMLR fishing gear library if available (www.ccamlr.org/node/74407), or submit a detailed diagram and description to the forthcoming meeting of WG-EMM.

Collection of acoustic data

Provide information on the echosounders and sonars used by the vessel.

Status: Point in time view as at 01/10/2018.

Changes to legislation: There are currently no known outstanding effects for the Council Regulation (EU) 2018/120. (See end of Document for details)

Type (e.g. echosounder, sonar)		
Manufacturer		
Model		
Transducer frequencies (kHz)		

Collection of acoustic data (detailed description): ...

Outline steps which will be taken to collect acoustic data to provide information on the distribution and abundance of *Euphausia superba* and other pelagic species such as *myctophiids* and *salps* (SC-CAMLR-XXX, paragraph 2.10)

ANNEX 21-03/B

GUIDELINES FOR ESTIMATING THE GREEN WEIGHT OF KRILL CAUGHT

Method	Equation	Parameter			
	(kg)	Description	Type	Estimation method	Unit
Holding tank volume	W * L * H * ρ * 1 000	W = tank width	Constant	Measure at the start of fishing	m
		L = tank length	Constant	Measure at the start of fishing	m
		ρ = volume- to-mass conversion factor	Variable	Volume- to-mass conversion	kg/litre
		H = depth of krill in tank	Haul-specific	Direct observation	m
Flow meter ^a	V * F _{krill} * ρ	V = volume of krill and water combined	Haul ^a -specific	Direct observation	litre
		F _{krill} = fraction of krill in the sample	Haul ^a -specific	Flow meter volume correction	_
		ρ = volume- to-mass conversion factor	Variable	Volume- to-mass conversion	kg/litre

a Individual haul when using a conventional trawl, or integrated over a six-hour period when using the continuous fishing system.

b Individual haul when using a conventional trawl, or a two-hour period when using the continuous fishing system.

Flow meter ^b	(V * ρ) – M	V = volume of krill paste	Haul ^a -specific	Direct observation	litre
		M = amount of water added to the process, converted to mass	Haul ^a -specific	Direct observation	kg
		ρ = density of krill paste	Variable	Direct observation	kg/litre
Flow scale	M * (1 – F)	M = mass of krill and water combined	Haul ^b -specific	Direct observation	kg
		F = fraction of water in the sample	Variable	Flow scale mass correction	_
Plate tray	(M – M _{tray}) *	M _{tray} = mass of empty tray	Constant	Direct observation prior to fishing	kg
		M = mean mass of krill and tray combined	Variable	Direct observation, prior to freezing with water drained	kg
		N = number of trays	Haul-specific	Direct observation	_
Meal conversion	M _{meal} * MCF	M _{meal} = mass of meal produced	Haul-specific	Direct observation	kg
		MCF = meal conversion factor	Variable	Meal to whole krill conversion	_
Codend volume	W * H * L * ρ * π/4 * 1 000	W = codend width	Constant	Measure at the start of fishing	m
		H = codend height	Constant	Measure at the start of fishing	m
		ρ = volume- to-mass	Variable	Volume- to-mass conversion	kg/litre

a Individual haul when using a conventional trawl, or integrated over a six-hour period when using the continuous fishing system.

b Individual haul when using a conventional trawl, or a two-hour period when using the continuous fishing system.

Status: Point in time view as at 01/10/2018.

Changes to legislation: There are currently no known outstanding effects for the Council Regulation (EU) 2018/120. (See end of Document for details)

		conversion factor			
		L = codend length	Haul-specific	Direct observation	m
Other	Please specify				

a Individual haul when using a conventional trawl, or integrated over a six-hour period when using the continuous fishing system.

Observation steps and frequency

Measure the width and length of the holding tank (if the tank is not rectangular in shape, then additional measurements may be required; precision ± 0,05 m) Estimate the volume-to-mass conversion derived from the drained mass of krill in a		
known volume (e.g. 10 litres) taken from the holding tank		
Measure the depth of krill in the tank (if krill are held in the tank between hauls, then measure the difference in depth; precision \pm 0,1 m)		
Estimate the green weight of krill caught (using equation)		
Ensure that the flow meter is measuring whole krill (i.e. prior to processing)		
Estimate the volume-to-mass conversion (ρ) derived from the drained mass of krill in a known volume (e.g. 10 litres) taken from the flow meter		
Obtain a sample from the flow meter and:		
measure the volume (e.g. 10 litres) of krill and water combined		
estimate the flow meter volume correction derived from the drained volume of krill		
Estimate the green weight of krill caught (using equation)		

Flow meter^b

b Individual haul when using a conventional trawl, or a two-hour period when using the continuous fishing system.

a A new period will commence when the vessel moves to a new subarea or division.

b Individual haul when using a conventional trawl, or integrated over a six-hour period when using the continuous fishing system.

Status: Point in time view as at 01/10/2018.

Prior to fishing	Ensure that both flow meters (one for the krill product and one for the water added) are calibrated (i.e. show the same, correct reading)
Every week ^a	Estimate the density (ρ) of the krill product (ground krill paste) by measuring the mass of a known volume of krill product (e.g. 10 litres) taken from the corresponding flow meter
Every haul ^b	Read both flow meters, and calculate the total volumes of the krill product (ground krill paste) and that of the water added; density of the water is assumed to be 1 kg/litre
	Estimate the green weight of krill caught (using equation)
Flow scale	
Prior to fishing	Ensure that the flow scale is measuring whole krill (i.e. prior to processing)
Every haul ^b	Obtain a sample from the flow scale and:
	measure the mass of krill and water combined
	estimate the flow scale mass correction derived from the drained mass of krill
	Estimate the green weight of krill caught (using equation)
Plate tray	
Prior to fishing	Measure the mass of the tray (if trays vary in design, then measure the mass of each type; precision ± 0.1 kg)
Every haul	Measure the mass of krill and tray combined (precision ± 0.1 kg)
	Count the number of trays used (if trays vary in design, then count the number of trays of each type)
	Estimate the green weight of krill caught (using equation)
Meal conversion	1
Every month ^a	Estimate the meal to whole krill conversion by processing 1 000 to 5 000 kg (drained mass) of whole krill
Every haul	Measure the mass of meal produced
a A new period will commence when the ves	ssel moves to a new subarea or division.

a A new period will commence when the vessel moves to a new subarea or division.

b Individual haul when using a conventional trawl, or integrated over a six-hour period when using the continuous fishing system.

Status: Point in time view as at 01/10/2018.

Changes to legislation: There are currently no known outstanding effects for the Council Regulation (EU) 2018/120. (See end of Document for details)

	Estimate the green weight of krill caught (using equation)	
Codend volume		
At the start of fishing	Measure the width and height of the codend (precision ± 0.1 m)	
Every month ^a	Estimate the volume-to-mass conversion derived from the drained mass of krill in a known volume (e.g. 10 litres) taken from the codend	
Every haul	Measure the length of codend containing kril (precision ± 0.1 m)	
	Estimate the green weight of krill caught (using equation)	
a A new period will commence when the vessel moves to a new subarea or division.		
b Individual haul when using a conventional trawl, or integ system.	rated over a six-hour period when using the continuous fishing	

ANNEX VI U.K.

IOTC AREA OF COMPETENCE

1. Maximum number of Union fishing vessels authorised to fish for tropical tunas in the IOTC Area of Competence U.K.

Member State	Maximum number of vessels	Capacity (gross tonnage)
Spain	22	61 364
France	27	45 383
Portugal	5	1 627
Italy	1	2 137
Union	55	110 511

2. Maximum number of Union fishing vessels authorised to fish for swordfish and albacore in the IOTC Area of Competence U.K.

Member State	Maximum number of vessels	Capacity (gross tonnage)
Spain	27	11 590
France	41ª	7 882
Portugal	15	6 925

a This figure does not include vessels registered in Mayotte; it may be increased in the future in accordance with Mayotte's fleet development plan.

Status: Point in time view as at 01/10/2018.

Changes to legislation: There are currently no known outstanding effects for the Council Regulation (EU) 2018/120. (See end of Document for details)

United Kingdom	4	1 400
Union	87	27 797

a This figure does not include vessels registered in Mayotte; it may be increased in the future in accordance with Mayotte's fleet development plan.

- 3. The vessels referred to in point 1 shall also be authorised to fish for swordfish and albacore in the IOTC Area of Competence.
- 4. The vessels referred to in point 2 shall also be authorised to fish for tropical tunas in the IOTC Area of Competence.

ANNEX VII U.K.

WCPFC CONVENTION AREA

Maximum number of Union fishing vessels authorised to fish for swordfish in areas south of 20° S of the WCPFC Convention Area

Spain	14
Union	14

ANNEX VIII U.K.

QUANTITATIVE LIMITATIONS OF FISHING AUTHORISATIONS FOR THIRD-COUNTRY VESSELS FISHING IN UNION WATERS

Flag State	Fishery	Number of fishing authorisations	Maximum number of vessels present at any time
Norway	Herring, north of 62° 00′ N	To be established	To be established
Faroe Islands	Mackerel, 6a (north of 56° 30' N), 2a, 4a (north of 59° N) Horse mackerel, 4, 6a (north of 56° 30' N), 7e, 7f, 7h	14	14
	Herring, north of 62° 00′ N	20	To be established

a To issue those fishing authorisations, proof must be produced that a valid contract exists between the ship owner applying for the fishing authorisation and a processing undertaking situated in the Department of French Guiana, and that it includes an obligation to land at least 75 % of all snapper catches from the vessel concerned in that department so that they may be processed in that undertaking's plant. Such a contract must be endorsed by the French authorities, which shall ensure that it is consistent both with the actual capacity of the contracting processing undertaking and with the objectives for the development of the Guianese economy. A copy of the duly endorsed contract shall be appended to the fishing authorisation application. Where such an endorsement is refused, the French authorities shall give notification of this refusal and state their reasons for it to the party concerned and to the Commission.

Status: Point in time view as at 01/10/2018.

	Herring, 3a	4	4
Industrial fishing for Norway pout, 4, 6a (north of 56° 30' N) (including unavoidable bycatches of blue whiting)	14	14	
	Ling and tusk	20	10
	Blue whiting, 2, 4a, 5, 6a (north of 56° 30′ N), 6b, 7 (west of 12° 00′ W)	20	20
	Blue ling	16	16
Venezuela ^a	Snappers (French Guiana waters)	45	45

a To issue those fishing authorisations, proof must be produced that a valid contract exists between the ship owner applying for the fishing authorisation and a processing undertaking situated in the Department of French Guiana, and that it includes an obligation to land at least 75 % of all snapper catches from the vessel concerned in that department so that they may be processed in that undertaking's plant. Such a contract must be endorsed by the French authorities, which shall ensure that it is consistent both with the actual capacity of the contracting processing undertaking and with the objectives for the development of the Guianese economy. A copy of the duly endorsed contract shall be appended to the fishing authorisation application. Where such an endorsement is refused, the French authorities shall give notification of this refusal and state their reasons for it to the party concerned and to the Commission.

- (1) Regulation (EU) No 1380/2013 of the European Parliament and of the Council of 11 December 2013 on the Common Fisheries Policy, amending Council Regulations (EC) No 1954/2003 and (EC) No 1224/2009 and repealing Council Regulations (EC) No 2371/2002 and (EC) No 639/2004 and Council Decision 2004/585/EC (OJ L 354, 28.12.2013, p. 22).
- (2) Council Regulation (EC) No 509/2007 of 7 May 2007 establishing a multi-annual plan for the sustainable exploitation of the stock of sole in the Western Channel (OJ L 122, 11.5.2007, p. 7).
- (3) Council Regulation (EC) No 676/2007 of 11 June 2007 establishing a multiannual plan for fisheries exploiting stocks of place and sole in the North Sea (OJ L 157, 19.6.2007, p. 1).
- (4) Regulation (EU) 2016/1627 of the European Parliament and of the Council of 14 September 2016 on a multiannual recovery plan for bluefin tuna in the eastern Atlantic and the Mediterranean, and repealing Council Regulation (EC) No 302/2009 (OJ L 252, 16.9.2016, p. 1).
- (5) Council Regulation (EC) No 2166/2005 of 20 December 2005 establishing measures for the recovery of the Southern hake and Norway lobster stocks in the Cantabrian Sea and Western Iberian peninsula and amending Regulation (EC) No 850/98 for the conservation of fishery resources through technical measures for the protection of juveniles of marine organisms (OJ L 345, 28.12.2005, p. 5).
- (6) Council Regulation (EC) No 1300/2008 of 18 December 2008 establishing a multi-annual plan for the stock of herring distributed to the west of Scotland and the fisheries exploiting that stock (OJ L 344, 20.12.2008, p. 6).
- (7) Council Regulation (EC) No 847/96 of 6 May 1996 introducing additional conditions for year-to-year management of TACs and quotas (OJ L 115, 9.5.1996, p. 3).
- (8) Council Regulation (EC) No 1224/2009 of 20 November 2009 establishing a Union control system for ensuring compliance with the rules of the common fisheries policy, amending Regulations (EC) No 847/96, (EC) No 2371/2002, (EC) No 811/2004, (EC) No 768/2005, (EC) No 2115/2005, (EC) No 2166/2005, (EC) No 388/2006, (EC) No 509/2007, (EC) No 676/2007, (EC) No 1098/2007, (EC) No 1300/2008, (EC) No 1342/2008 and repealing Regulations (EEC) No 2847/93, (EC) No 1627/94 and (EC) No 1966/2006 (OJ L 343, 22.12.2009, p. 1).
- (9) Agreement on fisheries between the European Economic Community and the Kingdom of Norway (OJ L 226, 29.8.1980, p. 48).
- (10) Agreement on fisheries between the European Economic Community, of the one part, and the Government of Denmark and the Home Government of the Faeroe Islands, of the other part (OJ L 226, 29.8.1980, p. 12).
- (11) Fisheries Partnership Agreement between the European Community on the one hand, and the Government of Denmark and the Home Rule Government of Greenland, on the other hand (OJ L 172, 30.6.2007, p. 4) and Protocol setting out the fishing opportunities and financial contribution provided for in that Agreement (OJ L 293, 23.10.2012, p. 5).
- (12) OJ L 6, 10.1.2012, p. 9.
- (13) Regulation (EU) No 182/2011 of the European Parliament and of the Council of 16 February 2011 laying down the rules and general principles concerning mechanisms for control by Member States of the Commission's exercise of implementing powers (OJ L 55, 28.2.2011, p. 13).
- (14) Council Regulation (EU) 2017/127 of 20 January 2017 fixing for 2017 the fishing opportunities for certain fish stocks and groups of fish stocks, applicable in Union waters and, for Union fishing vessels, in certain non-Union waters (OJ L 24, 28.1.2017, p. 1).
- (15) Commission Regulation (EC) No 517/2008 of 10 June 2008 laying down detailed rules for the implementation of Council Regulation (EC) No 850/98 as regards the determination of the mesh size and assessing the thickness of twine of fishing nets (OJ L 151, 11.6.2008, p. 5).
- (16) Regulation (EC) No 218/2009 of the European Parliament and of the Council of 11 March 2009 on the submission of nominal catch statistics by Member States fishing in the north-east Atlantic (OJ L 87, 31.3.2009, p. 70).
- (17) Regulation (EC) No 216/2009 of the European Parliament and of the Council of 11 March 2009 on the submission of nominal catch statistics by Member States fishing in certain areas other than those of the North Atlantic (OJ L 87, 31.3.2009, p. 1).

- (18) Regulation (EC) No 217/2009 of the European Parliament and of the Council of 11 March 2009 on the submission of catch and activity statistics by Member States fishing in the north-west Atlantic (OJ L 87, 31.3.2009, p. 42).
- (19) Concluded by Council Decision 2002/738/EC of 22 July 2002 on the conclusion by the European Community of the Convention on the Conservation and Management of Fishery Resources in the South-East Atlantic Ocean (OJ L 234, 31.8.2002, p. 39).
- (20) The Union acceded by Council Decision 86/238/EEC of 9 June 1986 on the accession of the Community to the International Convention for the Conservation of Atlantic Tunas, as amended by the Protocol annexed to the Final Act of the Conference of Plenipotentiaries of the States Parties to the Convention signed in Paris on 10 July 1984 (OJ L 162, 18.6.1986, p. 33).
- (21) Council Regulation (EC) No 601/2004 of 22 March 2004 laying down certain control measures applicable to fishing activities in the area covered by the Convention on the conservation of Antarctic marine living resources and repealing Regulations (EEC) No 3943/90, (EC) No 66/98 and (EC) No 1721/1999 (OJ L 97, 1.4.2004, p. 16).
- (22) Concluded by Council Decision 2006/539/EC of 22 May 2006 on the conclusion, on behalf of the European Community of the Convention for the Strengthening of the Inter-American Tropical Tuna Commission established by the 1949 Convention between the United States of America and the Republic of Costa Rica (OJ L 224, 16.8.2006, p. 22).
- (23) The Union acceded by Council Decision 95/399/EC of 18 September 1995 on the accession of the Community to the Agreement for the establishment of the Indian Ocean Tuna Commission (OJ L 236, 5.10.1995, p. 24).
- (24) The Union acceded by Council Decision 2012/130/EU of 3 October 2011 on the approval, on behalf of the European Union, of the Convention on the Conservation and Management of High Seas Fishery Resources in the South Pacific Ocean (OJ L 67, 6.3.2012, p. 1).
- (25) The Union acceded by Council Decision 2005/75/EC of 26 April 2004 on the accession of the Community to the Convention on the Conservation and Management of Highly Migratory Fish Stocks in the Western and Central Pacific Ocean (OJ L 32, 4.2.2005, p. 1).
- (26) Regulation (EU) No 1343/2011 of the European Parliament and of the Council of 13 December 2011 on certain provisions for fishing in the GFCM (General Fisheries Commission for the Mediterranean) Agreement area and amending Council Regulation (EC) No 1967/2006 concerning management measures for the sustainable exploitation of fishery resources in the Mediterranean Sea (OJ L 347, 30.12.2011, p. 44).
- (27) Council Regulation (EC) No 1006/2008 of 29 September 2008 concerning authorisations for fishing activities of Community fishing vessels outside Community waters and the access of third-country vessels to Community waters, amending Regulations (EEC) No 2847/93 and (EC) No 1627/94 and repealing Regulation (EC) No 3317/94 (OJ L 286, 29.10.2008, p. 33).
- (28) All types of demersal trawls, including OTB, OTT, PTB, TBB, TBN, TBS, TB.
- (29) All types of seines, including SSC, SDN, SPR, SV, SB, SX.
- (30) All long lines or pole and line or rod and line fisheries, including LHP, LHM, LLD, LL, LTL, LX and LLS.
- (31) All fixed gillnets and traps, including GTR, GNS, FYK, FPN and FIX.
- (32) Council Regulation (EC) No 1224/2009 of 20 November 2009 establishing a Union control system for ensuring compliance with the rules of the common fisheries policy, amending Regulations (EC) No 847/96, (EC) No 2371/2002, (EC) No 811/2004, (EC) No 768/2005, (EC) No 2115/2005, (EC) No 2166/2005, (EC) No 388/2006, (EC) No 509/2007, (EC) No 676/2007, (EC) No 1098/2007, (EC) No 1300/2008, (EC) No 1342/2008 and repealing Regulations (EEC) No 2847/93, (EC) No 1627/94 and (EC) No 1966/2006 (OJ L 343, 22.12.2009, p. 1).
- (33) Council Regulation (EC) No 1342/2008 of 18 December 2008 establishing a long-term plan for cod stocks and the fisheries exploiting those stocks and repealing Regulation (EC) No 423/2004 (OJ L 348, 24.12.2008, p. 20).
- (34) Council Regulation (EC) No 1198/2006 of 27 July 2006 on the European Fisheries Fund (OJ L 223, 15.8.2006, p. 1).

Status: Point in time view as at 01/10/2018.

Changes to legislation: There are currently no known outstanding effects for

(35) Council Regulation (EC) No 744/2008 of 24 July 2008 instituting a temporary specific action aiming to promote the restructuring of the European Community fishing fleets affected by the economic crisis (OJ L 202, 31.7.2008, p. 1).

the Council Regulation (EU) 2018/120. (See end of Document for details)

- (36) Council Regulation (EC) No 199/2008 of 25 February 2008 concerning the establishment of a Community framework for the collection, management and use of data in the fisheries sector and support for scientific advice regarding the Common Fisheries Policy (OJ L 60, 5.3.2008, p. 1).
- (37) The numbers shown in sections 1, 2 and 3 may decrease in order to comply with international obligations of the Union.

Status:

Point in time view as at 01/10/2018.

Changes to legislation:

There are currently no known outstanding effects for the Council Regulation (EU) 2018/120.