#### THE SCHEDULE

# SANDWELL METROPOLITAN BOROUGH COUNCILTHE BOROUGH COUNCIL OF SANDWELL (BLACK COUNTRY SPINE ROAD) (BALLS HILL BRANCH/RIDGACRE BRANCH CANAL BRIDGES) SCHEME 1992

The Borough Council of Sandwell (hereinafter referred to as "The Council") make this scheme in exercise of their powers under sections 106(3) and 108(4) of the Highways Act 1980 and all other enabling powers:—

- 1. The Council are authorised to construct over the navigable waters of the Balls Hill Branch and Ridgacre Branch Canals the bridges specified in the schedule to the scheme as part of the highway to be known as The Black Country Spine Road which they are proposing to construct between Holyhead Road roundabout, Wednesbury and Carters Green, West Bromwich in the said Borough.
- **2.** The Council are also authorised in connection with the construction of the said bridges to divert part of the navigable watercourse specified in the said schedule and the towing path adjacent to that part in the manner shown in that schedule.
- **3.** This Scheme may be cited as the Borough Council of Sandwell (Black Country Spine Road) Balls Hill Branch/Ridgacre Branch Canal Bridges) Scheme 1992.

#### **SCHEDULE**

### LOCATION

The two bridges will span the Balls Hill Branch Canal and The Ridgacre Branch Canal at the intersection of the said canals approximately 200 metres north east of Great Bridge Street Canal at Swan Village, West Bromwich in the Borough of Sandwell.

## **DIMENSIONS**

Span	— The minimum clear span of the bridge will be 14 metres and the minimum clear gap between bridges will be 5 metres
Waterway	— he minimum width of waterway will be 10 metres and a 2.5 metres towpath will be provided on the north western side with a 1.5 metres maintenance strip on the south eastern side
Headroom	— The minimum headroom under each bridge provided over the 10 metre width of waterway will be 2.6 metres above the British Waterways Board design level of 137.92 metres above ordnance datum

DIVERSION OF WATERCOURSE AND TOWPATH

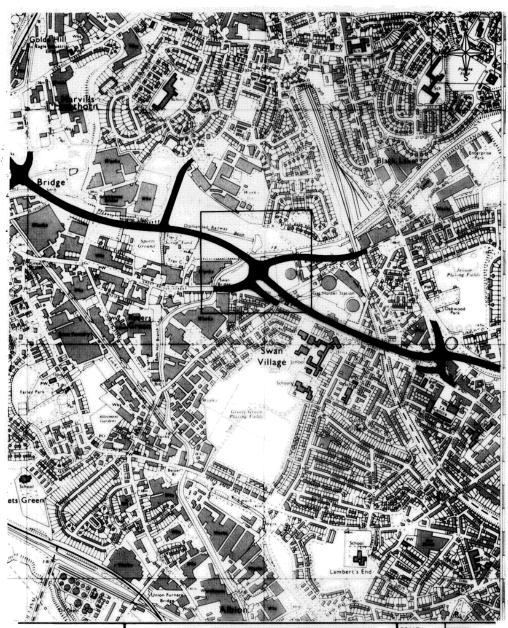
Balls Hill Branch Canal and Ridgacre Canal

Status: This is the original version (as it was originally made). This item of legislation is currently only available in its original format.

## PARTICULARS OF DIVERSION

The existing canal width varies between 16 metres and 30 metres approximately and will be reduced to a minimum width of 10 metres over a length of 70 metres approximately to facilitate the construction of the bridge.

The existing canal entrance into the turning area at the end of the canal basin will be closed and the footbridge removed. A new canal entrance will be constructed 35 metres approximately east of the existing entrance. A new footbridge will also be constructed over this new entrance to maintain the continuity of the towpath.

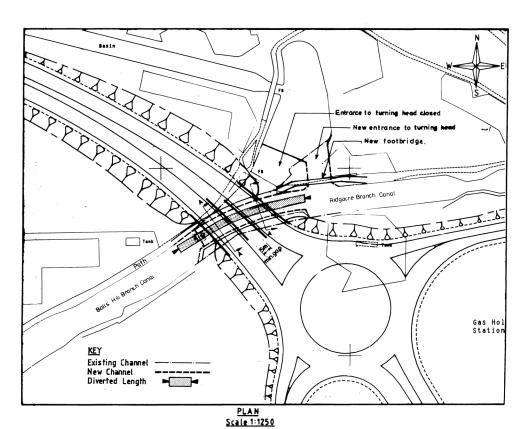


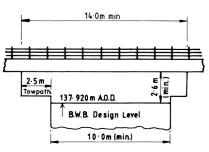


# BLACK COUNTRY SPINE ROAD

BALLS HILL BRANCH / RIDGACRE BRANCH CANAL BRIDGES LOCATION PLAN

SCALE	1:10000
DATE	FEBRUARY 1992
ISSUED BY	CHENGINEER
HEGATIYE No.	CH/200/470
DRAWING No.	CH/200/470/475
DRAWN BY	SJR





SECTION A-A Scale 1:200



# BLACK COUNTRY SPINE ROAD

BALLS HILL BRANCH AND ACRE BRANCH CANAL BRIDGES

PLAN AND SECTIONS

John T. Baker, B.Sc., C.Eng., M.I.C.E., M.I.H.T. Director of Technical and Development Service:

SCALE	AS SHOWN
DATE	PERMARY JOSE
ISSUED BY	CHANGE
NEGATIVE No.	EH/200/504
DRAWING No.	DH/200/504/509
DRAWN BY	SJR

Document Generated: 2023-08-14

**Status:** This is the original version (as it was originally made). This item of legislation is currently only available in its original format.

The Common Seal of the Borough Council of Sandwell was hereunto affixed this 27 day of March 1992 in the presence of:—

L.S.

S. J.Cork
Senior Assistant Borough Secretary