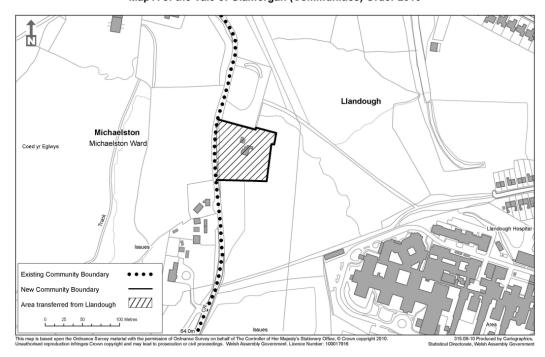
EXPLANATORY NOTE

(This note is not part of the Order)

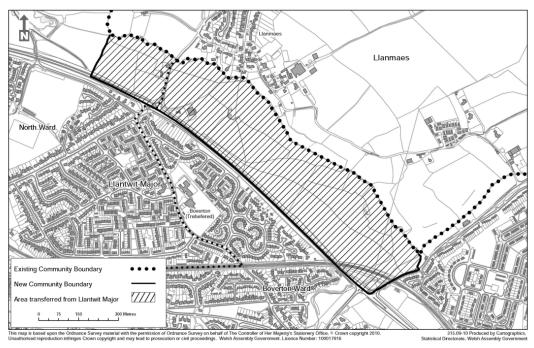
This Order, made in accordance with section 58(2) of the Local Government Act 1972, gives effect to proposals by the Local Government Boundary Commission for Wales ("the Commission") which reported in September 2009 on its review of the community boundaries in the County Borough of the Vale of Glamorgan. The Commission's report recommended a change to the boundaries between the communities of Llandough and Michaelston, Llanmaes and Llantwit Major, Penarth and Sully and Pendoylan and Welsh St.Donats and to the number of community councillors returned for wards in the community of Llantwit Major. This Order gives effect to the Commission's recommendations without modification.

Prints of the maps showing the boundaries are deposited and may be inspected during normal office hours at the offices of the Vale of Glamorgan County Borough Council, Civic Offices, Holton Road, Barry CF63 4RU and at the offices of the Welsh Assembly Government at Cathays Park, Cardiff (Local Government Policy Division) CF10 3NQ.

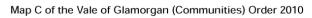
The Local Government Area Changes Regulations 1976 (S.I.1976/246) referred to in articles 1 and 2 of this Order contain incidental, consequential, transitional and supplementary provision about the effect and implementation of orders such as this.

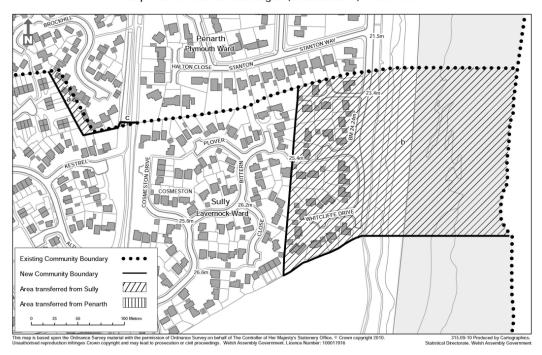


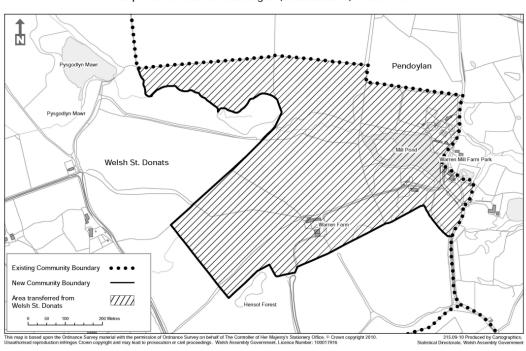
Map A of the Vale of Glamorgan (Communities) Order 2010



Map B of the Vale of Glamorgan (Communities) Order 2010







Map D of the Vale of Glamorgan (Communities) Order 2010