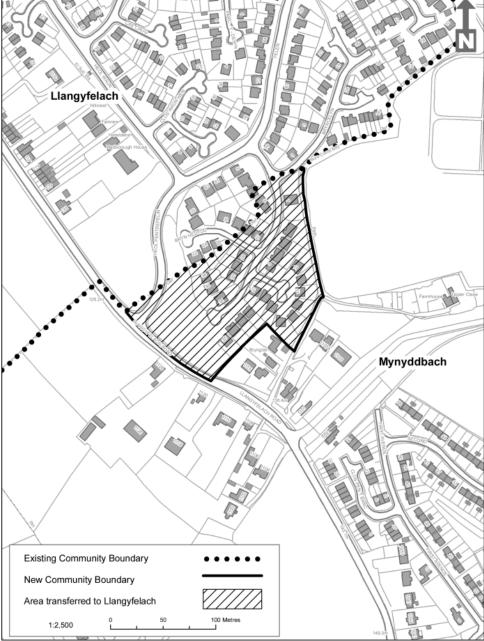
Pontilis and Tircoel

Liangyfelach

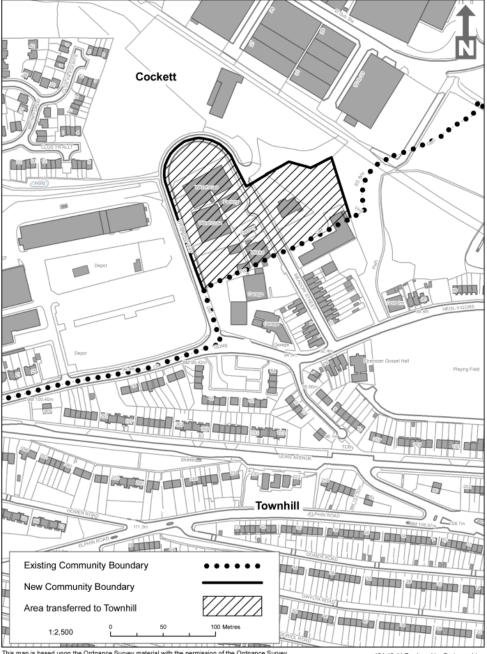
The major is based upon the Ordinance Survey material with the permanence of the Ordinance Survey on behalf of The Controller of the Majorary Bashowy Office, of Crown copyright 2011.

121:10:11 Produced by Cartegraphics.

Map A of the Swansea (Communities) Order 2011



Map B of the Swansea (Communities) Order 2011



Map C of the Swansea (Communities) Order 2011

Existing Community Boundary
New Community Boundary
Area transferred to Cockett
1:4,000

Llwchwr

Llwchwr

Cockett

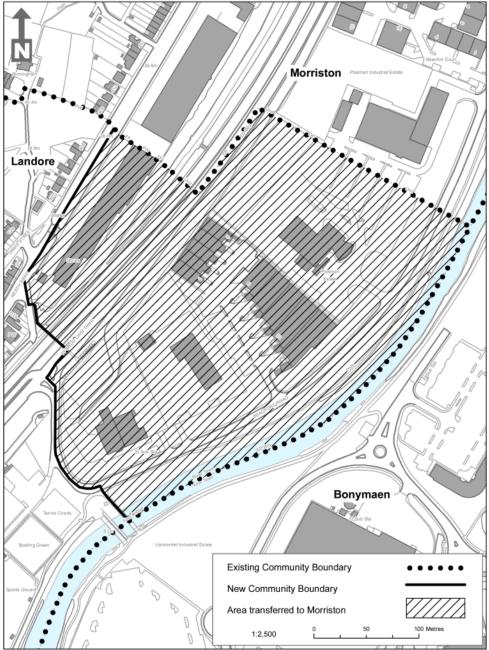
Map D of the Swansea (Communities) Order 2011

Penderry Cockett **Existing Community Boundary** New Community Boundary Area transferred to Cockett 1:2,500

Map E of the Swansea (Communities) Order 2011

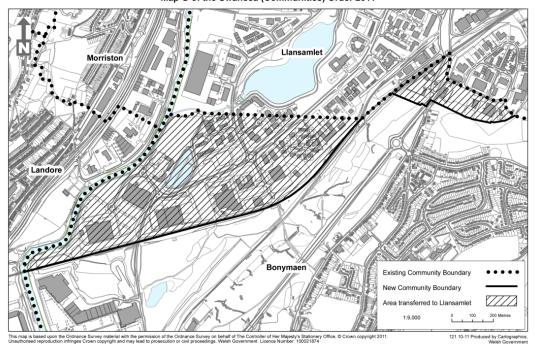
This map is based upon the Ordnance Survey material with the permission of the Ordnance Survey on behalf of The Controller of Her Majesty's Stationery Office, © Crown copyright 2011. Unauthorised reproduction infringes Crown copyright and may lead to prosecution or civil proceedings. Welsh Government. Licence Number: 100021874

121.10-11 Produced by Cartographics,

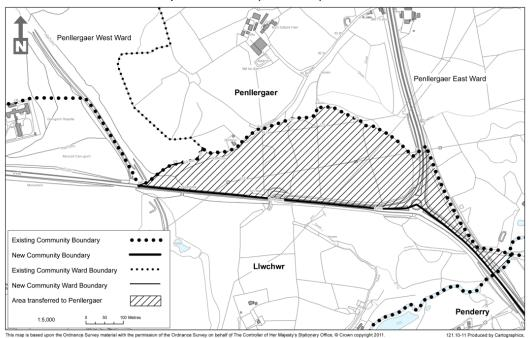


Map F of the Swansea (Communities) Order 2011

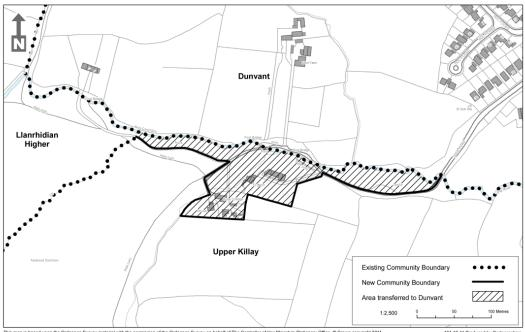
Map G of the Swansea (Communities) Order 2011



Map H of the Swansea (Communities) Order 2011

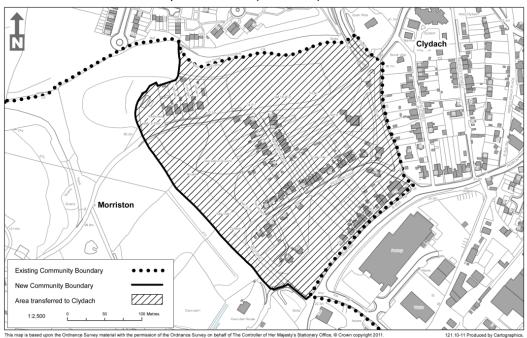


Map I of the Swansea (Communities) Order 2011

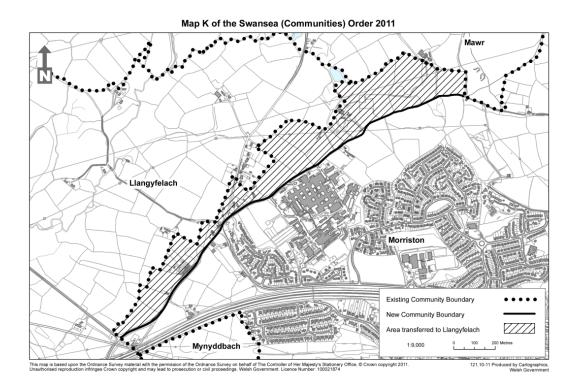


 11 Produced by Cartographics, Welsh Government

Map J of the Swansea (Communities) Order 2011



8



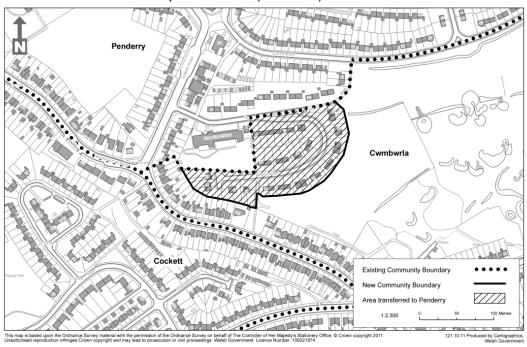
Townhill

Castle

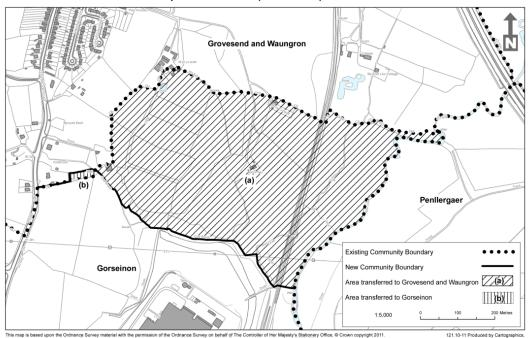
Existing Community Boundary

New Community Boundary

Map M of the Swansea (Communities) Order 2011



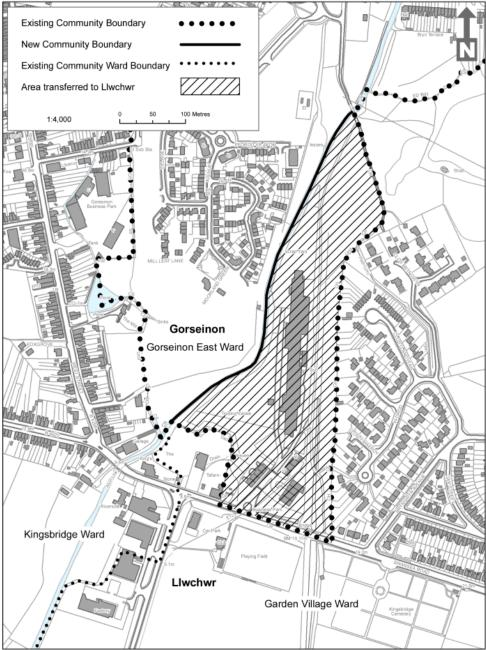
Map N of the Swansea (Communities) Order 2011



Gorseinon Llwchwr **Existing Community Boundary New Community Boundary** Area transferred to Gorseinon Area transferred to Llwchwr 1:2,500

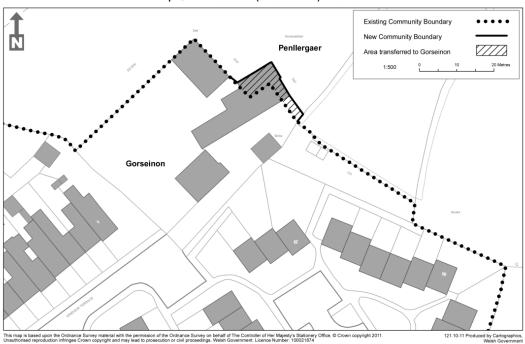
Map O of the Swansea (Communities) Order 2011

This map is based upon the Ordnance Survey material with the permission of the Ordnance Survey on behalf of The Controller of Her Majesty's Stationery Office, © Crown copyright 2011. Unauthorised reproduction infringes Crown copyright and may lead to prosecution or civil proceedings. Welsh Government. Licence Number: 100021874

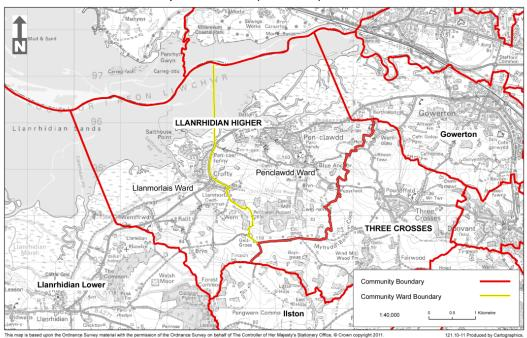


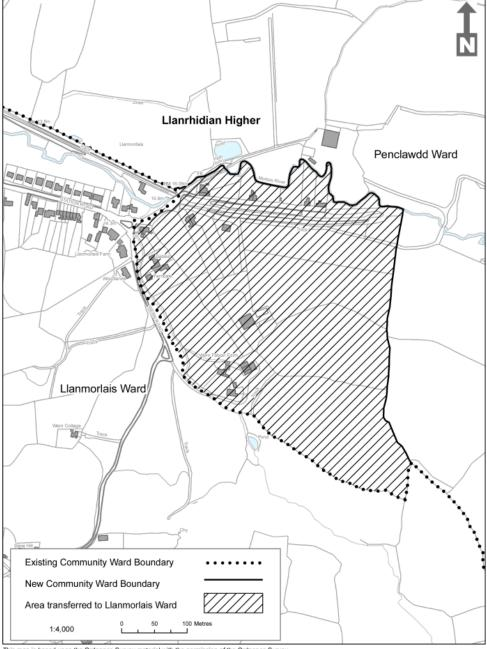
Map P of the Swansea (Communities) Order 2011

Map Q of the Swansea (Communities) Order 2011



Map R of the Swansea (Communities) Order 2011



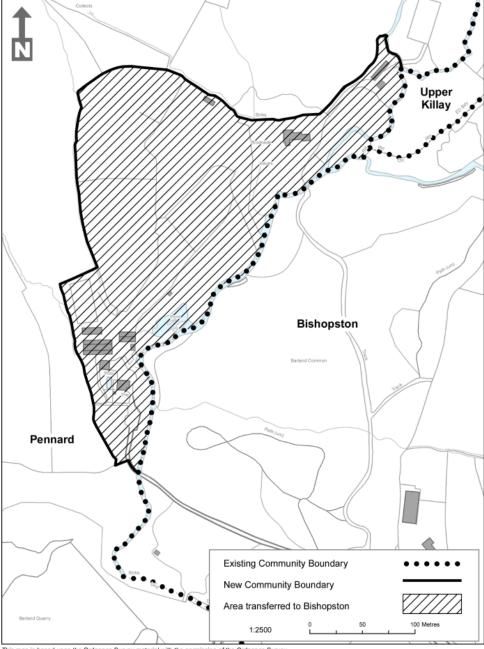


Map S of the Swansea (Communities) Order 2011

Cwmbwrla Landore Castle **Existing Community Boundary** New Community Boundary Area transferred to Landore 1:2500

Map T of the Swansea (Communities) Order 2011

This map is based upon the Ordnance Survey material with the permission of the Ordnance Survey on behalf of The Controller of Her Majesty's Stationery Office, @ Crown copyright 2011. Unauthorised reproduction infringes Crown copyright and may lead to prosecution or civil proceedings. Welsh Government. Licence Number: 100021874



Map U of the Swansea (Communities) Order 2011

Pennard Existing Community Boundary New Community Boundary

Map V of the Swansea (Communities) Order 2011